

SOUTHEASTERN WISCONSIN REGIONAL PLANNING COMMISSION

KENOSHA COUNTY

Adelene Greene,
Secretary
Robert W. Pitts
Mike Dawson
David L. Eberle
Peggy L. Shumway
Michael J. Skalitzky

MILWAUKEE COUNTY WALWORTH COUNTY

Marina DimitrijevicCharles L. ColmanBrian R. DranzikVice ChairmanWilliam R. Drew,Nancy Russell,TreasurerLinda J. Seemeyer

OZAUKEE COUNTY WASHINGTON COUNTY

Thomas H. Buestrin
David W. Opitz
Daviel W. Stoffel
Gus W. Wirth, Jr.
David L. Stroik,
Chairman

WAUKESHA COUNTY

Michael A. Crowley Jose M. Delgado James T. Dwyer

SOUTHEASTERN WISCONSIN REGIONAL PLANNING COMMISSION STAFF

Kenneth R. Yunker, PE	ector
Michael G. Hahn, PE, PH Deputy Dire	ector
Elizabeth A. Larsen, SPHR Assistant Director-Administra	ation
Stephen P. Adams Public Involvement and Outreach Mana	ager
Nancy M. Anderson, AICP Chief Community Assistance Plan	nner
Christopher T. Hiebert, PE Chief Transportation Engi	neer
Laura L. Kletti, PE, CFM Chief Environmental Engin	neer
John G. McDougall Geographic Information Systems Man	ager
David A. Schilling	nner
Dr. Thomas M. Slawski	ogist

SOUTHEASTERN WISCONSIN REGIONAL PLANNING COMMISSION

W239 N1812 ROCKWOOD DRIVE • PO BOX 1607 • WAUKESHA, WI 53187-1607•

TELEPHONE (262) 547-6721 FAX (262) 547-1103

Serving the Counties of:

KENOSHA MILWAUKEE OZAUKEE RACINE WALWORTH WASHINGTON WAUKESHA



SUBJECT: Certification of Amendment to the Adopted Regional Water Quality

Management Plan (Hartland Sanitary Sewer Service Area)

TO: The Legislative Bodies of Concerned Local Units of Government within the

Southeastern Wisconsin Region, namely: the County of Waukesha, the Village of Hartland, and the Delafield-Hartland Water Pollution Control Commission.

This is to certify that at the meeting of the Southeastern Wisconsin Regional Planning Commission, held on the 18th day of March 2015, the Commission did by unanimous vote of all Commissioners present, being 15 ayes and 0 nays, and by appropriate Resolution, a copy of which is made a part hereof and incorporated by reference to the same force and effect as if it had been specifically set forth herein in detail, adopt an amendment to the regional water quality management plan, which plan was originally adopted by the Commission on the 12th day of July 1979, as part of the master plan for the physical development of the Region. Said amendment to the regional water quality management plan pertains to the revised Hartland sanitary sewer service area and consists of the documents attached hereto and made a part hereof. Such action taken by the Commission is recorded on, and is a part of, said plan, and the plan as amended is hereby transmitted to the constituent local units of government for consideration, adoption, and implementation.

IN TESTIMONY WHEREOF, I have hereunto set my hand and seal and cause the Seal of the Southeastern Wisconsin Regional Planning Commission to be hereto affixed. Dated at the City of Pewaukee, Wisconsin, this 19th day of March 2015.

David L. Stroik, Chairman Southeastern Wisconsin

Regional Planning Commission

ATTEST:

Kenneth R. Yunker, Deputy Secretary

(This page intentionally left blank)

RESOLUTION NO. 2015-03

RESOLUTION OF THE SOUTHEASTERN WISCONSIN REGIONAL PLANNING COMMISSION AMENDING THE ADOPTED REGIONAL WATER QUALITY MANAGEMENT PLAN, THAT PLAN BEING A PART OF THE MASTER PLAN FOR THE PHYSICAL DEVELOPMENT OF THE REGION CONSISTING OF THE COUNTIES OF KENOSHA, MILWAUKEE, OZAUKEE, RACINE, WALWORTH, WASHINGTON, AND WAUKESHA IN THE STATE OF WISCONSIN (HARTLAND SANITARY SEWER SERVICE AREA)

WHEREAS, pursuant to Section 66.0309(10) of the *Wisconsin Statutes*, the Southeastern Wisconsin Regional Planning Commission, at a meeting held on the 12th day of July 1979, duly adopted a regional water quality management plan as documented in the three-volume SEWRPC Planning Report No. 30, *A Regional Water Quality Management Plan for Southeastern Wisconsin: 2000*; and

WHEREAS, the Commission duly adopted an amendment to the regional water quality management plan refining and detailing the Hartland sanitary sewer service area as documented in SEWRPC Community Assistance Planning Report No. 93, Sanitary Sewer Service Area for the Village of Hartland, Waukesha County, Wisconsin, April 1985, as amended; and

WHEREAS by e-mail letter dated January 15, 2015, the Village of Hartland requested that the Commission amend the Hartland sanitary sewer service area to include certain lands located outside of the currently adopted sewer service area; and

WHEREAS, the proposed amendment to the regional water quality management plan is documented in a Commission staff memorandum entitled, "Response to Request by the Village of Hartland to Amend the Hartland Sanitary Sewer Service Area," attached hereto and made a part hereof; and

WHEREAS, the requested change to the regional water quality management plan, as documented in the aforementioned staff memorandum, was the subject of a public hearing held jointly by the Village of Hartland and the Regional Planning Commission on February 23, 2015; and

WHEREAS, Section 66.0309(9) of the *Wisconsin Statutes* authorizes and empowers the Regional Planning Commission, as the work of making the whole master plan progresses, to amend, extend, or add to the master plan or carry any part or subject thereof into greater detail;

NOW, THEREFORE, BE IT HEREBY RESOLVED:

<u>FIRST</u>: That the regional water quality management plan for the Southeastern Wisconsin Region, being a part of the master plan for the physical development of the Region and comprised of SEWRPC Planning Report No. 30, Volumes One, Two, and Three, which was adopted by the Commission as a part of the master plan on the 12th day of July 1979, and which was subsequently amended to include the refined Hartland sewer service area, be and the same hereby is amended in the manner identified on Map 1 of the aforementioned SEWRPC staff memorandum.

<u>SECOND</u>: That the Executive Director is authorized to submit findings to the Wisconsin Department of Natural Resources and the Wisconsin Department of Safety and Professional Services that public and private sanitary sewer extensions necessary to serve the anticipated development on the lands concerned are in conformance with, and would serve to implement, the adopted regional water quality management plan as herein amended.

RESOLUTION NO. 2015-03

<u>THIRD</u>: That a true, correct, and exact copy of this resolution, together with the aforementioned SEWRPC staff memorandum, shall be forthwith distributed to each of the local legislative bodies of the local governmental units within the Region entitled thereto and to such other bodies, agencies, or individuals as the law may require or as the Commission, its Executive Committee, or its Executive Director, at their discretion, shall determine and direct.

The foregoing resolution, upon motion duly made and seconded, was regularly adopted at the meeting of the Southeastern Wisconsin Regional Planning Commission held on the 18th day of March 2015, the vote being: Ayes 15; Nays 0.

David L. Stroik, Chairman

ATTEST:

Kenneth R. Yunker, Deputy Secretary

SEWRPC STAFF MEMORANDUM

RESPONSE TO REQUEST BY THE VILLAGE OF HARTLAND TO AMEND THE HARTLAND SANITARY SEWER SERVICE AREA

INTRODUCTION

By e-mail letter received January 15, 2015, the Village of Hartland requested that the Southeastern Wisconsin Regional Planning Commission (SEWRPC) amend the Hartland sanitary sewer service area, tributary to the Delafield-Hartland Water Pollution Control Commission (Dela-Hart) sewage treatment facility, as that area is currently documented in SEWRPC Community Assistance Planning Report No. 93, *Sanitary Sewer Service Area for the Village of Hartland, Waukesha County, Wisconsin*, dated April 1985, as amended. The basic purpose of the amendment would be to include within the planned sewer service area certain lands located immediately adjacent to, but outside, the currently adopted sewer service area.

AREA DESCRIPTION

As shown on Map 1, the area proposed to be added to the Hartland sanitary sewer service area encompasses approximately 47 acres and is located on the west side of North Avenue (CTH E) within the southeast quarter of U.S. Public Land Survey Section 27, Township 8 North, Range 18 East, Waukesha County, Wisconsin. The subject area includes the southerly portion of tax key parcel MRTT0396999005—an approximately six acre portion of which is already within the Hartland planned sewer service area.

The subject area is proposed to be developed as single-family residential use as identified in the Village of Hartland comprehensive plan. It is estimated that upon full development, the subject site would accommodate about 48 housing units with an estimated population of 120 persons.

The subject area contains about 1.5 acres of wetlands as shown on the 2010 Wisconsin Wetlands Inventory. There are no environmental corridors or isolated natural resource areas in the subject area.

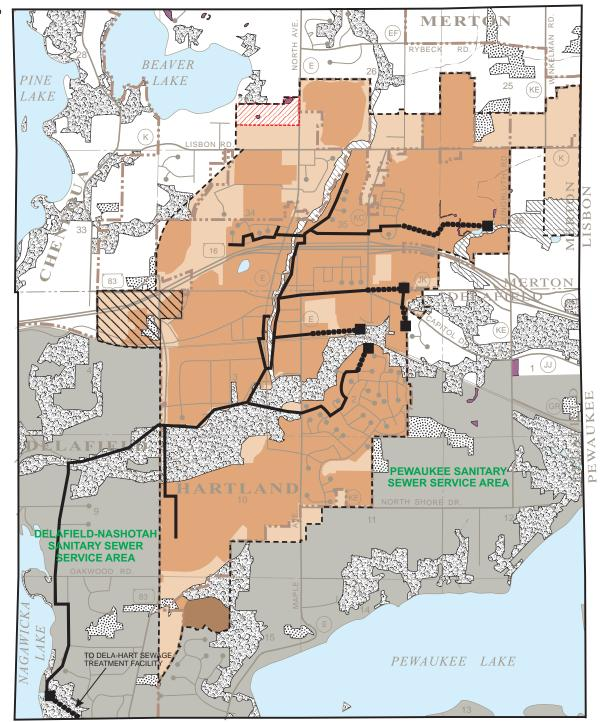
A more detailed delineation of the amended sewer service area is shown on the aerial photograph reproduced as Map 2.

RELATIONSHIP OF THE PROPOSED CHANGE TO THE EXISTING SANITARY SEWER SERVICE AREA

The proposed addition of 47 acres to the Hartland sanitary sewer service area represents an increase in the Hartland planned sewer service area of just over 1 percent. The proposed addition would increase the resident population of the Hartland sewer service area by just over 1 percent.


WATER QUALITY IMPACTS

Under the adopted regional water quality management plan and the Hartland sanitary sewer service area plan, it is envisioned that all new urban development within the planned sewer service area would receive sanitary sewer service. Assuming that all applicable Federal, State, and local permits are obtained and that proper site development and construction practices are employed, there should be no significant adverse water quality impacts attributable to the development of the planned sanitary sewer service area.



Map 1

RECOMMENDED AMENDMENT TO THE HARTLAND SANITARY SEWER SERVICE AREA



Source: SEWRPC.

WASTEWATER TREATMENT PLANT CAPACITY

Wastewater from the proposed single-family residential development on the subject property will be conveyed through the Dela-Hart sewerage system and treated at the Dela-Hart sewage treatment facility. The Dela-Hart sewage treatment facility was upgraded in 2005 and has a design capacity of 3.2 million gallons per day (mgd) on an average annual flow basis. The wastewater flow rate for the past five years has been about 1.9 mgd on an average annual basis. The proposed addition to the Hartland planned sewer service area would add a planned residential development area of about 47 acres with a population of about 120 persons. The anticipated sewage flow to be generated in the area proposed to be added to the sewer service area is expected to be approximately 0.015 mgd on an average annual basis. Thus, the treatment plant has adequate capacity to treat sewage flows from the subject area.

PUBLIC REACTION TO THE PLAN AMENDMENT

A public hearing was held on February 23, 2015, at the Village of Hartland Municipal Building to receive public comment on, and reaction to, the proposed sewer service area amendment. The hearing was sponsored by the Village of Hartland and the Regional Planning Commission. A summary of the amendment was presented prior to receiving public comment. No objections to the proposed amendment were expressed at the hearing.

LOCAL ACTION ON THE PLAN AMENDMENT

The Hartland Village Board approved the sewer service area amendment following the public hearing on February 23, 2015.

CONCLUDING RECOMMENDATION

The Regional Planning Commission's evaluation of proposed sanitary sewer service area amendments includes a consideration of whether the amendment is consistent with the regional land use plan, the regional water quality management plan, and the provisions of the *Wisconsin Administrative Code* governing water quality management plans, and whether established procedures for amending sewer service areas have been followed.

Consistency with the Regional Land Use Plan

The regional land use plan recommends that, in addition to the infilling and redevelopment of existing urban centers, new urban development within the Region be accommodated through the orderly expansion of existing urban centers in locations which can be readily served by basic urban facilities, including sanitary sewer service, with the overall amount of new urban development consistent with projected growth in population and the economic base. The regional land use plan further recommends the preservation of primary environmental corridors and that consideration be given to the preservation of secondary environmental corridors and isolated natural resource areas. The proposed sewer service area amendment is consistent with these recommendations of the regional land use plan.

• Consistency with the Regional Water Quality Management Plan

The regional water quality management plan recommends that new urban development within the Region be provided with centralized sanitary sewer service. The plan designates a wastewater treatment plant to serve each of the urban centers within the Region that are identified in the regional land use plan. In the case at hand, the regional plan recommends that wastewater from the Hartland urban service area be conveyed to and treated at the Delafield-Hartland Water Pollution Control Commission wastewater treatment plant. The proposed sewer service area amendment is consistent with these recommendations of the regional water quality management plan.

• Consistency with Chapter NR 121 of the Wisconsin Administrative Code

Chapter NR 121 of the *Wisconsin Administrative Code* governs the preparation of areawide water quality management plans, including the component sewer service area plans. The code requires that sewer service areas be determined in a way that promotes cost-effective and environmentally sound wastewater collection and treatment and that is consistent with 20-year population projections. Under the code, sewer service area plans must identify lands that are to be excluded from sewer service because of physical or environmental constraints or potential adverse water quality impacts. The proposed sewer service area amendment is consistent with these provisions of the *Wisconsin Administrative Code*.

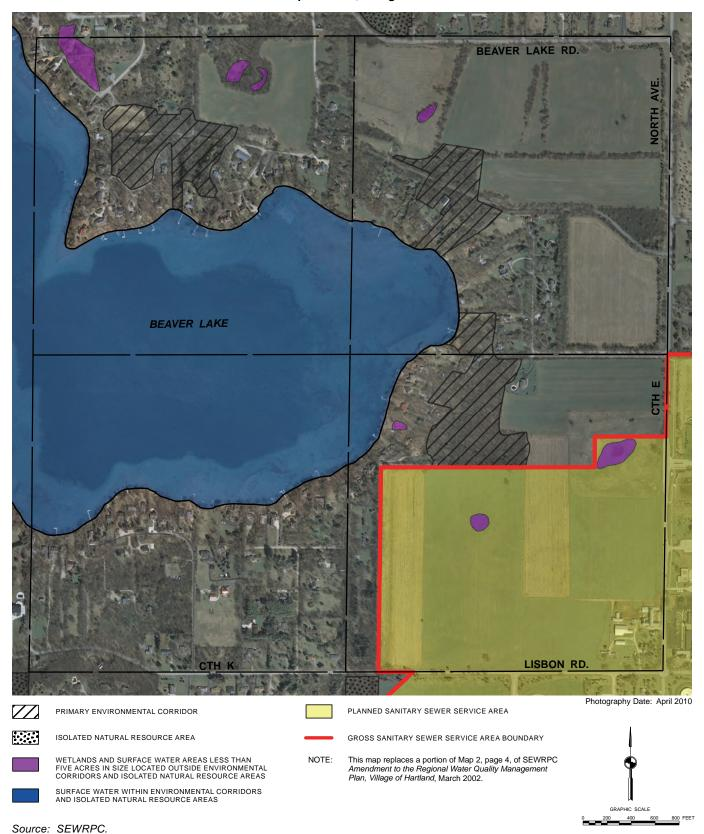
• Consistency with Procedural Requirements

As carried out by the Regional Planning Commission, the sewer service area amendment process must begin with a request to the Commission from the appropriate local unit of government or government agency to process the amendment. A public hearing must be held on the proposed amendment; the hearing is jointly sponsored by the Regional Planning Commission and the requesting agency or unit of government. Subsequent to the public hearing, the requesting agency or unit of government must act to approve the amendment as presented at the hearing, approve a modified amendment, or deny the amendment. Only after approval by the requesting agency or unit of government will the proposed amendment be considered for adoption by the Regional Planning Commission as an amendment to the areawide water quality management plan. All of the Commission's procedural requirements have been met for this amendment.


Given all of the foregoing, it is recommended that the Southeastern Wisconsin Regional Planning Commission formally amend the Village of Hartland sanitary sewer service area as documented in SEWRPC Community Assistance Planning Report No. 93, as amended, in the manner shown on Map 1. It is also recommended that the Wisconsin Department of Natural Resources approve this sewer service area plan amendment and transmit the plan amendment to the U.S. Environmental Protection Agency for certification.

ENVIRONMENTALLY SIGNIFICANT LANDS AND PLANNED SANITARY SEWER SERVICE AREA FOR THE VILLAGE OF HARTLAND AND ENVIRONS

U.S. Public Land Survey Section 27 Township 8 North, Range 18 East



(This page intentionally left blank)



(This page intentionally left blank)

Appendix A

REGIONAL HOUSING PLAN: JOB/HOUSING BALANCE ANALYSIS

On March 13, 2013, the Regional Planning Commission adopted a regional housing plan for the seven-county Southeastern Wisconsin Region. That plan is documented in SEWRPC Planning Report No. 54, *A Regional Housing Plan for Southeastern Wisconsin*, dated March 2013. The plan addresses a range of housing issues and concerns, including the balance between jobs and housing throughout the Region. The plan includes a generalized analysis of the "job/housing balance" for subareas of the Region. The regional housing plan recommends that the findings of the job-housing analysis be provided to communities seeking to amend their sanitary sewer service areas, with the intent to inform communities of any job/housing imbalance, and to encourage them to consider addressing the imbalance when they review and update their community comprehensive plan and zoning ordinance. Accordingly, the findings of that analysis are summarized in this appendix.

The job/housing analysis conducted under the regional housing study examined the relationship between jobs and housing that would exist in areas planned by local governments to be served by a public sanitary sewer system, assuming implementation of adopted long-range comprehensive plans for those areas. For each sewered community, the analysis compared the projected relative shares of lower-cost, moderate-cost, and higher-cost housing¹ with the projected relative shares of lower-wage, moderate-wage, and higher-wage jobs,² respectively. Job/housing imbalances identified under this analysis are indicated on Map A-1. A "lower-cost" job/housing imbalance indicates a community projected to have a higher percentage of lower-wage jobs than lower-cost housing. A "moderate-cost" job/housing imbalance indicates a community projected to have a higher percentage of moderate-wage jobs than moderate-cost housing.

Map A-1 shows the Village of Hartland is projected to have lower-cost and moderate-cost job/housing imbalances. The regional housing plan would encourage the Village to consider conducting a more detailed job/housing analysis specific to their community, with the community-level analysis considering community-specific wage data and housing price data. The community-specific analysis could also consider the effect of multiple workers in a household, which was not incorporated in the regional-level analysis.

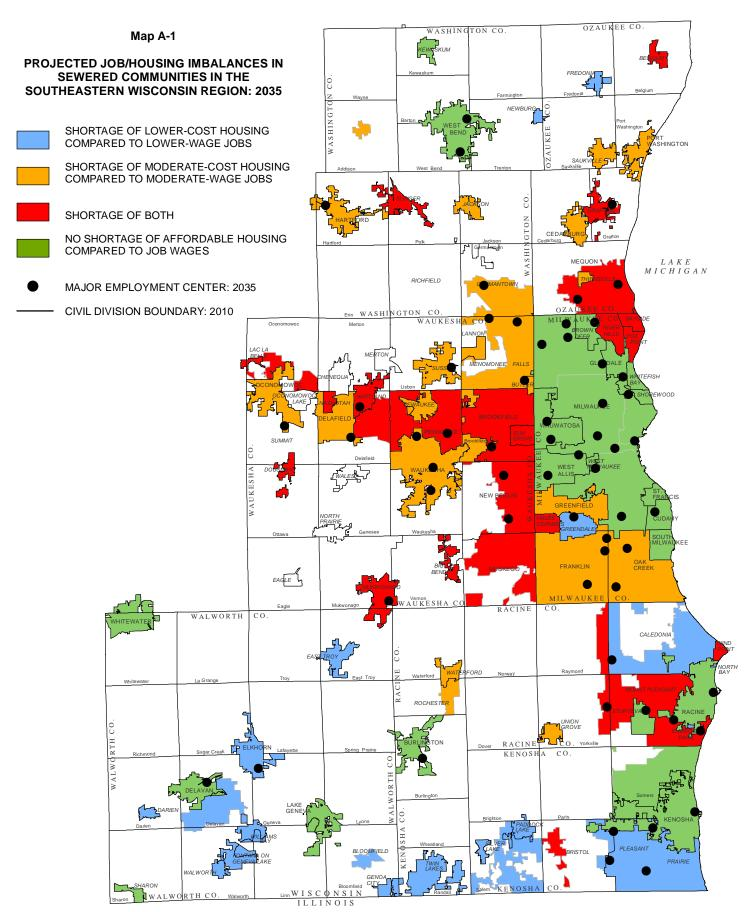
The regional housing plan further recommends that communities which are demonstrated to have a job/housing imbalance following a community-specific analysis consider making changes to their comprehensive plan and zoning ordinance, as appropriate, in order to enable the provision of housing suitable for the people holding jobs in their community. Actions to address a moderate-cost job/housing imbalance could include modifying the comprehensive plan to permit some single-family residences on smaller lots (1/4 acre or less) and of modest square footage (1,200 square feet or less). Actions to address

¹ For purposes of the analysis, lower-cost housing generally includes multi-family dwellings and single- and two-family dwellings at densities of 6,000 square feet or less per dwelling unit; moderate-cost housing includes single-and two-family dwellings at densities of one dwelling per 6,000 to 20,000 square feet for homes constructed prior to 2000 and at densities of one dwelling per 6,000 to 10,000 square feet for housing constructed after 2000; and higher-cost housing includes the balance of the housing stock.

² For purposes of the analysis, lower-wage jobs include those with an average annual wage that is 80 percent or less than the average annual wage for all jobs in the county; moderate-wage jobs include those with an average annual wage between 80 percent and 135 percent of average annual wage for all jobs in the county; and higherwage jobs include those with an average annual wage that is 135 percent or more of the annual average wage for all jobs in the county.

a lower-cost job/housing imbalance could include modifying the comprehensive plan to permit some modest multi-family housing (density of about 10 housing units per acre and 800 to 850 square feet per two bedroom apartment).

Additional information about the housing plan and the job/housing balance analysis is available on the SEWRPC website (www.sewrpc.org/sewrpc/housing.htm) or by contacting the SEWRPC staff.



Source: Local Government Comprehensive Plans and SEWRPC.