

## SOUTHEASTERN WISCONSIN REGIONAL PLANNING COMMISSION

#### **KENOSHA COUNTY**

Anita M. Faraone Adelene Greene, Secretary Robert W. Pitts

#### **RACINE COUNTY**

Gilbert Bakke Susan S. Greenfield Mary A. Kacmarcik

#### MILWAUKEE COUNTY

William R. Drew John Rogers John F. Weishan, Jr.

#### WALWORTH COUNTY

Richard A. Hansen, Vice-Chairman Gregory L. Holden Nancy Russell, Treasurer

#### **OZAUKEE COUNTY**

Thomas H. Buestrin William E. Johnson Gus W. Wirth, Jr.

#### **WASHINGTON COUNTY**

Daniel S. Schmidt Daniel W. Stoffel David L. Stroik, Chairman

#### **WAUKESHA COUNTY**

James T. Dwyer Paul G. Vrakas

## SOUTHEASTERN WISCONSIN REGIONAL PLANNING COMMISSION STAFF

| Kenneth R. Yunker, PE Executive Director                    |
|---|
| Stephen P. Adams Public Involvement and<br>Outreach Manager |
| Nancy M. Anderson, AICP                                     |
| Michael G. Hahn, PE, PH Chief Environmental Engineer        |
| Christopher T. Hiebert, PE Chief Transportation Engineer    |
| Elizabeth A. Larsen   |
| John G. McDougall   |
| John R. Meland Chief Economic Development Planner           |
| Dr. Donald M. Reed  |
| Donald P. Simon, RLS Chief Planning Illustrator             |
| William J. Stauber Chief Land Use Planner                   |

## WALWORTH COUNTY JURISDICTIONAL HIGHWAY PLANNING COMMITTEE

| Shane B. Crawford   |
|---|
| Kenneth R. Yunker Executive Director, Secretary Southeastern Wisconsin Regional Planning Commission                           |
| Joseph Abell  |
| Thomas Brandemuehl Superintendent, Department of Public Works, Village of Mukwonago   |
| Kevin M. Brunner  |
| Dorothy C. Burwell  |
| David P. Duwe   |
| Diana Dykstra President, Village of Sharon  |
| Evelyn Etten President, Village of Darien   |
| Ron Fero Chairman, Town of Whitewater   |
| Barry S. Goad President, Village of Genoa City  |
| Patrick Hoffmann Highway Supervisor, Town of LaGrange   |
| Dewayne J. Johnson Director, Southeast Region,  |
| Wisconsin Department of Transportation  |
| Dennis Jordan Administrator, City of Lake Geneva  |
| John Kendall  |
| Daniel L. Lauderdale Chairman, Town of Geneva   |
| William R. Loesch President, Village of East Troy   |
| Cecil R. Logterman Chairman, Town of Darien   |
| William R. Mangold Chairman, Town of Lyons  |
| Dwight E. McComb Planning and Program Development Engineer, Federal Highway Administration, U.S. Department of Transportation |
| Jerry Mehring Superintendent, Department of Public Works,<br>Village of Williams Bay  |
| Kenneth Monroe Chairman, Town of Bloomfield   |
| Wayne Redenius Chairman, Town of Richmond   |
| Nancy Russell   |
| Bruno E. Schiffleger Citizen, Town of Lafayette   |
| Jim C. Simons Chairman, Town of Spring Prairie  |
| John Stoesser Chairman, Town of East Troy   |
| Samuel E. Tapson Administrator, City of Elkhorn   |
| Edward Vander Veen Chairman, Town of Sharon   |
| Todd V. Watters President, Village of Walworth  |
| Mark E. Wendorf Director, Department of Public Works, City of Delavan   |
| James Wolfgram Superintendent, Highway Department, Town of Linn   |
| Craig Workman Director, Department of Public Works, Village of Fontana-on-Geneva Lake   |

#### RECORD OF PUBLIC COMMENTS

## A JURISDICTIONAL HIGHWAY SYSTEM PLAN FOR WALWORTH COUNTY: 2035

#### Prepared by the

Southeastern Wisconsin Regional Planning Commission W239 N1812 Rockwood Drive P.O. Box 1607 Waukesha, Wisconsin 53187-1607 www. sewrpc.org

### TABLE OF CONTENTS

|          |       |  | <u>PAGE</u> |
|----------|-------|--|-------------|
| INTRODU  | CTION |  | . 1         |
| APPENDIC | CES   |  |             |
| Appendix | A     | RECORD OF PUBLIC INFORMATIONAL MEETING AND HEARING ON THE PRELIMINARY RECOMMENDED YEAR 2035 WALWORTH COUNTY JURISDICTIONAL HIGHWAY SYSTEM PLAN, ELKHORN AREA HIGH SCHOOL, CITY OF ELKHORN, MARCH 25, 2010  |             |
|          | A-1   | ATTENDANCE RECORD AND TRANSCRIPT OF THE PUBLIC INFORMATIONAL MEETING AND HEARING   | A-1         |
|          | A-2   | ORAL COMMENTS RECEIVED VIA COURT REPORTERS AT THE PUBLIC INFORMATIONAL MEETING AND HEARING   | A-8         |
|          | A-3   | PETITION AND OTHER MATERIALS RECEIVED DURING THE PUBLIC INFORMATIONAL MEETING AND HEARING ON THE PRELIMINARY RECOMMENDED YEAR 2035 WALWORTH COUNTY JURISDICTIONAL HIGHWAY SYSTEM PLAN FROM GROUP OF CITIZENS OPPOSED TO THE ALTERNATIVE TO WIDEN THE EXISTING ROUTE OF USH 12 BETWEEN THE CITIES OF ELKHORN AND WHITEWATER | A-13        |
|          | A-4   | PRESENTATION BY COMMISSION STAFF AT THE PUBLIC INFORMATIONAL MEETING AND HEARING   | A-40        |
|          | A-5   | DISPLAY BOARDS AVAILABLE FOR VIEWING AT THE PUBLIC INFORMATIONAL AND MEETING AND HEARING   | A-50        |
| Appendix | В     | WRITTEN COMMENTS RECEIVED BY THE COMMISSION STAFF<br>REGARDING THE PRELIMINARY RECOMMENDED YEAR 2035<br>WALWORTH COUNTY JURISDICTIONAL HIGHWAY SYSTEM PLAN   |             |
|          | B-1   | WRITTEN COMMENTS RECEIVED FROM ELECTED OFFICIALS   | B-1         |
|          | B-2   | WRITTEN COMMENTS RECEIVED FROM PRIVATE CITIZENS AND ORGANIZATIONS DURING THE PRELIMINARY RECOMMENDED YEAR 2035 JURISDICTIONAL HIGHWAY SYSTEM PLAN FORMAL COMMENT PERIOD: MARCH 18, 2010, THROUGH APRIL 17, 2010  |             |
|          |       | B-2A WRITTEN COMMENTS RECEIVED VIA LETTER AND FORM DISTRIBUTED AT PUBLIC INFORMATIONAL MEETING AND HEARING   | B-6         |

|          |     |  | PAGE |
|----------|-----|--|------|
|          |     | B-2B WRITTEN COMMENTS RECEIVED VIA ELECTRONIC MAIL AND THROUGH THE STUDY WEBSITE   | B-26 |
|          | В-3 | WRITTEN COMMENTS RECEIVED FROM APRIL 18, 2010, THROUGH MAY 11, 2010 FROM PRIVATE CITIZENS AND ORGANIZATIONS FOLLOWING THE PRELIMINARY RECOMMENDED YEAR 2035 JURISDICTIONAL HIGHWAY SYSTEM PLAN FORMAL COMMENT PERIOD | B-35 |
| Appendix | С   | NEWS ARTICLES CONCERNING THE PRELIMINARY RECOMMENDED YEAR 2035 WALWORTH COUNTY JURISDICTIONAL HIGHWAY SYSTEM PLAN  | C-1  |
| Appendix | D   | COMMISSION ANNOUNCEMENTS REGARDING THE PRELIMINARY RECOMMENDED YEAR 2035 WALWORTH COUNTY JURISDICTIONAL HIGHWAY SYSTEM PLAN AND PUBLIC INFORMATIONAL MEETING AND HEARING HELD MARCH 25, 2010                         |      |
|          | D-1 | PRELIMINARY RECOMMENDED WALWORTH COUNTY JURISDICTIONAL HIGHWAY SYSTEM PLAN NEWSLETTER, APRIL 2010  | D-1  |
|          | D-2 | PAID NEWSPAPER ADVERTISEMENTS  | D-9  |
| Appendix | Е   | WALWORTH COUNTY JURISDICTIONAL HIGHWAY PLANNING COMMITTEE MINUTES  |      |
|          | E-1 | MINUTES OF THE FIRST MEETING OF THE WALWORTH COUNTY JURISDICTIONAL HIGHWAY PLANNING COMMITTEE: APRIL 9, 2009   | E-1  |
|          | E-2 | MINUTES OF THE SECOND MEETING OF THE WALWORTH COUNTY JURISDICTIONAL HIGHWAY PLANNING COMMITTEE: JULY 16, 2009  | E-13 |
|          | E-2 | MINUTES OF THE THIRD MEETING OF THE WALWORTH COUNTY JURISDICTIONAL HIGHWAY PLANNING COMMITTEE: AUGUST 13, 2009   | E-28 |

#### RECORD OF PUBLIC COMMENTS

## A JURISDICTIONAL HIGHWAY SYSTEM PLAN FOR WALWORTH COUNTY: 2035

#### INTRODUCTION

This report presents the public comment received on the preliminary recommended year 2035 Walworth County jurisdictional highway system plan during a formal public comment period of March 18, 2010, through April 17, 2010, and during the April 9, 2009, and August 13, 2009, meetings of the Walworth County Jurisdictional Highway Planning Committee.

The report presents in a series of appendices:

- Oral comments received at the public informational meeting and hearing (Appendix A).
- Written comments received from March 18, 2010, through May 10, 2010 (Appendix B).
- Newspaper articles concerning the year 2035 Walworth County jurisdictional highway system plan (Appendix C).
- Materials announcing the public information meeting and hearing and summary materials distributed at those meetings (Appendix D).
- Minutes from past meetings of the Walworth County Jurisdictional Highway Planning Committee (Appendix E).

The following section provides a summary of the comments received, and Commission staff responses to those comments.

#### SUMMARY OF COMMENTS AND RESPONSES

During the period of March 18, 2010, through May 10, 2010, a total of 141 persons provided comments regarding the preliminary recommended year 2035 Walworth County jurisdictional highway system plan. Oral comments were provided during a public information meeting/hearing held on March 25, 2010. Written comments were provided on forms available at a public information meeting/hearing or via letter, electronic mail, fax, or through the Commission website (<a href="www.sewrpc.org">www.sewrpc.org</a>). In addition, oral comment was provided at the April 9, 2009, and August 13, 2009, meetings of the Walworth County Jurisdictional Highway Planning Committee. At the April 9, 2009, meeting, a total of three persons inquired about or provided comment on the long planned extension of the USH 12 freeway between the Cities of Elkhorn and Whitewater. At the August 13, 2009, meeting, a total of thirty-two persons asked questions or provided comment. All but one person inquired about or provided comment on the two alternative improvements to the USH 12 corridor between the Cities of Elkhorn and Whitewater—the long planned extension of the USH 12 freeway and the widening of the existing route of USH 12 from two to four traffic lanes.

#### Comments in Support of Specific Recommendations of the Preliminary Recommended Year 2035 Walworth County Jurisdictional Highway System Plan

The following are specific subjects addressed in the comments:

• A total of 123 persons expressed support for the plan continuing to recommend the long-planned extension of the USH 12 freeway between the Cities of Elkhorn and Whitewater and/or support for the plan not recommending the widening of the existing route of USH 12 from two to four traffic lanes. Three of the total 123 persons suggested that the planned extension of the USH 12 freeway be initially constructed between its termini at STH 67 and CTH A. Three persons suggested that the planned extension of USH 12 be initially constructed as a two lane facility between the Cities of Elkhorn and Whitewater. Five persons suggested that Wisconsin Department of Transportation initiate work on the planned freeway as soon as possible. One person suggested that the Wisconsin Department of Transportation purchase the right-of-way along the officially mapped route of the planned extension of the USH 12 freeway. Two persons suggested that the planned route be adjusted to minimize the impacts to residences, businesses, and environmentally sensitive areas.

In addition, the Commission received during and following the August 13, 2009, meeting of the Walworth County Jurisdictional Highway Planning Committee a copy of a signed petition with 944 signatures stating opposition to the alternative to widen the existing route of USH 12 between the Cities of Elkhorn and Whitewater. The Commission staff received the same signed petition with 32 additional signatures during the public informational meeting/hearing held on March 25, 2010, for the preliminary recommended year 2035 Walworth County jurisdictional highway system plan. The Commission also received a copy of a signed petition with 25 signatures stating support for the plan continuing to recommend the long-planned extension of the USH 12 freeway between the Cities of Elkhorn and Whitewater and for the plan not recommending the widening of the existing route of USH 12 from two to four traffic lanes, and requesting that the Walworth County Jurisdictional Highway Planning Committee contact the Wisconsin Department of Transportation to immediately initiate preliminary engineering for the planned extension of the USH 12 freeway.

#### Comments in Opposition to Specific Recommendations of the Preliminary Recommended Year 2035 Walworth County Jurisdictional Highway System Plan

A total of fifteen persons expressed opposition for the plan to continue to recommend the long-planned extension of the USH 12 freeway between the Cities of Elkhorn and Whitewater and/or expressed support for the planned widening of the existing route of USH 12 between the Cities of Elkhorn and Whitewater. Four of the total fifteen persons suggested the existing route of USH 12 be initially widened between the termini of the USH 12 freeway at STH 67 to a point north of CTH A. One person suggested that neither alternative USH 12 improvement between the Cities of Elkhorn and Whitewater be shown on the Walworth County jurisdictional highway system plan. Rather than utilizing public funding on either of the two alternative improvements to USH 12 between the Cities of Elkhorn, one person suggested that public funds should be spent on maintaining the existing route of USH 12 between the Cities of Elkhorn and Whitewater, and one person suggested that public funds should be spent on other needed improvement projects within Walworth County. In addition, the Commission received at the April 9, 2009, meeting of the Walworth County Jurisdictional Highway Planning Committee a signed petition with 141 signatures stating opposition to the planned extension of the USH 12 freeway between the Cities of Elkhorn and Whitewater.

The reasons for opposing the long-planned extension of USH 12 freeway between the Cities of Elkhorn and Whitewater included potential impacts to environmentally sensitive lands and residences, the potential affect on property taxes, the belief that other arterial facilities have a greater need for improvement than the USH 12 corridor, the high cost of extending USH 12, and the potential loss of businesses along the existing route of USH 12 due to traffic being diverted to the planned freeway extension. The reasons for supporting the widening of the existing route of USH 12 between the Cities of Elkhorn and Whitewater included that it would alleviate congestion on USH 12, impact less residences and environmentally sensitive areas, and better accommodate truck traffic travelling on STH 67 between the Cities of Elkhorn and Oconomowoc.

Response:

The planned extension of the USH 12 freeway between the Cities of Elkhorn and Whitewater has been recommended in State and regional plans since the mid-1960's, and in the original Walworth County jurisdictional highway system plan adopted in 1973. The Commission staff was requested by members of the Walworth County Jurisdictional Highway Planning Committee to consider the widening of the existing route of USH 12 from two to four lanes between the Cities of Elkhorn and Whitewater as an alternative to the long planned extension of the USH 12 freeway during the current update and reevaluation of the Walworth County jurisdictional highway system plan. An analysis of the two alternative improvements to USH 12 was conducted by Commission staff and presented to the Walworth County Jurisdictional Planning Committee for consideration. Following review and consideration of the analysis of the two alternatives, the Committee on a 14 to 5 vote recommended that the Walworth County jurisdictional highway system plan continue to recommend the long planned extension of the USH 12 freeway between the Cities of Elkhorn and Whitewater, and to oppose the alternative of widening the existing route of USH 12 from two to four traffic lanes between the Cities of Elkhorn and Whitewater. In addition, the Committee further recommended that the Wisconsin Department of Transportation conduct as soon as possible the necessary preliminary engineering and environmental impact study of the USH 12 corridor between the Cities of Elkhorn and Whitewater.

The Walworth County jurisdictional highway system plan recommendation of the long planned extension of the USH 12 freeway is advisory, providing guidance to the public and governments in Walworth County and to the Wisconsin Department of Transportation. The actual improvement to USH 12 between the Cities of Elkhorn and Whitewater would be determined by the Wisconsin Department of Transportation during preliminary engineering and environmental study. During preliminary engineering and environmental study, the Department would consider a number of alternatives, including extension of the existing USH 12 freeway, the widening of USH 12 from two to four traffic lanes, and a do nothing alternative. When considering alternatives, the Department would attempt to minimize impacts on environmentally sensitive lands, agricultural lands, residences, and businesses. In addition, during preliminary engineering and environmental impact study, the Department would provide substantial opportunities for public involvement prior to a final determination being made by the Department.

Three persons expressed concern over the route of the long-planned extension of the USH 12 freeway impacting the Kettle Moraine State Forest, specifically Bluff Creek.

Response:

The route of the long-planned extension the USH 12 freeway recommended in the year 2035 regional transportation plan was refined between Kettle Moraine Drive and a point north of Bluff Creek to minimize the impact on certain areas within the Kettle Moraine State Forest which have been designated as natural areas of statewide or greater

significance, aquatic areas of statewide or greater significance, and/or rare species habitat associated with Bluff Creek. During preliminary engineering and environmental study for improvements to the USH 12 corridor between the Cities of Elkhorn and Whitewater, the Wisconsin Department of Transportation would attempt to minimize the impacts on environmentally sensitive lands, including the Kettle Moraine State Forest.

Fifteen persons questioned the number of impacts to residences and businesses under the alternative to widen the existing route of USH 12 between the Cities of Elkhorn and Whitewater provided in the comparison of USH 12 alternatives between the USH 12 and STH 67 interchange and CTH P. Nine of the total fifteen persons suggested that the analysis should include the number of residents and businesses impacted by the alternative to widen the existing route of USH 12 from two to four traffic lanes identified by concerned citizens along USH 12 and presented to the Walworth County Jurisdictional Highway Planning Committee at its August 13, 2009, meeting be documented in the report. Five persons questioned the estimate of costs provided for each alternative. One person suggested that the cost for relocating utilities should be included in the estimate of costs.

Response:

The table comparing the costs and impacts of the two alternative improvements to USH 12 between the Cities of Elkhorn and Whitewater as presented in the newsletter for the preliminary recommended year 2035 Walworth County jurisdictional highway system plan has been revised (see Table 1). A separate category was added to the table identifying the number of potential disruptions to residences, businesses and institutions by each alternative improvement. A disruption is defined as any residential, commercial, or institutional lot located along or adjacent to each alternative improvement.

The estimate of project costs for each alternative improvement is at a level appropriate for County-wide and regional planning. The estimated project costs used in the analysis of alternatives were based on costs of other projects of similar types having been constructed throughout southeastern Wisconsin. The estimated project costs for each alternative included construction, engineering, contingencies, traffic control, storm water management facilities, and any clearing, grubbing, and grading within the right-of-way. However, utility relocation was not included in the estimated project cost for each alternative. Utility relocation would be borne by either the owner of the utility or the Department depending on whether the utility needing relocation was within the roadway right-of-way or an easement owned by the utility.

As the agency responsible for any improvement to USH 12 between the Cities of Elkhorn and Whitewater, the Wisconsin Department of Transportation would estimate the potential impacts and project costs for each alternative improvement to USH 12 in greater detail when conducting preliminary engineering and environmental impact study for improvements to the USH 12 corridor between the Cities of Elkhorn and Whitewater. The mitigation of potential impacts, including the potential impacts identified by the group of concerned citizens residing along USH 12, would also be addressed during the subsequent preliminary engineering and environmental studies.

One person expressed opposition to the widening of USH 14 in Walworth County based on the potential impacts to farmland.

Response:

The preliminary recommended year 2035 Walworth County jurisdictional highway system plan does not recommend the widening of USH 14 between the Rock County line

Table 1

COMPARISON OF USH 12 ALTERNATIVES BETWEEN THE USH 12 AND STH 67 INTERCHANGE AND CTH P

|  | Alternative Alignments  |  |  |  |
|--|---|--|--|--|
| Evaluation Measures                          | Long-Planned  | Freeway Route <sup>a</sup>                                     | Existing USH 12 Route Without Long-Planned Freeway Route Widened to Provide Four Traffic Lanes |  |
| Right-of-Way Impacts                         |   |  |  |  |
| Acquisitions/Relocations                     |   |  |  |  |
| Residential Structures                       | 2   | .9 <sup>b</sup>  | 10   |  |
| Commercial Structures                        |   | 0  | 8  |  |
| <ul> <li>Institutional Structures</li> </ul> |   |  | 1  |  |
| • Acres                                      | 4   | 91   | 66   |  |
| Primary Environmental Corridors (acres)      | _   | 14   | 21   |  |
| Secondary Environmental Corridors (acres)    | 5   |  | >1   |  |
| Isolated Natural Area (acres)                | 15  |  |  |  |
| Wetlands (acres)                             | 19  |  | 6  |  |
| Prime Agricultural Land (acres)              | 291   |  | 34   |  |
| Disruptions <sup>c</sup>                     |   |  |  |  |
| <ul> <li>Residential Units</li> </ul>        | 41 to 50 <sup>b</sup>   |  | 173 to 205   |  |
| <ul> <li>Commercial Structures</li> </ul>    |   | 2  | 28 to 47   |  |
| <ul> <li>Institutional Structures</li> </ul> |   | 0  | 3  |  |
|  | Initial Two-Traffic<br>Lane Arterial<br>without Grade<br>Separation | Ultimate Four-Traffic<br>Lane Freeway with<br>Grade Separation | Four-Traffic Lane Arterial without Grade<br>Separation   |  |
| Capital Costs (2008 Dollars)                 |   |  |  |  |
| Construction                                 | \$37,200,000  | \$100,000,000  | \$55,000,000   |  |
| Right-of-Way                                 | \$16,700,000  | \$16,700,000   | \$9,200,000  |  |
| Total  | \$53,900,000 <sup>d</sup>   | \$116,700,000 <sup>d</sup>                                     | \$64,200,000   |  |

<sup>&</sup>lt;sup>a</sup> The conceptual alignment of the long-planned freeway route has been refined from Kettle Moraine Drive to a point north of Bluff Creek to minimize the impact on certain areas within the Kettle Moraine State Forest which have been designated as natural areas of statewide or greater significance, aquatic areas of statewide or greater significance, and/or rare species habitat associated with Bluff Creek. Bluff Creek is a Class I trout stream with high-quality springs and associated calcareous fens running through a designated State Natural Area supporting threatened and endangered species.

Source: SEWRPC.

<sup>&</sup>lt;sup>b</sup> Should the conceptual alignment of the long-planned freeway route be refined to avoid the existing residential development east of Silver Lake, the number of residential structures potentially requiring acquisition or relocation could be reduced to three structures, and the number of disruptions to residential units could be reduced to a range of 11 to 16 units.

<sup>&</sup>lt;sup>c</sup> Disruptions is defined as any residential unit, or commercial or institutional structure located within about 200 feet of the right-of-way required for each alternative.

<sup>&</sup>lt;sup>d</sup> Does not include the \$23.2 million estimated to reconstruct the existing USH 12 route between the Cities of Elkhorn and Whitewater maintaining two traffic lanes.

and the Illinois State line from two to four lanes. However, it does recommend the reservation of right-of-way to accommodate potential future improvement of the facility beyond the design year of the plan. During preliminary engineering and environmental study for the reconstruction of segments of USH 14 between the Rock County line and the Illinois State line, the Wisconsin Department of Transportation would consider a number of alternatives, including reconstruction without additional lanes, reconstruction with additional lanes, and doing nothing. When considering these alternatives, the Department would attempt to minimize impacts to residences and businesses, agricultural lands, and environmentally sensitive areas.

One person expressed opposition to the widening of STH 50 between IH 43 and STH 67 based on potential impacts to businesses and residences, and suggested that a two-lane facility with a two-way left turn lane be constructed. One person expressed opposition to the widening of STH 50 between CTH F (south) and a point west of Geneva Street. The Town of Delavan chair expressed opposition to the planned widening of STH 50 between CTH F (south) and CTH F (north) based on the potential impacts to Delavan Lake, and requested that alternative routes be considered to divert traffic from this segment of STH 50. In addition, the Town of Delavan provided a signed petition with 225 signatures opposing the widening of STH 50 between CTH F (south) and CTH F (north) based on the potential impacts on businesses and residences, and on Delavan Lake, and requesting that alternative routes for STH 50 be considered to divert traffic from this segment of STH 50.

Response:

The year 2035 regional transportation system plan and the preliminary recommended year 2035 Walworth County jurisdictional highway system plan recommends the provision of four traffic lanes on STH 50 between IH 43 and CTH F (south), based on the current year 2006 or the forecast year 2035 average weekday traffic volumes exceeding the design capacity of the existing two traffic lane facility. The plan also recommends the reservation of right-of-way to accommodate potential future improvement of the STH 50 beyond the year 2035 between CTH F (south) and a point west of Geneva Street based on forecast year 2035 average weekday traffic volumes approaching but not exceeding the design capacity of the existing two lane traffic facility. The forecast year 2035 traffic volumes are derived from projected travel based on the regional land use plan.

STH 50 between CTH F (south) and CTH F (north) is generally a two traffic lane roadway approximately 24 feet wide with an auxiliary lane and curb and gutter on the north side of STH 50, and a partial paved shoulder on the south side of STH 50. The current total paved width is about 33 to 40 feet. On the bridge over Delavan Lake, STH 50 is approximately 52 feet in width with two traffic lanes and two auxiliary lanes. The overall right-of-way width on this segment of STH 50 ranges from 66 to 85 feet. In 2006, average weekday traffic volumes on this stretch of STH 50 ranged from 14,000 to 18,000 vehicles, exceeding the 14,000 vehicles per average weekday design capacity of a two traffic lane arterial. Forecast year 2035 average weekday traffic volumes on this stretch of STH 50 ranges from 20,000 to 22,000 vehicles, also exceeding the 14,000 vehicles per average weekday design capacity of a two traffic lane arterial.

Four traffic lanes could readily be provided within the existing right-of-way on STH 50 between CTH F (south) and CTH F (north). The right-of-way required for a four traffic lane undivided arterial (with no parking or auxiliary lanes) is typically a minimum of 66 feet with a desirable width of 80 feet. The 66-foot right-of-way would permit a 48-foot pavement width with nine feet on each side of the roadway for terrace. The 80-foot right-

of-way would permit a 52-foot pavement width with 14-feet of terrace. In addition, the needed four traffic lanes could also be provided on the bridge crossing Delavan Lake, which currently has a 52-foot pavement width.

The potential effectiveness of diverting traffic from STH 50 between IH 43 and CTH F (south) is limited. The traffic on the segment of STH 50 between IH 43 and CTH F (south) is predominately traffic travelling between the City of Delavan and the Lake Geneva area, and between the City of Delavan and the Walworth/Fontana area. In particular, travel is predominately to and from the downtown Delavan area and the commercial development east of IH 43. Thus, a bypass could relieve STH 50 by serving traffic which has one trip end in the City of Delavan area and the other trip end outside of the Delavan area. Such a bypass must be located relatively close to the downtown Delavan area and the commercial development east of IH 43 to have the potential to attract any significant traffic. Given the size and location of Delavan Lake, the travel indirection attendant to a bypass south of Delavan Lake makes such a route likely infeasible. Mound Road located north of STH 50 could serve as a northern bypass route of STH 50. However, it would not be expected to divert enough traffic from those vehicles travelling to the City of Delavan area from the Walworth/Fontana on Geneva Lake area to eliminate the need for the provision of four traffic lanes on STH for between IH 43 and CTH F (south). The construction of an interchange on IH 43 at CTH F may attract additional traffic to STH 50 between CTH F (south) and CTH F (north) as vehicles with a trip end in the Walworth/Fontana area wanting to travel east on IH 43 may find it preferable to use the interchange at CTH F to access IH 43 rather than STH 67.

Currently, the Wisconsin Department of Transportation is conducting preliminary engineering and environmental study for the reconstruction of STH 50 between IH 43 and STH 67. The Department is considering a number of alternatives, including reconstruction at current capacity, and reconstruction with additional lanes. In addition, the Department considered, but dismissed, two alternatives to widening STH 50 that were suggested during the Department's public informational meetings held for the project—the construction of an interchange on IH 43 at CTH F to relieve traffic on STH 50, and the use of STH 67 as an alternative route to STH 50—as these two alternatives may not be expected to divert enough traffic from STH 50 to eliminate the need for the provision of four traffic lanes on STH 50. At the conclusion of preliminary engineering and environmental study a determination would be made as to how this segment of STH 50 would be reconstructed.

One person questioned the need of the Walworth County jurisdictional highway system planning effort given that the same issues were considered and addressed in the Walworth County comprehensive plan completed in November 2009.

Response:

The Commission adopted in June 2006 the regional transportation plan, as set forth in SEWRPC Planning Report No. 49, *A Regional Transportation System Plan for Southeastern Wisconsin: 2035*. The regional transportation plan contained an up-to-date functional arterial street and highway system plan which consists of recommendations concerning the general location, type, capacity, and service levels of the arterial street and highway facilities required to serve southeastern Wisconsin and Walworth County to the year 2035. The regional transportation plan, however, did not reevaluate, but continued the recommendations from the year 2020 county jurisdictional highway system plans as to which levels and agencies of government should assume responsibility for the construction, operation, and maintenance of each of the various arterial facilities included

in the plan. In 2009, the Commission staff initiated effort for an update to the Walworth County jurisdictional highway system plan. This planning effort was intended to provide a review and reevaluation, and recommendations as to which level and agency of government should have jurisdictional responsibilities for each segment of the arterial street and highway in Walworth County. In addition, during and following the preparation of the year 2035 regional transportation system plan, the Walworth County Jurisdictional Highway Planning Committee and Walworth County local governments requested specific functional improvement issues that were also considered during the current Walworth County jurisdictional highway system planning effort.

In November 2009, the Walworth County Board of Supervisors adopted a comprehensive plan for Walworth County, as set forth in SEWRPC Community Assistance Planning Report No. 288, *A Multi-Jurisdictional Comprehensive Plan for Walworth County: 2035*. The comprehensive planning process was undertaken by Walworth County, 13 of 16 towns in the County, and the Commission. The year 2035 regional transportation system plan was incorporated into the County comprehensive plan. However, the comprehensive plan recognized the need for the review and reevaluation of the Walworth County jurisdictional highway system plan, and included a summary of the specific functional improvements and jurisdictional highway system plan recommendations from the regional transportation plan to be considered during the Walworth County jurisdictional highway system planning effort.

#### **Comments Regarding Commission Solicitation of Public Comment**

Seven persons questioned whether there was sufficient notice for the public informational meeting/hearing. One of the total seven persons suggested that meeting notices be sent to each affected business and residence. Two persons indicated having difficulty finding a meeting agenda on the Commission's webpage.

Response:

The public informational meeting/hearing and public comment period for the preliminary recommended year 2035 Walworth County jurisdictional highway system plan was announced in paid newspaper display ads, in the study newsletter, and on the study website. The announcement for the meeting and public comment period was published in the main section of the Elkhorn Independent, the Whitewater Register, The Delavan Enterprise, the Lake Geneva Regional News, the Walworth/Fontana Times, and under the legal notices section of East Troy News. The notices were published on either March 18, 2010, or March 19, 2010—about a week prior to the public informational meeting/hearing held on March 25, 2010. The Commission staff typically notices public meetings for its planning efforts 5 to 10 business days prior to the scheduled meeting date. When given a longer notice period, the staff has received complaint that the meetings were noticed too far in advance of the meeting and that people find it difficult to remember to attend the meeting. In addition, the notice of a public meeting also announces the start of a public comment period which typically lasts for 30 days.

The meeting and public comment period was also noticed in a newsletter prepared by Commission staff that summarized the preliminary recommended year 2035 Walworth County jurisdictional highway system plan. The newsletter was distributed using a variety of methods:

• Mailed to about 20 interested persons

- Mailed to all County Supervisors, and City, Village, and Town chief elected officials, and to a number of City Alderpersons, Village Trustees, and Town Supervisors in Walworth County
- Mailed to all County, City, Village, and Town Clerks and Administrators in Walworth County
- Mailed to a list of media contacts throughout Walworth County
- Published on the study website
- Distributed at the public informational meeting/hearing

The meeting and public comment period was also noticed on the study website (<a href="www.sewrpc.org/walwjhsp">www.sewrpc.org/walwjhsp</a>) that was established for the study. The website also provides summary information, draft report chapters, study newsletters, agenda and minutes of study Advisory Committee meetings, and display boards and the presentation from the public informational meeting/hearing.

For those unable to attend the public informational meeting/hearing, comments on the preliminary recommended year 2035 Walworth County jurisdictional highway system plan could have been submitted to Commission staff through April 17, 2010. Comments could have been submitted via letter, e-mail, fax, or comment form available on the Commission's website.

In addition, the public was permitted to provide comment by the Walworth County Jurisdictional Highway Planning Committee at their meetings, which were held on April 9, 2009, July 16, 2009, August 12, 2009, and November 4, 2009. The Committee representing each city, village, and town within Walworth County, the County itself, and the Wisconsin Department of Transportation guided the jurisdictional highway planning effort. Comments were provided at the April 9, 2009, and August 13, 2009, Committee meetings. At the April 9, 2009, meeting, three persons inquired about or provided comments on the long planned extension of the USH 12 freeway between the Cities of Elkhorn and Whitewater. In addition, a signed petition was provided to Commission staff with 141 signatures stating opposition to the planned extension of the USH 12 freeway between the Cities of Elkhorn and Whitewater, At its August 13, 2009, meeting, the Committee permitted members of the public in attendance to give comment in a "town hall" format on the two alternative improvements for USH 12 between the Cities of Elkhorn and Whitewater—the long-planned extension of the USH 12 freeway and the widening of the existing route of USH 12. At that meeting, a total of thirty-two persons asked questions or provided comment. All but one person inquired about or provided comment on the two alternative improvements to the USH 12 corridor between the Cities of Elkhorn and Whitewater—the long planned extension of the USH 12 freeway and the widening of the existing route of USH 12 from two to four traffic lanes. In addition, a signed petition was provided to Commission staff with 944 signatures stating opposition to the alternative to widen the existing route of USH 12 between the Cities of Elkhorn and Whitewater.

The Commission's public participation process is evaluated following completion of all of its planning efforts. Thus, following the completion of the Walworth County jurisdictional highway system plan, the process used during the planning effort will be evaluated, and any suggestions made during the planning effort would be considered and evaluated. Based on the evaluation, the Commission staff may recommend revisions and additions to the public participation process utilized in its planning efforts.

In addition, the public will also have an opportunity to provide public comment during preliminary engineering and environmental study conducted by the Wisconsin Department of Transportation for improvements to USH 12 between the Cities of Elkhorn and Whitewater. The alternatives considered by the Department would likely include extension of the existing USH 12 freeway, the widening of the existing route of USH 12 from two to four traffic lanes, and doing nothing.

#### **Other Comments and Suggestions**

One person suggested that safety improvements be made to the intersection of USH 12 and CTH A. One person expressed opposition to a roundabout being considered by the Wisconsin Department of Transportation for the intersection of USH 12 and CTH A. One person suggested that safety improvements be made to the intersection of USH 12 and STH 20.

Response:

While one of the objectives of the year 2035 regional transportation system plan is a multi-modal transportation system which reduces accident exposure and provides for increased safety, specific intersection treatment recommendations are at an inappropriate level of detail for a regional transportation plan and jurisdictional highway system plan, and are the responsibility of the level of government having jurisdiction of the roadway facility where the intersection is located.

Two persons suggested that an alternative truck route for USH 14 be established along either CTH C or CTH K and then along STH 67 to divert truck traffic around the Villages of Darien and Walworth.

Response:

The jurisdictional transfer of either CTH K or CTH C between USH 14 and STH 67 to State jurisdiction was considered by Commission staff during preparation of the preliminary recommended year 2035 Walworth County jurisdictional highway system plan. However, it was recommended that the year 2035 Walworth County jurisdictional highway system plan continue to recommend that both CTH K and CTH C between USH 14 and STH 67 remain under County jurisdiction based on application of the jurisdictional criteria used to develop the preliminary recommended year 2035 jurisdictional highway system plan.


By law, the Wisconsin Department of Transportation cannot restrict trucks from using facilities under its jurisdiction. In order to restrict trucks from utilizing USH 14 through the Villages of Darien and Walworth, the segment of USH 14 between IH 43 and the Illinois state line would have to be transferred to local jurisdiction. However, based on application of the jurisdictional criteria, Commission staff has recommended that USH 14 between IH 43 and the Illinois state line remain under State jurisdiction.

The recommendations contained in the Walworth County jurisdictional highway system plan as to which unit of government—State, county, or local—should have jurisdictional of each segment of arterial street and highway are advisory. Thus, should the Wisconsin Department of Transportation, Walworth County, and the local municipalities in southwest Walworth County agree, either CTH K or CTH C between USH 14 and STH 67 could be transferred to State jurisdiction, and portions of USH 14 between IH 43 and the Illinois state line could be transferred to local jurisdiction.

In regards to a diversion of traffic from the Village of Walworth, the preliminary recommended year 2035 Walworth County jurisdictional highway system plan

recommends the reservation of right-of-way to accommodate a future rerouting of STH 67 that would bypass the Villages of Walworth and Fontana on Geneva Lake that would potentially be needed beyond the year 2035. It is expected that the Wisconsin Department of Transportation would consider the need to divert traffic from the Village of Walworth when conducting preliminary engineering and environmental impact study for the eventual reconstruction of either USH 14 and STH 67 in southwestern Walworth County.

In regards to the diversion of traffic from the Village of Darien, the year 2035 regional transportation plan had recommended the extension of Foundry Road to USH 14. This recommendation would have been expected to provide capacity relief to the Village center and specifically the intersection of CTH X and USH 14. However, this recommendation was reconsidered as part of the Walworth County jurisdictional highway system plan effort as the intersection of the planned extension of Foundry Road and USH 14 would provide neither the desirable (1.320 feet) nor minimum (1.000 feet) separation between the ramp and a new public road as specified in the Wisconsin Department of Transportation guidelines for access control. Consequently, Commission staff recommended that the Walworth County jurisdictional highway system plan no longer identify the extension of Foundry Road between Madison Street and USH 14, and instead identify Madison Street between Foundry Road and Badger Parkway, and Badger Parkway between Madison Street and USH 14 as an arterial facility. Badger Parkway was constructed to accommodate heavier truck traffic and traffic volumes, and has an exclusive left turn lane on the northeast bound approach to its intersection with USH 14. In addition, Foundry Road and Madison Street could be connected with a long-radius roadway segment to eliminate the right-angle turns at the intersection. These facilities would also be expected to provide some traffic relief to the Village center. However, there would still be truck traffic through the Village center from trucks travelling through the Village on USH 14.



#### Appendix A

RECORD OF PUBLIC INFORMATIONAL MEETING AND HEARING ON THE PRELIMINARY RECOMMENDED YEAR 2035 WALWORTH COUNTY JURISDICTIONAL HIGHWAY SYSTEM PLAN, ELKHORN AREA HIGH SCHOOL, CITY OF ELKHORN, MARCH 25, 2010

#### Appendix A-1

#### ATTENDANCE RECORD AND TRANSCRIPT OF THE PUBLIC INFORMATIONAL MEETING AND HEARING

#### SIGN-IN ROSTER

#### Public Meeting/Hearing Preliminary Recommended Year 2035 Walworth County Jurisdictional Highway System Plan

Thursday, March 25, 2010 Auditorium Elkhorn Area High School Elkhorn, Wisconsin

| Name                  | Address   | Community                |
|-----------------------|---|--------------------------|
| 1. Buenda Dean        | 5116StateRd50   | Delavan (Township)       |
| 2 Jay Oran            | SILL State la 10  | Delavan Township         |
| 3. Matt Malvitz       | 1700 Forview De   | Elhorn Tunship Color     |
| 4. Noncy Russell      | 1700 Foirview De  | LokeGeneus (C.TY)        |
| 5. Morly Les          | La W 5470 CR BS   | Elphan 5371              |
| 6. GARY WELSH         | W723Z CRA   | ELHIOEN, 53121           |
|                       | NB427 VS Huy 12   | ElKhan WI 53121          |
|                       | 5075 Town Hall  |                          |
| 9. Ken Adams          | N 15 W  | ·                        |
| 10. RICK ( SLLAWA     | Y X15036 ROBINSON   | DR ELRHORY 53/14         |
| 11. BARRY Lung        | W5614 GOOLHILL  | DR ELKHUM (5312)         |
| 12. BARB MAJKELAK     | WS302 Pebble Beach DA   | 2 ElKhorw S3124          |
|                       | W5302 PEBBLE BEACH !  |                          |
| 14. Denvis Lockharer  | N6407 STALMAN RD  | SULAR CRIBE              |
| 15. BARBARA A FISCHIA | NGDI THAMPER CT   | Town or LA FATERIE       |
| 16. Venn Ger Karr 1   | Ur964 Westshore Dr.   | Town La Grange           |
| 17. John Murphy       | W238/ SainTRoters Rd  | Town of East Troy        |
| 18 WIGADIO TONINA     | - NAGUL PURING (LAR)  | Town of Told             |
| 19. Elgen Dempsen     | W5705 CTY RIA, ENKYX<br>W4E5C CL RIES ELLA<br>VELJ ZEG HUY JC<br>R.O. BOX 557 FON | my Sugar Crack           |
| 20. Jank              | WHESCOR RES ELL   | ly laterate              |
| 21. W.J. MVLAC        | 15 / 26 HW/ 30  | DEZAVAW, W               |
| 22. BoB KlockARS      | ( P.O. Box 557 For  | TANA, WIT                |
| 23. UPU DUTZUN        | Notif Laura Rei   | ikhorn, wi               |
| 24. Charl Hear        | 101 Everynew Pky 47   | Elhlian wit              |
| 25. VOEKOINK          | 505 W. Madison  | Nerica WZ                |
| 26. Marigh Salay      | W50 No Robinson De 9<br>N600 4 Fata Nd E  | 1 khorn - Towns Calvarge |
| 27. Martha Flory      | NGODY Fata Id E   | Elkhom                   |
| 28. EFF BLUHA N       | 1785 US AWY/Z E   | CKHORN                   |
|                       | WWW 18492 COUNTY RD A   |                          |
|                       | ENS W4947 OAKWOOD [   |                          |
|                       | nn W5119 Stewan   |                          |
| 32. LOREN FWAITE      | W5490 CTY RD A  | ELYKORN,                 |
| 33. DONALD G. DEICHGE | - PO BOX P9   | DELAVAN 53115            |
| 34. Gillen Wernsuch   | W3405 Md modelly  | Delauran                 |
| 35. from Martin       | NSGO4 Fosten Rel.   | ECKhorn WIS3121          |
| 36. (alherine M. Clu  | uen SD12 Hwy SD   | Delavan                  |
| 37. Jim Lot fos       | W4725 PINB 4.   | Elkhorn 5812(            |
| 38. Fevald eterse     | n N7622 Pleasant Poin   | t Circle, El Khoru.      |
| 39 Bruno Schiftleg    | er W3790 PotterRes  | Elkhorn:                 |
| 40. 1 om //           | WE 200 1.1911   | FILLER                   |
| 41. Manag Jas.        | Ling W5187 Bay Shore  | Elkhorn                  |
| 42. David tatzelft    | 0 17 D. First St. Geneus  | _ IL 60134               |
| 43. Chizabeth hyon    | 5 323 Southeastern (+   | . Genoa City, WI 53128   |
| 44. ROBERT W. ARNOW   | NG 202 FOSTER RD. E   | LIKITORN WI 53121        |
|                       | W 6009 Bower Rof 1  |                          |
|                       | W State Rd. 50 Velau  |                          |
|                       | N4836 (ty 0 Del   |                          |
| 48. Dorothy Buryell   | 114236 ld O Dela  | ver W   5/11)            |
| 49. Mouleon Varide    | In Olkhorn In   | agreement                |
|                       |   |                          |

#### SIGN-IN ROSTER

#### Public Meeting/Hearing Preliminary Recommended Year 2035 Walworth County Jurisdictional Highway System Plan

Thursday, March 25, 2010 Auditorium Elkhorn Area High School Elkhorn, Wisconsin

|       | Name         |            | Address                       |           | Community             |                    |
|-------|--------------|------------|-------------------------------|-----------|-----------------------|--------------------|
| 50.   | Dene Bo      | usharan    | Welyn                         | nih wi    |                       |                    |
| 51.   | Kanga        | t Anderen  | - N7                          | 622 US    | Hm 12                 | Ella               |
| 52.   | Johnell      | Ander      | s-                            | Ш         |                       |                    |
| 53.   | Jamie,       | I Stopp    | D N64                         | 11 Hwy    | 12 EIK                | 1W, MON            |
| 54.   | (Jen /       | Thans      | WRIZ                          | enote     | Waf. Co               | j                  |
| 55.   | Deepa        | Mill.      |                               |           | Community             |                    |
| 56    | Gusld l      | Wishek     | B0730                         | 59 XD.    | uin, Wis.             | 53/14              |
| 57.   | Dicki L      | Price      | W.C. P. Wie                   | Wacks     | Elthorn L             | $\partial_{\perp}$ |
| 58.   | PATRICK GARD | WER 3      | RH. DAMERMAN<br>2857 BARTELLS | DR C      | ELOIT, WI             |                    |
| 59.   | Potril ?     | Wiffin-    |                               |           | Fuan of La            | Grange             |
| 60.   | FRANK 1      | MEKEANN    |                               |           | eloit WI              |                    |
| 61.   | Bill Leh     | na NG:     | 522 Huz                       | 12 1      | ≤1 Khora<br>liteuratu |                    |
| 62.   | DAN SA       | BLE 131    | N. Bemore                     | KSA, WH   | utewatu               |                    |
| 63. ( | gordon       | + Alyce S  | mith                          | N7922 H   | Lwg12 El              | Khorn, let         |
| 64.   | faul 1 Se    | fliceat    | Saker 1                       | N7850US   | :(2 Sellon            | rest 3/2/          |
|       |              |            |                               |           | eadowlark             |                    |
|       |              |            |                               |           | SHUR PR               | 33121              |
| 67.   | Batrucia     | Ehler      | N625                          | 8 Cty Rd  | H Elle                | kom 53121          |
| 68.   | Kachaia      | Mhin       | ne W594                       | 49 Oty Ko | t f Elkhi             | n/53/21            |
|       |              |            |                               |           | elowan 531            |                    |
| 70.   | Dorothy 1    | Burwill D' | 1836 Court                    | O, Delai  | RL W15311             | 5_                 |
|       |              |            |                               |           | in of Sugar (         |                    |
| 72.   | Barber       | z Lonuc    | KE 108                        | 339 KW    | Danker W              | hiteweter          |
| 73.   | Russell      | Helming    | W86                           | 15 Hazial | Dr White              | water              |
| 74.   | Sprley       | Grant      | - 3925.4                      | Buckingho | in Blud.              | Whotween           |
| 75.   | Stapan       |            | N 4018                        |           |                       |                    |
| 76    | St. 1        | Hon.       | 17990                         | Hybu      | D Whit                | elater             |
| 78.   | Kathy        | Ma('arv    | ille N12                      | 58 COUR   | TRY SIDE              | ELKHORN            |
| 70    | Parl         | 1 11       |                               | (4        | ' "                   | 16                 |

#### Commission Staff

| Kenneth R. Yunker      | Executive Director            |
|------------------------|-------------------------------|
| Christopher T. Hiebert | Chief Transportation Engineer |
| Ryan W. Hoel           | Principal Engineer            |
| Eric D. Lynde          | Engineer                      |
| Xylia N. Rueda         | Research Annalyst             |
| Jason Biernat          | Intern                        |
| Gary Korb              | Regional Planning Educator    |
|                        |                               |

PUBLIC COMMENTS IN RE:

SOUTHEASTERN WISCONSIN REGIONAL PLANNING COMMISSION OPEN HOUSE PUBLIC MEETING ON KRM DEVELOPMENT

PUBLIC COMMENTS, taken before KAREN L. HOWELL, a Registered Professional Reporter and Notary Public in and for the State of Wisconsin, at Elkhorn Area High School, 482 East Geneva Street. Elkhorn, Wisconsin, on March 26, 2010, commencing at 4:30 p.m. and concluding at 6:35 p.m.

> . Suite M185 waukee. WI 53 (414) 224-9533 (800) 456-953

SEWRPC PUBLIC MEETING, 03/26/2010

2 INDEX 3 4 Page 5 Gene Buchanan
Gerald Pelishek
Peter Spaulding
Sylvia Baker
Barbara Fischer
Jeff Bluhm
Rick Callaway
Barbara Majkrzak
Gerald Petersen 6 7 8 9 10 Attachment Identified: Memo To Village Of Walworth Plan Commission From Gene Buchanan And Map Depicting Alternate Route Suggestion. 11 12 13 14 15 16 17 18 19 20 21 22 23 24 25

BROWN & JONES REPORTING, INC.

TRANSCRIPT OF PROCEEDINGS

2

5

6 05:56 7

9 05:57

05:57 10

05:57 11

05:57 12

05:57 13

05:57 14

05:57 15

05:58 18 05:58 19

05:58 20

05:58 21 05:58 22

05:58 23

05:58 24 05:58 25

05:58

05:58 2

05:58

05:58 5

05:58

05:58 8

05:58

05:58 9

05:59 11

05:59

05:59 12

05:59 15

05:59 16

6

10

13

17 05:59 18

19

20

21

22

23

24

25

05:57 05:57 17

05:55 3

05:56 4

05:57 05:57 8

MR. GENE BUCHANAN: My name is Gene Buchanan, and I'm in Walworth, and I'm representing the Walworth Grade School. I have a prepared statement that I gave to the Village of Walworth Planning Commission, and it will only take a second to read it.

We are concerned about mostly truck traffic near the school that is in Walworth. My proposal involves relocating truck traffic and keeping our school children safe. I therefore propose that the Wisconsin DOT considers establishing a truck route to remove most large trucks from our local towns.

I ask that you consider an option that we can submit as an alternate to the plan that is already submitted to Walworth, and I propose that truck route starting at US 14 and Highway 67 south of Walworth go west four miles to Highway K and back to Highway 14 to the intersection of K between Walworth and Marion.

This also could be a truck route for North 67 by continuing on to County Trunk X and I-43 northeast of Darien and southwest of Delavan. This would add five or six miles to the route but

BROWN & JONES REPORTING, INC.

SEWRPC PUBLIC MEETING, 03/26/2010

would ultimately bypass Walworth, Fontana and Williams Bay.

The Village of Darien is faced with a truck problem in their village. Almost all of the truck traffic at the County X and US 14 intersection that involves turning is from a cold storage facility at County Trunk X and County C.

Darien has proposed that Foundry Road will be upgraded to come into Darien from the west into their industrial park and come to US 14 just east of I-43. County C could also be used by all the southbound trucks using C south to Sharon and 67 East to 14.

The Sharon Grade School is on the southeast corner of the intersection, but almost no children cross the highway but go south and west. This is no closer than Highway 14 is to Darien Grade School except it has no turns. If that is a problem, probably then a bypass could skirt to the north of Sharon where no residents are involved, and I was going to say a little more about that, but that's what we are asking to be considered. Thank you.

MR. GERALD PELISHEK: My name is Gerald Pelishek. I'm a private developer in the Darien

my statement today with a further written

area. My statement here at this time is going to

be partial due to my health, but I will supplement

issues right now in Walworth County, and when I

look at your maps that you present, it shows a

real heavy red line for Highway 12 and a lesser

per day, and I hope that that heavy line for

Highway 12 is not misleading in comparison to

Highway 14 because we believe we have a very

serious problem on Highway 14 that needs to be

construction from the Illinois state line through Walworth to Darien. On April 2nd of 2007, I wrote

a letter that I'm going to read part of it. and

my written statement, but the letter stated in

part that during the 1960s at which time in

and a determination of Foundry Road as the

north/south local traffic corridor was being

BROWN & JONES REPORTING, INC.

SEWRPC PUBLIC MEETING, 03/26/2010

Darien and southerly to Sharon, Wisconsin.

-- this Highway 89 corridor.

through the Lauderdale Lakes area.

considered. The Darien town chairman at that time suggested that Highway 89 be extended through

Mr. Buchanan just stated, and I'm concerned that.

at least to my knowledge, I wonder if enough study

has been done as it would relate to using Highway

the state line, it makes a lot of good sense, and

concerned and disruption of property owners, it's

going to be by far a lesser situation than going

Highway C, in my case, I have been

moaning about it since 1980. They rejected a plan

that I had from the advice -- this is back to the

Darien village board. That plan that I had drawn

up by a surveyor related to subdividing a piece of

property in Darien and was rejected primarily

because we didn't take into account Highway C,

which was part of their plan, and that was 1980,

and it still is not done. And when you make these

plans, it's very difficult for a developer to sink

its teeth into anything when, for lack of a better

as far as the economics of road construction is

This pretty well harmonizes with what

When you look at it from Whitewater to

I'll give you a copy of the letter when I give you

Wisconsin, Highway 15, which is now Interstate 43.

Highway 14 presently is under study for

red line for Highway 14, but both of them for the figures you see are in excess of 7,000 vehicles

The Highway 14 and Highway 12 are big

2 3

4 5

statement.

addressed.

6 8

9 10 11

12 13

15 16 17

18 19 20

21 22 23

25

24

2 3 4

5 6

> 8 9

10 11 12

13 14 15

16 17

19 20 21

22 23

24 25

BROWN & JONES REPORTING, INC. 414-224-9533

word, when it is a little bit on the wishy-washy side.

2

3

5

6

10

11

12

13

14

15

16 17

19

20

21

22

23

24

25

2

3

4

5

6

7

10

11

12

13

14

15

16

17

18

20

21

22

23

24

25

This Highway C is an important valuable link right now. It always has been a valuable link and has been a problem. We have in the Darien area -- we have Versacold Cascade in Darien, we have Professional Power Products. All these have heavy, heavy, heavy trucking business. We also have some holding trucking, we have American Spirit Trucking, not to mention Smooth Operators.

I mean. I think that we deserve as hard a look as you do over in Elkhorn, and again I hope that people are not being misled by the heavy red line that you have on your drawing in comparison to the Highway 14. Now I'll supplement the rest of this with a written statement. Thank you.

MR. PETER SPAULDING: My name is Pete Spaulding, and I live just south of Highway 12 north of Elkhorn on Lauderdale Lakes, so I'm going to -- I can see the highway from  $\ensuremath{\mathsf{my}}$  front porch. However, I'm pleased to see that your preliminary recommendation is to continue the divided highway all the way up to Whitewater, from Elkhorn to Whitewater. I think that is the way it ought to

> BROWN & JONES REPORTING, INC. 414-224-9533

SEWRPC PUBLIC MEETING, 03/26/2010

8

be. I know that there are other options, and that is to expand to four lanes the existing Highway 12 overpass.

If you look at the traffic pattern, I'm sure you have, some people are going to go up 67 all the way up to Oconomowoc, and other people are heading west to Madison, Whitewater or wherever. We would like to see bringing the plans in quick to build at least two lanes going off toward Whitewater on the proposed four lane

You don't have to do all four lanes at once, but just, you know, that would alleviate the problem that we have that we are seeing on the curve to Highway 12 as it goes to 67, and that's my story, and thank you.

MS. SYLVIA BAKER: I have lived on U.S. Highway 12 all my life, and I can assure you it is a busy highway. It is our understanding that when the meeting was held in August and again when all of the meetings were held at the individual townships that there was only one option, and that option was that we see an extension of the Highway 12 to Whitewater.

I also have concerns with the survey that is part of this presentation. I feel that it

utilities that are going to have to be moved.

is electricity, huge numbers of electricity

There is fiber optics, telephone, sewers. There

utilities as we have in the area between Elkhorn

and Whitewater. There are 1,586 houses that are

I think those should be included in

involved with being put out of their homes on

Highway 12. There are 73 businesses that are

discussions, and this is a very problem area,

we have two lakes right in our area and huge

especially when we get into summertime. We are --

numbers of traffic. We try to farm on Highway 12,

and we actually plan our farming to try -- we have

our machinery on the highway during the week just

I am very concerned about 25 more years,

because it is so unsafe to be out there on the

especially with people that have been told that this freeway is going to go through. They have

been held hostage since 1960. Now they are going

to hold everyone over on the Lauderdale Lake side

hostage as well. This is not fair to a community.

I think decisions should be made and they should

BROWN & JONES REPORTING, INC.

414-224-9533

SEWRPC PUBLIC MEETING, 03/26/2010

MS. BARBARA FISCHER: I accidentally

came across the notice for this meeting because as

a town official. I received the newsletter. Other

than that, we got no notification, and I'm really

concerned that there is not many people here. The

multijurisdictional committee was not notified.

everything comes through my office. They were

didn't notify the municipalities in Walworth

The other town officers were not notified because

notified because I happened to read this. It is a

newsletter I don't always open it up and read it.

County. At the least, something should have gone

out e-mail. It could have been posted. It could

have been added to websites. I am concerned that

executive director at Lutherdale Bible Camp, N7885

Thank you for explaining the

notification, but I guess I would just ask that --

how is it determined the amount of time given to

MR. JEFF BLUHM: Jeff Bluhm. I'm the

if this is the only public hearing, it was not

very well noticed. Thank you.

U.S. Highway 12.

I'm just really concerned that you

be made fairly to our community.

only reason our -- the person on the

10

involved between Elkhorn and Whitewater.

public meeting of our constituents, our bylaws

30 days in advance. So one week notice on a

public meeting just does not seem right.

indicate that I have to get the word out at least

This is important to get the public opinion here, and we need representation, and

I. of course, am in favor again of the

unfortunately many of us don't feel we are getting

a good representation here today because of the

short notice, so I don't know how you determine

the length of time needed to notify the public,

expansion of Highway 12 to Whitewater, the Red

we have been expressing our opinions. We have

signatures, petitions, we have data collected

There is great concern about Highway 12, the

indicating the amount of population in the area.

turning it into four lanes. So I am definitely

Line. I have attended all the other meetings, and

but it seems like a week is not enough time.

12

2 3 4

5 6 8

13

14 15 16

17

weekends.

18 19 20

21

25

24

22 23

1

2 3

4 5

6

8 q

10 11 12

17 18 19

20 21 22

23

24

25

BROWN & JONES REPORTING, INC. 414-224-9533

2 3

10

20 21 22

23

24

25

2

3

4

5

6

8

9 10

12

13

14

15

16

17

18

19

20

21

22

23

24

25

answer.

against that and strongly recommend that we stick to the original Red Line issue.

You know, if I can suggest instead offering into four lanes on Highway 12 as an

alternative instead of waiting till 2035 to put in BROWN & JONES REPORTING, INC.

414-224-9533

SEWRPC PUBLIC MEETING, 03/26/2010 the bypass. In the meantime, maybe that bypass

connection on A going up to Highway 12. You would lessen traffic on the current 12 and 67. There would be options for traffic on which way to go, and you could expand the Red Line at a future date all the way to Whitewater. But I'd just like to throw that out as a

Can you explain how much of Highway 12 would be turned into a four lane? Would it be all the way from Elkhorn up to Whitewater, or where is

SEWRPC REPRESENTATIVE: Again, that would be difficult to say because that would be question of when would something happen or what

could be continued out to Highway A with a

it going to determine how far the four lanes go?

consideration. It is not indicated in any of the

done by the Wisconsin Department of Transportation. They are the agency that is responsible for state highways. Regarding any

would happen, that's a question only they can

engineering and environmental impact studies. The

plan does recommend that ultimately it would be --

They would first need to do preliminary

ultimately be a four lane freeway

the preliminary plan does recommend that it would

2

3

4

5

6

8

9

10

11

12

13

14

15

16

17

18

19

20

21

22

23

24

25

2

3

4

5

8

9

10

11

12

13

14

15

16

17

18

19

20

21

22

23

24

25

8 9

10 11 12

13

14 15 16

17

18 19 20

21 22

23 24 25

2

8 10

11

12 13 14

17 18 19

15

20 21

22 23 24

25

2

1

It does acknowledge that it could be constructed in stages beginning as a two lane roadway. It could be constructed in stages as you identified. That would be something that the Wisconsin Department of Transportation would have to explore and determine whether they could do.

MR. BLUHM: Is this the definitive meeting on public opinion? This is it?

SEWRPC REPRESENTATIVE: Well, there was another public meeting several months ago, and we have had a number of people that have told us -and gave their comment then -- and they weren't going to be providing comments tonight because they feel they gave their comment then. I believe it was in August.

MR. BLUHM: Right at the County Fair time, right during the County Fair. That meeting. I was there

SEWRPC REPRESENTATIVE: Okay.

MR. BLUHM: But, again, the selection and timing of your meetings is just incredible.

SEWRPC REPRESENTATIVE: Are you finished with your comment?

BROWN & JONES REPORTING, INC.

SEWRPC PUBLIC MEETING, 03/26/2010

MR RIJIHM · Yes

SEWRPC REPRESENTATIVE: Thank you. I just want to note in regard to we have been criticized a number of ways. When we announce the meeting 30 days in advance or three weeks in advance, people will say that's too far in advance. I forgot about it before it came up, and generally people have told us to make it a week or two weeks, somewhere in that range, but we hear the comment about 30 days, and that can be considered.

MR. RICK CALLAWAY: I'm in favor of the Red Line Route. That's what I'll be speaking about. The first thing I would like to address is the data on page five of the thing you sent out. In here it says that eight residential units would be involved by going to the four lane route. That is terribly inaccurate. I think that Ms. Baker pointed out that there are far more houses on that route than this would indicate, and a lot of them are very, very close to the road.

The second thing you say is there is only one business that would be affected. You are going to have at least three or four of them at the Sterlingworth Curve (phonetic), including the

BROWN & JONES REPORTING, INC.

bed and breakfast, the marina and the golf course. All three of those businesses will be affected.

Then you say there would only be 66 agricultural acres that would be taken away because of the four lane highway.

We have the Smith and Baker family sitting behind me. Their farms would be destroyed by doing this, and there is at least 250 acres involved there. So already you have broken that 66-acre thing.

North of La Grange Road going all the way to Whitewater is primarily agricultural. It is very hilly and you are doubling the width of the roads, and that acreage obviously is just not -- has not been included in this. And then you've got the Smith and the Baker farms. Their houses are right off the road, and they will have a terrible time. They have to be replaced. Your alternative is to go across the street, and there you have a historical Lauderdale house, so your options down there are not good.

When I first came to the area, I asked what we could do about the problems at the corner of J and 20. This was over 15 years ago. There were no stop signs there. There was nothing, so I

> BROWN & JONES REPORTING, INC. 414-224-9533

SEWRPC PUBLIC MEETING, 03/26/2010

16

was told to call the DOT which I did. At first I had them on the phone. They told me that until something more of serious happened there, there would be no changes. Within a year a little girl was killed at that intersection.

The other thing that it says in your document here is that if you have expressways, the chances are that you'll have 50 percent less accidents. To me that is terribly important. Thank you for your time.

MS. BARBARA MAJKRZAK. I'm Barb Majkrzak. I'm a full-time resident of -- I live in the Pebble Beach Subdivision. I'm also the president of our homeowner's association, and we found out about this in August, and I just wanted to come and say that the homeowners that live there, we are not all vacation homes, and we are against widening Route 12 to four lanes.

I'm concerned primarily about the environmental issues. You know, Dakte (phonetic) Bay is close to Highway 12. With the amount of plowing and salt that is done now in the winters. making Route 12 four lanes makes it that much closer then to our lakes, which then we would need to be concerned about runoff from salt getting

into our lake systems, and environmentally, that is not a good issue.

 $\label{eq:weak_problem} \mbox{We think that you should stay with the} $$\operatorname{Red Line Route.}$ Thank you.$ 

MR. GERALD (JERRY) PETERSEN: I'm Jerry Petersen. I live on Lauderdale Lakes, and I'm also the president of the Kettle Moraine Land Trust. I was at the hearing last fall, and the only thing I want to stress is look at the comments that was submitted last fall. The attendance was of a greater magnitude than you have today, and there were lots of oral comments and written comments, and I assume that that has equal standing to comments made today.

I share concerns of a couple prior speakers with respect to the failure of the comparison of apples to apples. It is apples to oranges in terms of numbers of businesses, numbers of homes, numbers of acres.

One of the things that concern me on the highway expansion route is you can consider minor deviations on the platted Red Line. There was one deviation in Whitewater to take into account some environmental plan. There are some other deviations that can be taken into account, save a

BROWN & JONES REPORTING, INC. 414-224-9533

#### SEWRPC PUBLIC MEETING, 03/26/2010

dozen homes or more that had been built in the right-of-way since it was platted all those years ago. Those options aren't really available near the existing Highway 12, and I think that you need to take a very careful look at the environmental impact in Lauderdale and Pleasant Lake.

I think you need to be much more accurate in the number of homes and businesses that would be impacted on that route, and I'm pleased to see, at least the preliminary recommendation tonight, that you are honoring the 14 that was taken at that last meeting with a couple hundred people in attendance, and I think if you continue to talk to the community, you will see that that recommendation is really supportive -- supported by the large majority of Walworth County as well as more justified by a fairer comparison of the impact of the two groups. So  ${\tt I}$ hope you will stay with the recommendation of the Red Line, implemented in stages as you suggested, and get on with the commitment to the community of what is going to really happen.

The big frustration in our communities is this issue comes up and up and up, and you say we are going to do something but there is no -- we

BROWN & JONES REPORTING, INC. 414-224-9533

just finished all of our Smart Growth, and the Smart Growth says it is the Red Line Route, and now a couple months later the issue is up in the air again, which it is really not fair to the community to extend us on forever and forever and forever. Thank you for your time. (Proceedings concluded at 6:35 p.m.) 

BROWN & JONES REPORTING, INC. 414-224-9533

#### SEWRPC PUBLIC MEETING, 03/26/2010

STATE OF WISCONSIN )
) SS:

COUNTY OF MILWAUKEE )

Professional Reporter and Notary Public in and for the State of Wisconsin, do hereby certify that the above transcript of public comments was recorded by me on March 26, 2010, and reduced to writing under my personal direction.

I. KAREN I. HOWELL, a Registered

I further certify that I am not a relative or employee or attorney or counsel of any of the parties, or a relative or employee of such attorney or counsel, or financially interested directly or indirectly in this action.

In witness whereof I have hereunder set my hand and affixed my seal of office at Milwaukee, Wisconsin, this 1st day of April, 2010.

Notary Public
In and for the State of Wisconsin

My Commission Expires: June 27, 2011.



TO: Village of Walworth Plan Commission

FROM: RE: DATE:

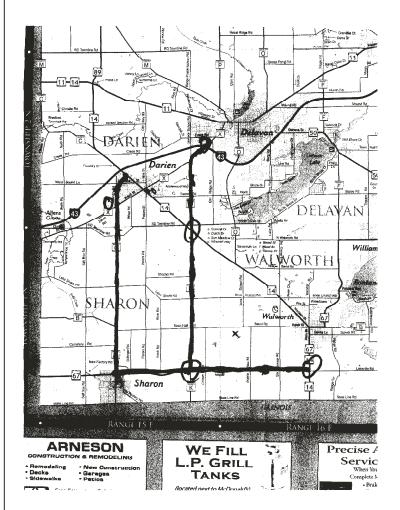
Value of Valenta 1 and Commission Gene Buchanan Alternative Route to Consider for Highway 14 Reconstruction Project February 5, 2010

My proposal involves relocating truck traffic and keeping our school children safe. Therefore, I propose you consider proposing that the Wisconsin DOT consider establishing a truck route to remove most large trucks from our local area towns. I ask that you have your firm draw up this option that we can submit as another alternative to the Wisconsin DOT.

Thus a south of Walworth

- I propose that a truck route starting at US 14 & 67 go west 4 miles to Highway K and back to US 14 at 14 & K intersection between Walworth and Darien. This could also be a truck route for North 67 by continuing on to County X and I-43 northeast of Darien and southwest of Delavan. This would add 5-6 miles to the route but would ultimately by-pass Walworth, Fontana, and Willams Bay.
- The Village of Darien is faced with a truck traffic problem in their village. Almost all of the truck traffic at the County X and US 14 intersection that involves turning is from the cold storage facility at County X and County C. Darien has proposed that Foundry Road be upgraded to come into Darien from the west into their industrial park and come to US 14 just eact of 143. County C could be used by all of the couthbound trucks using C south to Sharon and 67 East to 14. The Sharon Grade School is on the southeast corner south to Sharon and of East to 14. The Sharon Craus School is on the Southeast corner of the intersection, but almost no children cross the highway but go south and west. This is no closer than Highway 14 is to Darien Grade School except it has no turns. If that is a problem, probably then a by-pass could skirt to the north of Sharon where no residents are involved.

Enclosed is a map of the proposal route also you and not enclude the Highway of trustwrite which would minimize truck crypical for Walnoth Forting I hims Bay of think this should be a main news artered the not a back page correction Thanks I ten Buchason 275 2883



#### ORAL COMMENTS RECEIVED VIA COURT REPORTERS AT THE PUBLIC INFORMATIONAL MEETING AND HEARING

05:15

05:23 3

05:24 6

05:24

05:25

05:27

05:26 10

05:27 13

05:27 15

05:27 16

05:27 17

05:27 20

05:27 22

05:27 23

05:28 24

06:12 1

06:14

06:14 4

06:15 5

06:15

06:15 7

06:15 8

06:15

06:15 10

06:15 11

06:15 12

06:16 13

06:16 14

06:16 15

06:16 17

06:16 18

06:16 19

06:16 20

06:16 21

06:17 22

06:18 23

06:37 24

06:38 25

05:23 2

05:24 5

7

#### **BROWN & JONES REPORTING, INC.**

SOUTHEASTERN WISCONSIN REGIONAL PLANNING COMMISSION
WALWORTH COUNTY JURSIDICTIONAL HIGHWAY SYSTEM PLAN
RECORDED STATEMENTS

-----

Statement of Walworth County Residents, taken before ERICA PETERS, Registered Professional Reporter and Notary Public in and for the State of Wisconsin, at Elkhorn Area High School, 482 East Geneva Street. Elkhorn, Wisconsin, on 03/25/2010.

735 North Water Street, Suite M18 Milwaukee. WI 53202 (414) 224-9533 (800) 456 9524

## SOUTHEASTERN WISCONSIN PLANNING COMMISSION TRANSCRIPT OF PROCEEDINGS

MR. DAN SABLE: My concern is the

2

# possible bypass around the environmental area at Bluff Creek, southeast of Whitewater. In -- about 40 years ago, I believe it was, there was some talk about putting Highway 12 through and it was going to be going over the Bluff Creek area, which is a

about putting Highway 12 through and it was going to be going over the Bluff Creek area, which is a rather sensitive environmental area. There was a lot of public arousal to that and I'm not sure if that's what helped defeat the issue or not, but I hope that now consideration will be given to bypassing the Bluff Creek area as it is shown on

 $_{05:12}$  13 the map that I saw on The Whitewater Register, the  $_{05:12}$  14 front page today.

MR. GARY DEAN: My name is Gary Dean and I live on Highway 50 in the Town of Delavan, and the proposal is to widen Highway 50 between County Trunk F and Highway 67 to four lanes. There is four lanes going there from 67 to Lake Geneva, but we do feel by widening that area there, all it's going to do is hurry traffic to the hill in Lake Geneva and have them all stop, and we feel anytime that we can slow the traffic down, possibly giving them another route, I think it's better for the

BROWN & JONES REPORTING, INC. 414-224-9533

#### SOUTHEASTERN WISCONSIN PLANNING COMMISSION

township and better for the county.

MS. PATRICIA EHLEN: I actually just kind of -- my husband and I just wrote this up and you may just want to put -- just copy it right off of this:

"We would like to go on the record as being in favor of keeping the proposed U.S. 12 from Elkhorn to Whitewater through Sugar Creek Township on the mapped right-of-way. I have in my possession communication we have had with the Wisconsin Department of Transportation concerning this matter.

"Although we may sympathize with those who have purchased new homes on the mapped right-of-way, we feel strongly about not changing the direction of the highway. Any change south would result in the taking of our prime crop land and cut our farm in half. Our young son and his family depend on this farm for their livelihoods and the loss of any land would cause a great hardship on him.

 $\hbox{\ensuremath{\tt "When making your decisions, please take}} \\$  our concerns into consideration.  $\hbox{\ensuremath{\tt "}}$ 

BROWN & JONES REPORTING, INC. 414-224-9533

#### SOUTHEASTERN WISCONSIN PLANNING COMMISSION

MR. DOUGLAS K. BEHRENS: I know that the Highway 12 bypass has been proposed going back into the '60s. I think it's high time that we get on with the study and do the extension between Elkhorn and Whitewater and use the existing Highway 12 as just a residential/local traffic. The traffic count apparently warrants the work right now, and why are we going to wait until 2035 to do this? And it's my recommendation we get the study going immediately and get the expressway going immediately.

MR. TOM AMON: With the complete report you have here, I think it would be well if the advisory committee would consider prioritizing the order in which some of these systems would be turned over to local jurisdictions or have improvements on it. Even though there's politics and other government agencies that will be the decision-makers, it might be helpful if the advisory committee would prioritize in some kind of order.

 $\label{eq:MS.BARBARA CONVERSE:} \mbox{My concern is of}$  the corridor of U.S. 12, this red line corridor,

BROWN & JONES REPORTING, INC. 414-224-9533

05:12 1

05:12 3

05:12 4

05:12 5

05:12

05:12 8

05:12

05:12

05:12 11

05:12 12

05:14 16

05:15 18

05:15 19

05:15 20

05:15 21

05:15 22

05:15 23

05:15 24

05:15 25

2

7

06:39 1

06-39 2

06:39

06:39 5

06:39

06:39

06:39 q

06:39 11

06:39 12

06:40 15

06:40 16

06:40 17

06:40 18

06:41 19

06:41 20

06:42 21

06:42 22

06:43 23

06:43 24

06:43 25

06:43 1

06:43 2

06:43

06:43 5

06:43 6 7

06:43 8

06:43 9

07:14 10

07:14

07:15 12

07:15 13

07:16 14

07:16 15

07:16 16

07:16 17

07:16 18

07:16 19

07:16 20

07:16 21

07:16 22

07:16 23

07:16 24

07:16 25

06:40

10

13

07:16 1

07:16

07:17

07:17 5

07:17

07:17 8

07:17

07:17 10

07:17 11

07:17 12

07:17 13

07:35 14

07:35 15

07:36 16

07:36 18

07:40 19

07:40 20

21

22

23

24

25

2

3

4

5

8

9

10

11

12

13

14

15

16

17

18

19

20

21

22

23

24

25

2

4

a

from the edge of Whitewater to County O I believe previously, that road was reconstructed to eliminate going through some really hilly country to the three-lane road it is now as it goes through the state forest

My affiliation is with the Ice Age Trail Alliance. The national scenic trail crosses U.S. 12 about a mile west of County O. Why can't this red line, when it gets to County O, follow the roadbed of County O to the existing U.S. 12 and use that improved corridor all the way to the edge of Whitewater, thereby eliminating any environmental impact in that area? Rather than try to mow down some more of the Kettle Moraine State Forest in that area, which has already been gone through with a gas pipeline and has electrical lines going through it, let's try to preserve what state forest we have.

MR. RUSSELL HELWIG: I actually favor the extension of the freeway, the red line that everybody seems to be unanimously not in favor of. And my main concern as far as the connecting with the Ice Age Trail, it's a national scenic trail, and it also -- it crosses Highway 12 at the moment.

BROWN & JONES REPORTING, INC.

#### SOUTHEASTERN WISCONSIN PLANNING COMMISSION

and I'm concerned about -- make sure that there's safe crossing for that national scenic trail.

There's also a horse trail, snowmobile trail across the same spot, and I think that -anyway, we need a -- that needs to be considered down the line. I don't know whether this is the proper place for it or not, but I'd like to be sure that it's on the record, that they're aware of that

MR. NORMAN BRUMMEL: My comments were this, and I -- he said you could probably simplify it or add it up better than I can do, write about it. If the State needs an easement, I feel they should either buy it -- own it so there's no confusion in the future where that easement should be, and if they don't need it for 50 years, fine -lease it out to the farmers who've owned it forever, holding us hostage to, supposedly, an easement, which it was never used, for 50, 100 years. Doesn't make sense to make it a -- and if -- at one time, they probably could have bought this for \$600 an acre when they designed this easement. Today it would probably cost them \$6,000

BROWN & JONES REPORTING, INC. 414-224-9533

I do believe if they want that easement. they should pay for it, designate it, and be done with it. And leave -- and not hold the farmers or property holders hostage forever. I have no problem if they need the easement. I'm willing to give it up, but I don't think they should sit on it forever and let them hold us hostage to it.

Right as it stands. I can't do anything with that land because the town -- local government says there might be a road through there someday, so I can't do anything with it except farm it, which is wrong. Some of it is in an area where it should be developed, anytime, which I can't do.

MR. STEVE HETH: I would urge them to consider expanding the existing corridor because of cost and environmental impact in the headwaters of the Whitewater Creek or recreational area. (Meeting concluded at 8:00 p.m.)

BROWN & JONES REPORTING, INC.

#### SOUTHEASTERN WISCONSIN PLANNING COMMISSION

STATE OF WISCONSIN SS: COUNTY OF MILWAUKEE

I. ERICA PETERS. Registered Professional Reporter and Notary Public in and for the State of Wisconsin, do hereby certify that the above statements were recorded by me on 03/25/2010, and reduced to writing under my personal direction.

I further certify that I am not a relative or employee or attorney or counsel of any of the parties, or a relative or employee of such attorney or counsel, or financially interested directly or indirectly in this action.

In witness whereof I have hereunder set my hand and affixed my seal of office at Milwaukee. Wisconsin, this 1st day of April, 2010.

Notary Public
In and for the State of Wisconsin

My Commission Expires: September 15, 2013.

PUBLIC COMMENTS IN RE:

SOUTHEASTERN WISCONSTN REGIONAL

PLANNING COMMISSION OPEN HOUSE PUBLIC MEETING

ORIGINAL TRANSCRIPT

ON KRM DEVELOPMENT

PUBLIC COMMENTS, taken before

KIMBERLY C. WATTENBACH, Court Reporter and Notary Public in and for the State of Wisconsin, at Elkhorn Area High School, 482 East Geneva Street, Elkhorn, Wisconsin, on March 25, 2010, commencing at 4:30 p.m. and concluding at 6:45 p.m.

.....

735 North Water Street, Suite M185 Milwaukee, WI 53202 (414) 224-9533 (800) 456-9531

2

BROWN & JONES REPORTING, INC. 414-224-9533

TRANSCRIPT OF PROCEEDINGS:

2

3

5

6

7

9

10

11

12

13

14

15

16

17

18

19

20

21

22

23

24

25

05:15

05:15

05:15

05:15

05:15

05:15

05:16

05:16

05:16

05:16

05:16 05:16

05:16

05:16 05:16

05:22

05:33 05:33

06:17

06:17

06:17

06:17

06:18

06:18

06:18

06:18

06:18

06:18

06:18

06:18

12

13

15

16

17

18

19

20

21

22

23

24

25

MS. BRENDA DEAN: I agree with what southern Wisconsin is proposing as for Highway 50 that it should remain two lanes between Geneva National and Country Trunk F. The traffic on that section of highway is not such that it would require a four-lane highway. All that it's going to do is speed up the traffic, and no matter which way they go, they're going to hit a two-lane going into Geneva, two-lane going to Delavan. I think it would be a hazard and a great waste of taxpayers' money, so I think it should stay two-lane between those two parts. Added to that thought, I think in the inlet, their proposal to make that a four-lane is probably going to interfere with a lot of the businesses there, as well as lakefront property that's open to the public, and that perhaps they could look at that and make it somehow something with a twiddle going down the middle or a three-lane -- I don't know what's that's called -where there's a passing lane or a turn lane in the center that they might want to look at that. MR. DAVE DEWEY: I'm not Dave Dewey. I'm

the Town Chairman of Sugar Creek. I'd like to tell you what the township voted on at the township

BROWN & JONES REPORTING, INC.

level. The Town of Sugar Creek is in favor of 25:34 taking the 1967 Highway 12 extension line off the 2 jurisdictional highway map with no other options --05:34 3 with no alternatives planned other than to take the 05:34 line off. At the time that the extension should be 05:34 5 6 placed, it should be analyzed and DOT should decide 05:34 which direction they should go, but the original 05:34 line from 1967 most likely won't be the most 05:34 beneficial line in 2010. That's it. 05:34 9 10 11

MR. PATRICK HOFFMANN: My name is Patrick Hoffmann. I live in the Town of La Grange and I also work for the Town of La Grange. I think we are on the right track as far as evaluating both prospects with Highway 12 with widening the existing roadbed to accommodate the additional traffic going north and south. I still believe that we should keep in consideration the bypass to alleviate some of the truck traffic going through our community. There is a lot of travelers that use the 12 and 18 corridors to get to Madison as a shortcut. I think it would make a considerable difference and in the amount of traffic that is going up the existing corridor. I understand that we have to modify it and make some improvements, but I don't agree with putting in boulevards or

8

5

06 - 30

06:39

06:39

06 - 39

06:39

06:40

06:41

06:41

06:41

06:41

06:42

06:42

06:42

06:42

06:42

06:42

06:42

06:42

26:43

06:43

06:43

06:43

06:43

06:43

06:43

06:43

06:44

06:45

06 - 45

06:45

06:45

2

3

5

6

10

11

12

13

14

15

16

17

18

19

20

21 22

23

24

25

2

3

4

5

6

8

9

10

11

12

13

14

15

16

17

18

19

20

21

22

23

24

25

dividers on the existing roadbed because you're also talking more lanes you have to acquire to widen that road.

A four-lane would make sense with your shoulders, and the amount of footage that would be acquired from that would probably fit in most of the, you know, that stretch between the Highway 12 freeway and White Water without a lot of impact to utilities, farms, homes, so on, so forth. I guess my point is to -- to really evaluate everything that is up that stretch laying this road, you know, improving this existing road that -- I don't know if I'm using the right word or not. I'm messing up. I guess I did cover it as far as the existing roadhed

Going back to the extension, I'd hate to see that ever pulled off the table because I think that gives us the best opportunities for the future verses going a mile to a stop light and another mile to a stop light and another mile to a stop light and having bumper-to-bumper traffic. I think that gives us some flexibility to have that bypass put in whether it's a two-lane road to start off with, with your regular anterior streets coming off it with intersections. At least it gives you

BROWN & JONES REPORTING, INC. 414-224-9533

6

**76:20** 06:20 2 3 06:20 06:36 5 6 06:38 06:38 06:38 9 10 06:38 06:38 12 06:38 13 14 15 06:38 06:38 16 17 18 19 06:38 06:38 20 06:39 21 06:39 22 06:39 23 06:39 24

25

2

3

4

5

6

7

8

9

10

11

12

13

14

15

16

17

18

19

20

21

22

23

24

25

06:18

06:18

06:18

06:18

06:19

06-19

06-19

06:19

06:19

06-19

06:19

06:19

06:19

06:19

06:19

06:20

06:20

06:20

06:20

06:20

something to improve on as needed, where the existing Highway 12, you're limited to just your four lanes and putting all more stop-and-go lights, but I hope that covers everything.

MS. BARBARA J. SCHINKE: I live on Highway A about five and a half miles west of Elkhorn and the Highway 12 freeway that they're talking about. It's going to go directly through our farm, and there will be an interchange at the corner of H and A, which is it about 1/8 of a mile from our farm. Our farm has been in the family for four generations and has been farmed. We feel it's very important to us that the highway does not go through our farm or the farmland around us. From Elkhorn to White Water and to La Grange Township, it's prime farmland, and we're very concerned. We want to preserve our farmland, and we feel that there should be some other way that traffic can b controlled or the routing changed to some route that wouldn't go directly through out of my family's farm that lays around us. There are several other farmers next to us that feel the exact same way. We have been fighting this for years, and we would like to know when a decision will be made because it's just leaving you kind of

BROWN & JONES REPORTING, INC. 414-224-9533

wondering what is going to happen next and what you should do with your land or buildings or anything else as far as improvements, and I just feel that it's very important that it does not affect the area around us or through La Grange Township.

Sugar Creek and La Grange Township is going to be affected by it.

MS. MARILYN LESTER: Many of us here tonight listening to this are very upset about the inaccuracies of information that's being presented as fact, and that there are local groups representing other information to the other jurisdictions that apparently SEWERPC and so the layers of bureaucracy concerning this issue are --I don't know how would you say it. It's so complicated and convoluted that it's obvious that nothing is going to happen. It's an example of government, you know, the fighting for jurisdiction instead of getting down to the real issues and having straight, accurate information and which they're basically making the decision and then getting on with it. I would also put in the record here I fully support an alternative recommendation that could be done in a short term, which would be the thin red line route from Elkhorn County Road A

BROWN & JONES REPORTING, INC. 414-224-9533

and then from there north to where it joins with -what road is this -- 12 into, not 12. That's
whatever this road is. This is 20 I think. 20
going into White Water as a way to alleviate the
worst traffic jams which are occurring right at
County Road A and 12 and that all of that through
traffic would bypass that intersection, and yet, it
would not interfere with land areas if Route 12 is

extended to four lanes, if it's widened to four

lanes between Lauderdale and Pleasant Lakes.

I am supporting as a third alternative, it's what I'm meaning by this, for the immediate future, which is to extend the freeway from Elkhorn to Country Road A and then north on the H Road up to Route 20 into White Water, which then is bypassing the Lauderdale Lakes' and Pleasant Lake's sensitive area.

(Proceedings concluded at 6:45 p.m.)

BROWN & JONES REPORTING, INC. 414-224-9533

A-11

STATE OF WISCONSIN ) SS: I, KIMBERLY C. WATTENBACH, a Notary Public in and for the State of Wisconsin, do hereby certify that the above statements were recorded by me on March 25, 2010, and reduced to writing under my personal In witness whereof I have hereunder set  $\ensuremath{\mathsf{my}}$  hand and affixed  $\ensuremath{\mathsf{my}}$  seal of office at Milwaukee, Wisconsin, this 25th day of March, 2010. My Commission Expires: December 16, 2013. 

#### Appendix A-3

PETITION AND OTHER MATERIALS RECEIVED DURING THE PUBLIC INFORMATIONAL MEETING AND HEARING ON THE PRELIMINARY RECOMMENDED YEAR 2035 WALWORTH COUNTY JURISDICTIONAL HIGHWAY SYSTEM PLAN FROM GROUP OF CITIZENS OPPOSED TO THE ALTERNATIVE TO WIDEN THE EXISTING ROUTE OF USH 12 BETWEEN THE CITIES OF ELKHORN AND WHITEWATER

March 25, 2010

Sourtheastern Wisconsin Regional Planning Commission Attn: Mr. Kenneth Yunker, Executive Director

Please accept the following items to be placed on record for this meeting being held in Elkhorn, WI today.

940 signatures against the widening of US Highway 12 between Elkhorn and Whitewater, WI

Businesses, churches and living facilities directly involved with a change to Hwy 12 between Elkhorn and Whitewater

A count of 1583 homes involved with a change to the present Hwy 12 - Elkhorn to Whitewater July 29, 09

A letter of many concerns why US Hwy 12 between Elkhorn and Whitewater should not be widened

Questions for the March 25 meeting of the Southeasten Wisconsin Regional Planning

- 1. It is our understanding that the only option accepted by the Walworth County Regional Jurisdictional Highway planning committee and the townships, at their individual acceptance meetings for the 2035 plan, was to continue with the Red Line option of the continuation of freeway Highway 12 on the west side of Lauderdale Lakes as the only option. This is the only option in the printed Walworth County Plan. Why is the option of widening Highway 12 even being
- 2. It seems that survey that is included in the report is very incomplete. It does not address all the utilities that have to be moved and environmental issues except for on the extension of the freeway. How many homes other than those in the subdivision between Elkhorn and Hwy H, where a by pass could be planned, are involved?



#### **UPDATE 11/04/09**

Promoters of the Red Line Route US Hwv 12 (PRLR)

The following is a listing of key events regarding the Red Line Route since some citizens of Walworth County became involved during the summer of 2009. This list will be maintained as long as it is useful for keeping members of PRLR informed with the progress toward construction of the Hwy 12 by-pass. If you know someone who wants to be on the email list, please send the name and email address to cbal@balestrierigroup.com

Events are listed with the latest event first. 11/04/09 PRLR members attended a Walco Jurisdictional Hwy Planning Committee (WJHPC). This group is under the guidance of the Public Works Dept of Walco. The analysis and recommendations come mostly from SEWRPC (pronounced sewerpac, SouthEastWisconsinPlanningCommission). WJHPC is the group which, with input from some Town of Sugar Creek residents, had SEWRPC study the comparison analysis of constructing the Red Line Route vs. widening Hwy 12. That study is what came to our attention and caused us to express our disagreement with the entire concept of widening Hwy 12 and supporting the Red Line Route. Anyway SEWRPC presented all their recommendations to the Planning Committee and after a few brief discussions, voted to accept the Concept (Chapter III) and Application (Chapter IV) which encompasses all known and potential changes to roads in Walco. The portion that impacts Hwy 12 looks promising. Only the Red Line Route is should as a means of taking care of increasing traffic on 12. A map showing all Walco roads to be widened to accept more traffic did not show the current path of Hwy 12 as one of these roads. The next step is a public awareness meeting to be held in December. We will let you know as soon as we know. We are expected to show up en mass, that means a lot of us. We will be able to express our promotion the Red Line Route in one of three ways. Sign up at the meeting and be a speaker; come to the meeting and submit a statement of support in writing; or write a letter of support to Cindy and we will make these part of our oral presentation and part of the meeting minutes. This is the big



one. We need lots of bodies participating. More details when we announce the

10/22/09 PRLR members attended a Walco Hwy. Safety Commission meeting held at the media room of the Sheriff's office at 9:00 AM. This meeting was noticed in the Elkhorn Independent so members attended. It turns out that this commission put the subject on the agenda simply to update its membership. The chairman, Scott McClory stated that the Commission had no jurisdiction over the matter and would not be taking a position. When given the opportunity to speak, Peter Van Kampen stated the purpose of the PRLR and asked that since Safety was the key to the whole issue of Hwy 12 we would like his Commission to Take a Position on the matter. He agreed the Commission could do this after a presentation by the PRLR and full discussion of his membership. Actual membership at this meeting was less than the required quorum due to furloughs and flu. Others spoke in favor of the Red Line. PRLR will be making a presentation at the next Commission Mtg Scheduled for Jan. 28 2010.

PRLR representatives attended the WalCo Public Works 09/14/09 Committee mtg. A letter, (see 09/02/09 below) from PRLR was added to the minutes and a Recommended Resolution from PRLR was handed out and read to the Committee (see PDF Recomi olution). Committee Chairman, Jim Van Dreser, stated that we would be notified and welcomed back to a later meeting to express in detail the reasons we are promoting the County's support of urging the DOT to begin preliminary studies and include in long term planning the construction of the by-pass

09/12/09 Lauderdale Lakes Lake Management District discusses the Hwy by-pass issue and agrees to support the group identified as PRLP. A resolution will be drafted for next month's meeting and presented to the board for a vote.

09/02/09 Cindy and Ken Balestrieri send a letter to WalCo supervisor David Weber that includes the following highlights:

Urged rejection of all consideration of widening Hwy 12 in its current location instead of building the by-pass on the Red Line Route



- Stated that 879 signatures had been collected on a petition to pursue only the Red Line Route and more were being added daily
- Stated that following a presentation to the Town of LaGrange it's Board voted unanimously in support of its citizens by passing a motion in favor of the Red Line Route
- Stated that following a presentation to the WalCo Jurisdictional Hwy Planning Committee, it voted 14-5 in favor of continuing with DOT's original plan to build the by-pass along the Red Line Route.
- Stated that traffic counts on existing Hwy 12 are approaching capacity and urging that preliminary engineering and environmental impact studies are included in the DOT priority list. (See PDF 9/02 Letter)

Smart Growth Meeting at Town of LaGrange Hall: During a review of all Smart Growth Elements by representatives of SEWRP and WalCo, several citizens encouraged the Town Board to take this opportunity to urge the County to make the construction of by-pass Hwy 12 a priority element of its Smart Growth input to the State. No formal action was taken by the Town Board.

08/13/09 Jurisdictional Hwy Planning Committee Meeting: A packed house of PRLR citizens were given the opportunity to speak and make visual presentations against any widening of Hwy 12 and in favor of the Red Line Route. Following all discussions the Committee including Supervisor and County Chairman, Nancy Russell, voted 14-5 in favor of pursuing only the Red Line Route. Minutes when available at:

www.sewrpc.org/commission/committees/detail.asp?ID=24

08/10/09 Monthly Town Meeting Town of LaGrange:

A standing room only group of citizens attended the meeting. During the report by the Town's Planning and Zoning Committee citizens were allowed input. PRLR members presented a visual presentation of reasons the Red Line Route should be the only considered route for Hwy 12. After much input the Town Chairman, Frank Taylor asked if anyone present disagreed with the positions stated up to that point. No one dissented. The board then rewrote the Planning & Zoning's motion to advocate the plan for the Red Line Route and oppose the



expansion of Hwy 12 in its current location and passed the motion unanimously. Minutes when available at www.lagrangetalkofthetown.com

08/04/09 LaGrange Planning and Zoning Mtg. at Town Hall:
Many concerned citizens turned up at this meeting after having heard and seen minutes of the July Jurisdictional Hwy. Planning Committee. These minutes showed that serious consideration was being given to widening Hwy 12 in its current location rather than follow the original(1960's) route indicated on the SEWPC map with a Red Line from the end of the Hwy 12 4 lane at the north end of Elkhorn to the new Whitewater by-pass. The citizens spoke out against any widening of HWY 12 in its current location and spoke in favor of the Red Line Route. The P & Z committee voted to recommend to the Town retention of the Red Line option but took no position against the option of widening Hwy 12 in its current location

#### PRELIMINARY RECOMMENDED JURISDICTIONAL HIGHWAY SYSTEM PLAN FOR WALWORTH COUNTY



NEWSLETTER

At the request of Walworth County, the Southeastern Wisconsin Regional Planning Commission (SEWRPC) is preparing a new jurisdictional highway system plan for Walworth County. This newsletter summarizes the development of the preliminary recommended year 2035 Walworth County jurisdictional highway system plan that is now available for public comment.

plan that is now available for public comment.

The new plan is an update to the Walworth County jurisdictional highway system plan that was originally adopted by the Walworth County Board of Supervisors on April 19, 1973, and later amended on four other occasions. The jurisdictional highway system plan revolved as a review and reevaluation, and recommendations as to which level and agency of government—state, county, or local—should have jurisdictional responsibility for each segment of atterial street and highway in Walworth County, and identifies which changes in jurisdictional responsibility, or jurisdictional transfers, that are necessary to implement the plan. The new jurisdictional highway system plan also constitutes a refinement and amendment of functional improvements—new atterial facilities and widening of existing facilities—recommended intentional improvements—new atterial facilities and widening of existing facilities—recommended and Walworth County under the year 2035 regional transportation plan, as adopted by SEWRPC on June 21, 2006, and is a functional, as well as jurisdictional, arterial street and highway system plan for Walworth County tyrisdictional highway system plan is intended to help Walworth County.

- Cope with the growing traffic demands within the County;
- Adjust the existing jurisdictional highway systems to changes in land use development along their alignment;
- Maintain an integrated county trunk highway em within the County;
- Adjust the existing jurisdictional highway system to better serve the major changes in traffic patterns taking place within the County;
- Achieve an equitable distribution of arterial street and highway development and maintenance costs and revenues among the various levels and agencies of government

#### WALWORTH COUNTY JURISDICTIONAL

The preparation of a new jurisdictional plan was guided by a 32-member advisory committee including Federal, State, County, and cocal officials. The Walworth County, Jurisdictional Highway Planning Committee includes representation from each of the 28 cities, alliages, and towns in the County, the County itself, as well as from the Federal and State levels.

| Crawford, Shane<br>Chairman | Deputy County Administrator – Central Services, Department of Public Works, Walworth County |
|-----------------------------|---|
| Vunker Kenneth P            | Executive Director, Southeastern  |
|                             |   |
| Abali Jasanh                | Wisconsin Regional Planning CommissionChairman, Town of Walworth                            |
| Abell, Joseph               | Superintendent, Department of   |
| Brandemueni, iom            |   |
|                             | Public Works, Village of Mukwonago  |
|                             | City Manager, City of Whitewater  |
|                             | Chairperson, Town of Delavan  |
|                             | Chairman, Town of Sugar Creek   |
|                             | President, Village of Sharon  |
| Etten, Evelyn               | President, Village of Darien  |
| Fero. Ron                   | Chairman, Town of Whitewater  |
|                             | President, Village of Genoa City  |
|                             | Highway Supervisor, Town of LaGrange  |
|                             | Director, Southeast Region,   |
| Joillabil, Dewaylle J       | Wisconsin Department Of Transportation  |
| Iordan Dennie               | Administrator, City of Lake Geneva  |
|                             |   |
|                             | Chairman, Town of Geneva  |
|                             | President. Village of East Trov   |
|                             |   |
|                             | Chairman, Town of Darien  |
|                             | Chairman, Town of Lyons   |
|                             | Planning and Program Development  |
|                             | Engineer, Program Development Engineer,   |
|                             | Federal Highway Administration,   |
|                             | U.S. Department of Transportation   |
| Mehring, Jerry              | Superintendent, Department of   |
|                             | Public Works, Village Williams Bay  |
|                             | Chairman, Town of Bloomfield  |
|                             | Chairman, Town of Richmond  |
| Schiffleger, Bruno E        | Citizen, Town of Lafayette  |
| Simons, Jim C               |   |
| Stoesser, John              | Chairman, Town of East Troy   |
| Tanson Samuel F             | Administrator, City of Elkhorn  |
| Van Dreser Jim              |   |
|                             | Public Works Committee  |
| Vander Veen Edward          | Chairman, Town of Sharon  |
|                             | President, Village of Walworth  |
|                             | Director, Department of Public Works,   |
| vvenuori, mark E            | City of Delayan   |
| W-M I                       | Superintendent Highway Department   |
|                             |   |

#### WISCONSIN STATUTES GOVERNING JURISDICTIONAL TRANSFERS

Visconsin Statutes identify the requirements for the jurisdictional transfer of streets and highways in the State of Wiscor ictional transfer process identified in the Wisconsin Statutes generally requires the following:

Jurisdictional transfers between the Wisconsin Department of Transportation and a county requires the approval of both the Wisconsin Department of Transportation and the county board;

Jurisdictional transfers between the Wisconsin Department of Transportation and a city, village and/or town requires of both the Wisconsin Department of Transportation and the governing body of any affected cities, villages, and/or tow Jurisdictional transfers between the county and a city, village, and/or town requires the approval of the county board, the governing body of any affected cities, villages, and/or towns, and the Wisconsin Department of Transportation.

eption where the above jurisdictional transfer process need not be followed is as follows

A city or village may, by resolution, remove from the county trunk highway system that portion of a county trunk highway which is situated wholly within the city or village municipal boundaries.

#### RECOMMENDED FUNCTIONAL IMPROVEMENTS UNDER THE YEAR 2035 WALWORTH COUNTY JURISDICTIONAL HIGHWAY SYSTEM PLAN

2035 WALWORTH COUNTY JURISDICTIONAL HIGHWAY SYSTEM PLAN

The preparation of an areawide plan for the physical development of the total transportation system must necessarily precede
any assignment of jurisdictional responsibility. A plan for the physical improvement of the transportation system is required to
identify the existing arterial street and highway system, determine its existing deficiencies, and recommend specific additions
and improvements required to serve existing and forecast raffic demands. The year 2035 regional transportation system plan
contains recommendations of physical, or functional, improvements to the arterial street and highway system in Walworth
County. The design year 2035 regional transportation plan was considered and approved by the Walworth County
Jurisdictional Highway Planning Committee as part of the preparation of the year 2035 regional transportation plan. During
the preparation of the year 2035 regional transportation plan, the Walworth County Jurisdictional Highway system planning effort specific functional improvement recommendations made in
the year 2035 regional transportation plan, See page 4 of the newsletter for a summary of the analysis of alternatives
considered for planned improvements to USH 12 between the Cities of Elikhorn and Whitewater.]

Map 1 shows the recommended functional improvements under the year 2035 Walworth County jurisdictional highway system plan, as approved by the Walworth County jurisdictional Highway Planning Committee, and includes changes discussed and agreed upon by the Committee to the functional improvements recommended in the year 2035 regional transportation system plan in Walworth County. Of the total 485 milles of planned arterial system in Walworth County, a total of 450 miles will require only preservation, or resurfacing and reconstruction; eight miles will require improvement, or widening to provide additional traffic lanes; and 27 miles consist of new facilities.

#### DEVELOPMENT OF THE WALWORTH COUNTY JURISDICTIONAL HIGHWAY SYSTEM PLAN

After a functional transportation plan has been prepared, it becomes necessary, as the first step towards implementation, to specify the governmental level and until—state, county, or local—which should have responsibility for constructing maintaining, and operating each of the existing and proposed facilities that comptets the street and highway system. That is, the functional highway plan must be converted to a jurisdictional plan. It thus becomes necessary to develop a set of criteria which may be used as a basts for the assignment of jurisdictional responsibility for the various facilities comprising the arterial street and highway system in Walworth County.

#### Jurisdictional Classification Criteria

Jurisaticational cuassification Criteria

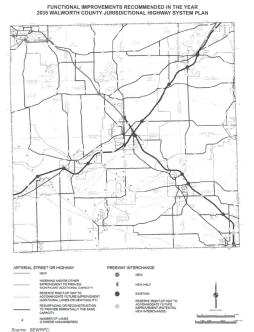
Jurisdictional classification criteria are intended to provide an objective and rational basis for the assignment of jurisdictional responsibility for various segments of the existing and proposed arterial street and highway system to the various government levels concerned.

All segments of the arterial street and highway system in Walworth County are proposed to be classified into one of three categories: state trunk; county trunk; and local trunk. The criteria to guide this classification include:

• Trips served – the average trip length on each segment of the planned arterial street and highway system.

- · Land uses served the areawide significance of land uses connected and served by the planned arterial street and highway system, and
- Operational characteristics system continuity, facility spacing, traffic volumes, traffic mobility, and land access.

Map 1



In general, state trunk arterials should serve routes of statewide and regionwide importance within the urban or rural areas of the county. These state trunk arterials are intended to connect land uses of statewide and regionwide significance and provide the highest level of traffic mobility, that is, the highest speeds and lowest degree of land access service. These state trunk arterials should have regional or interregional system continuity. These state trunk arterials should serve the longest trips made in Walworth County and other counties.

#### USH 12 IMPROVEMENT BETWEEN CITIES OF ELKHORN AND WHITEWATER

One of the functional improvement issues that the Commission staff and Advisory Committee analyzed and considered was the improvement and widening of the existing route of USH 12 foo four traffic lanes between the Cities of Elkhorn and Whitewater as an alternative to the extension of the USH 12 freeway between the Cities of Elkhorn and Whitewater as a currently recommended in the year 2035 regional transportation plan. This recommendation is not new, as this extension of the USH 12 freeway was recommended in State and regional plans in the mid-1960's, and in the original Walworth Courty jurisdictional highway system plan adopted in 1973. In 1967, a portion of the right-of-way for the planned extension of the USH 12 freeway was officially mapped by the Wisconsin Department of Transportation between the terminus of the USH 12 freeway in the City of Elkhorn and a point about one-half mile east of CTHO.

Reconstruction and widening to four traffic lanes of the existing route of USH 12 between the terminus of the USH 12 freeway in the City of Elikhorn and a point north of CTHA would potentially be needed in the <u>short term</u> as the current average weekday traffic volumes on this segment of USH 12 are approaching the design capacity of the existing two lane facility. For the remainder of USH 12 to the City of Whitewater, reconstruction and widening to four traffic lanes would potentially be needed in the long term (20 to 30 years in the future) as the forecast long term future average weekday traffic volumes are expected to approach or exceed the design capacity of the existing two lane facility.

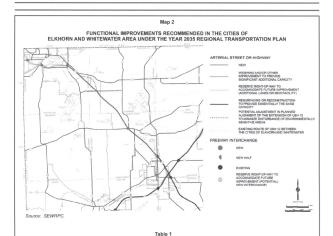
The long-planned and officially mapped alignment of the USH 12 freeway extension is shown on Map 2. Between Kettle Moraine Drive and a point north of Bluff Creek, the long-planned alignment for USH 12 may be adjusted to avoid the particularly sensitive environmental areas within the Kettle Moraine State Forest knows as the Bluff Creek Fers and Bluff Creek Woods. The planned facility could be implemented in stages, with the construction of a two traffic lane rural cross-section and acquisition of right-of-way to accommodate a divided four traffic lane fereway to be constructed at a later date.

An alternative to the extension of the long-planned USH 12 freeway is the reconstruction and widening of the existing route of USH 12 from two to four traffic lanes as a surface anterial front as a freeway) maintaining at grade intersections between the current terminus of the USH 12 freeway and CTH P. This facility would be constructed as a four-lane divided facility. However, the roadway could be reconstructed as an undivided four traffic lane facility in some locations to avoid disturbance to existing development along USH 12. Deepending on the location, speed limits on this reconstructed and widened existing USH 12 could range from 45 to 55 miles perhour.

Table 1 compares the disruptions to residences and businesses, environmentally sensitive areas, and prime agricultural lands, and the estimated project costs attendant to the alternative of the long planned freeway extension with that of maintaining the existing surface arterial route of USH 12 and widening it from two to four traffic lanes. Widening existing USH 12 can lanes has an estimated construction cost which is approximately 19 percent more than the cost of constructing the initial two lanes of the fereway extension. However, the completion to a freeway on new alignment would entail atotal cost of approximately 82 percent more than that of widening on existing USH 12. The disruptions that would be attendant to yidening existing USH 12 are less than that of widening on existing USH 17. The disruptions that would be attendant to yidening existing USH 13 are less than that of widening be a Safer, more afficient existing value of the properties of the safer of t

In addition, the completion of USH 12 as a freeway through Walworth County and its extension through Jefferson County and into Dane County to Madison, Wisconsin, along the southerly extension to IH 90 in Illinois, has long been recognized as providing an important facility to serve travel not orly within Walworth County, but within northeastern Illinois and southern Wisconsin. Improvement of USH 12 remains on long-range transportation plans of agencies responsible for developing such plans, as well as agencies responsible for plan implementation outside of the Southeastern Wisconsin Region in both Illinois and Wisconsin. Thus, it may be concluded that there is continued interest on the part of concerned planning agencies in providing an improved USH 12 extending from the Chicago area to Madison, although perhaps not improved to freeway standards.

The Walworth County Jurisdictional Highway Planning Committee on a 14 to five vote recommended that the Walworth The seminant sourny sursactional Highway Planning Committee on a 14 to five vote recommended that the Walworth County jurisdictional highway system plan continue to recommend the long planned extension of the USH 12 freeway between the Cities of Eikhorn and Whitewater. In addition, the Committee recommended that WisbOT conduct as soon as possible the necessary preliminary engineering and environmental impact soudy of the USH 12 cornidor between the Cities of Eikhorn and Whitewater. During preliminary engineering and environmental impact soudy of improvements to the USH 12 cornidor, WisDOT would likely consider a number of alternative improvements, including the two alternative improvements analyzed and considered during the Walworth County jurisdictional highway system planning effort, and a do-nothing alternative.



COMPARISON OF USH 12 ALTERNATIVES BETWEEN THE USH 12 AND STH 67 INTERCHANGE AND CTH P

|   | USH 12 Alternatives |                                       |   |  |
|---|---------------------|---------------------------------------|---|--|
| Evaluation Measures                       | Long-Planned Fr     | eeway Extension*                      | Existing USH 12<br>Surface Arterial Widened<br>to Provide Four Traffic Lanes <sup>a</sup> |  |
| Disruptions                               |                     |                                       |   |  |
| Right-of-Way Acquisition                  |                     |                                       | 2   |  |
| Residential Units                         |                     | 40                                    | 11~ }   |  |
| Businesses                                |                     | 1                                     | 84- /   |  |
| Institutional Buildings                   |                     | -                                     | 1 ~   |  |
| Acres                                     | 4                   | 91                                    | 66  |  |
| Primary Environmental Corridors (acres)   |                     | 44                                    | 21  |  |
| Secondary Environmental Corridors (acres) |                     | 5                                     | >1  |  |
| Isolated Natural Resource Area (acres)    |                     | 15                                    |   |  |
| Wetlands (acres)                          |                     | 19                                    | 6   |  |
| Prime Agricultural Land (acres)           | 2                   | 91                                    | 34  |  |
|   | Initial Two-Traffic |                                       |   |  |
|   | Lane Arterial       | Ultimate Four-Traffic                 |   |  |
| Capital Costs (2008 Dollars)              | without Grade       | Lane Freeway with<br>Grade Separation | Four-Traffic Lane<br>Surface Arterial   |  |
|   | separation          |                                       |   |  |
| Construction                              | \$37,200,000        | \$100,000,000                         | \$55,000,000  |  |
| Right-of-Way                              | \$16,700,000        | \$16,700,000                          | \$9,200,000   |  |
| Total                                     | \$53,900,000*       | \$116,700,000°                        | \$64,200,000  |  |

shown on Map 2 has been refined from Kettle Moraine Drive to a point north of Buff Creek to minimiz In have been designated as natural areas of stetlewide or greater significance, equatic areas of state with Buff Creek. Buff Creek is a Class I trout stream with high-quality springs and associated calci ent the other order for the contended repoles.

Source: SEWRPC

#### Table 2

COMPARISON OF WALWORTH COUNTY STREET AND HIGHWAY MILEAGE UNDER EXISTING YEAR 2005 CONDITIONS AND UNDER THE PRELIMINARY RECOMMENDED YEAR 2035 WALWORTH COUNTY JURISDICTIONAL HIGHWAY SYSTEM

|      | State*   | County   |             | Local |          | Total              |       |          |                    |       |
|------|----------|----------|-------------|-------|----------|--------------------|-------|----------|--------------------|-------|
| Year | Arterial | Arterial | Nonarterial | Total | Arterial | Nonarterial        | Total | Arterial | Nonarterial        | Total |
| 2005 | 213      | 168      | 25          | 193   | 78       | 1,023              | 1,101 | 459      | 1,048              | 1,507 |
| 2035 | 211      | 190      | 0           | 190   | 84       | 1,047 <sup>6</sup> | 1,131 | 485      | 1,047 <sup>b</sup> | 1,532 |

tate. United States. State Trunk and connecting highways under state jurisdiction

County trunk arterials should include all those routes which are intended to serve land uses of countywide importance and provide an intermediate level of traffic mobility, an intermediate level of land access service, and intercommunity system continuity. These county trunk arterials should in particular serve travel between the communities of Walworth County.

Local trunk arterials should include all those routes within the county which are intended to provide the lowest level of arterial traffic mobility, the highest degree of arterial land access service, and intracommunity system continuity. These local trunk arterials are intended to serve predominately travel within the communities of Walworth County.

Application of Jurisdictional Classification Criteria

The application of criteria for the jurisdictional classification required analysis of trip lengths to be served by each segment of the total arterial street and highway system, an inventory of existing and proposed land uses to be served by each segment of the arterial street and highway system, and the analysis of the operational characteristics, including traffic volume, of the arterial facilities. This procedure involved four major steps:

- The classification of each arterial facility in terms of trip service criteria,
- · The classification of each arterial facility in terms of the land use criteria,
- . The classification of each arterial facility in terms of forecast year 2035 average weekday traffic volumes, and
- · The combining and refinement of these three sets of jurisdictional classification criteria and the application of the remaining operation characteristics criteria, including system continuity and facility spacing.

This resulted in a preliminary recommended year 2035 Washington County jurisdictional highway system plan which was presented to the Washington County Jurisdictional Highway Planning Committee for their review and consideration. The Committee approved the preliminary recommended year 2035 Walworth County jurisdictional highway system plan that is being presented to the public for its review and comment.

Preliminary Recommended Year 2035 Walworth County Jurisdictional Highway System Plan
The preliminary recommended year 2035 Walworth County Jurisdictional Highway System plan, as approved by the Walworth
County Jurisdictional Highway Planning Committee, is shown on the Map 3. Map 4 shows the changes in Jurisdictional
responsibility that would need to occur to implement the preliminary recommended jurisdictional highway system plan over
the next 25 years. Table 2 provides a comparison of the arterial and nonarterial street and highway mileage in Walworth County
under existing year 2005 conditions and under the preliminary recommended year 2035 Walworth County jurisdictional
highway system plan.

#### NEXT STEPS

INCLUDED INCLUDED IN THE PROPRIES OF THE PROPR

#### PRELIMINARY YEAR 2035 WALWORTH COUNTY JURISDICTIONAL HIGHWAY SYSTEM PLAN



CHANGES IN JURISDICTIONAL RESPONSIBILITY UNDER THE PRELIMINARY RECOMMENDED YEAR 2035 WALWORTH COUNTY JURISDICTIONAL HIGHWAY SYSTEM PLAN



<sup>&</sup>lt;sup>1</sup>Does not include new nonarterial roadway constructed after existing year 2005. Source: Wisconsin Department of Transportation and SEWRPC.

X11-2

ARTERIAL STREET AND HIGHWAY ELEM SEGMENTS TO BE RECONSIDERED AS PART OF THE 25 ----XII-12

#150644 v1 - Walw Co JHSP Written Comment Form

#### WRITTEN COMMENT

#### PUBLIC MEETING/HEARING

#### THE PRELIMINARY RECOMMENDED YEAR 2035 WALWORTH COUNTY JURISDICTIONAL HIGHWAY SYSTEM PLAN

Thursday, March 25, 2010 Auditorium Elkhorn Area High School Elkhorn, Wisconsin

| Name:                                 |  |
|---------------------------------------|--|
| Affiliation:                          |  |
| Mailing Address:                      |  |
|                                       |  |
| · · · · · · · · · · · · · · · · · · · |  |
| Comment:                              |  |
|                                       |  |
|                                       |  |
|                                       |  |
|                                       |  |
|                                       |  |
| ·                                     |  |
|                                       |  |
|                                       |  |
|                                       |  |
|                                       |  |
|                                       |  |

Add sheets as needed and leave at the registration table or give to a SEWRPC staff member or send following the meeting to the Southeastern Wisconsin Regional Planning Commission.

Southeastern Wisconsin Regional Planning Commission W239 N1812 Rockwood Drive P.O. Box 1607
Waukesha, Wisconsin 53187-1607
Phone: 262-547-6721 Fax: 262-547-1103
E-mail: walwihge@sewrpe.org
Website: www.sewrpc.org/walwjhsp

Questions for the March 25 meeting of the Southeasten Wisconsin Regional Planning Committee

1. It is our understanding that the only option accepted by the Walworth County It is our understanding that the only option accepted by the Wainorth County Regional Jurisdictional Highway planning committee and the townships, at their individual acceptance meetings for the 2035 plan, was to continue with the Red Line option of the continuation of freeway Highway 12 on the west side of Lauderdale Lakes as the only option. This is the only option in the printed Walworth County Plan. Why is the option of widening Highway 12 even being considered?

utilities Mura di

2. It seems that survey that is included in the report is very incomplete. It does not address all the utilities that have to be moved and environmental issues except for on the extension of the freeway. How many homes other than those in the subdivision between Elkhorn and Hwy H, where a by pass could be planned, are

Horastage thousands of people

Abostage thousands of people

on any

on any

on any

solver of the many

on any

on any

solver of the many

on any

on any

solver of the many

solver of the man

Businesses, Churches, Living Facilities

on or just off Highway 12 from Hwy H to Elkhorn 7-29-09

LaGrange Fire House LaGrange General Store

United Methodist Church

LaGrange Town garage

Wood Works -Furniture, cabinets, etc LaGrange

Mike Kominski-contractor Guitar Gallery

Tamarak Round Prairie Cementary

Boxer Dog Farm Town park and launch

Cedarbend Produce and farm

Lutherdale

Baker farm

Group home in Farm Village

Ye Olde Manor House Lauderdale Marina

Schultz Electric

Lauderdale Lakes Country Golf Course

Sugar Creek Inn Bubbling Springs Restaurant

Lake Effects Gift Shop Mid Lakes Plumbing

Lefty's Hot Dogs

Sugar Creek Organic Foods Bethel Church

People's Bank North Branch Mobil Mart

Just Like Home Assisted Living

Southern Lakes Evangelical Church Our Gang Construction Crossroads Motel

C&J Crossroads Restaurant and Bar

Abells Restaurant and Bar

Kountry Inn Restaurant Lockharts Garage

Booze & Go D&E Auto Parts

Prairie Tree Landscaping
Abells Woods Office Park Thrivent Financial

Chamberlain Henningfield Accounting Evergreen Golf Course

Evergreen Business Park- Charlie O's Restaurant

Snap's Fitness Animal Clinic

Premier Insurance

Red Rooster Home Furnishings

Budget Blinds

#### P2 Business, etc on Hwy 12 from H to Elkhorn(continued)

Pure Hair and Body Fiddle Sticks Restaurant Ridge Stone Assisted Living Mann Brothers Yoder's Furniture Home town motorcycle service Stone Specialty, Inc. Mulligan's Drywall G&S Builders Accurate Auto Nice Chiropractic & Nutrition Center Brimar Computers Potter Thelen Construction Wild West Museum Balestrieri Group TFW Surveying Pete's Tires Craig Thomas-Family Dentistry Lakeland Builders Association JR Mini Warehouse **BWO Insurance Group** Farmer's Insurance Southern Lakes Plumbing and Heating MAO & Associates Accounting Designer's Edge – Hair Styling Mobil Gas Station

\*Wandawega Rd 37
\*Memorial 34
Gilbert 14

P2 Homes on Hwy 12
Oak Ct 9
Schmidt Rd 5
ES West Willow Run 253

#### \*158 homes with Hwy 12 as their only outlet (Sugar Creek township)

Town of LaFayette
Evergeen Estates 132
Evergreen condos 32
Potter Road 69
233

(unofficial count)

#### Unofficial count 73

There are 692 homes from Whitewater to Elkhorn with Hwy 12 as their only outlet. 1583 homes would be greatly affected by a major increase in the size and volume of traffic on US Highway 12. The drives to these homes are directly off the highway or are located a short distance to Highway 12.

#### - LaGrange township July 29, 2009

\*homes with just Hyw 12 as an outlet

Plantation Road Bay Point Pleasant Lake Rd 37 \*Sterlingworth Drive \*Country Club and the Golf Course \*Sterlingworth Court 29 and the Marina and a Bed and Breakfast \*Bay Shore \*Walnut Hills (Hawk) 93 20 \*Lauderdale & Asta
\*Lutherdale Drive 53 and Lutherdale Camp \*Robinson Drive 18 \*Surfwood \*LaGrange & High Ridge and township park \*Gladhurst Territorial East Hwy 20 to Pleasant Lake Rd 4 Territorial to Tamarack 3 Tamarack to Greening (N of 12) \*Hwy 12 to McCabe and the Lauderdale LaGrange Fire Dept. (Individual drives thru township) Sweno to 12 Duffin Hwy O-Kettle Moraine Kettle Moraine O to H Greening (H to 67)

\*534 homes have Hwy 12 as their only outlet (LaGrange township)

#### Troy township has an additional 54 homes on Pleasant Lake Rd

 Sugar Creek township homes starting with Plantation and Hwy 12

 Plantation
 139

 \*Paddock (Char Mar)
 31

 Lauderdale Lakes subdiv
 50

 \*Wisconsin Rd
 56

#### To: Walco. Jurisdictional Hwy Planning Committee Thursday August 13, 2009

We respectfully urge the Planning Committee to reject all consideration of widening Hwy. 12 in its current location and continue with planning to build the bypass on the original RED LINE path established in the 1960's, (modified to accommodate the newer housing) for many reasons including the following:

- 1.SAFETY It is not a reasonable plan to put a heavily traveled 4 lane road through the most densely populated part of the Towns of LaGrange and Sugar Creek. Right now 692 homes and 73 businesses can only leave their property by getting on Hwy 12. A tiny fraction would be true if the Red Route were taken.
- 2. <u>SAFETY for School Buses and Emergency Vehicles</u>—lakes area has 4 bus runs each day. Road would be too dangerous for children to walk to get together in groups. Emergency vehicles would find it much more difficult to service persons and businesses along current Hwy 12.
- 3. <u>Environmental Study</u> The costs of the two alternatives are meaningless without a thorough Environmental Study. There are significant areas of wetlands which will have to have roads built by filling or by bridging. None of these costs are mentioned in the preliminary comparison.
- 4. Four lanes-no grade separation no median strip The SAFEST way to build a highway is with two lanes for each direction with a wide grassy median separating the two. This is how all other sections of 12 and the several bypasses have been built to date. That is this standard for all safe 4 lane traffic throughout the country. The conceptual plans to widen 12 in its current location include 4 lanes on the same grade with some mechanical barrier to separate northbound from southbound. For 50 years this current section of Hwy 12 has been recognized by the State to have more than the normal number of accidents. To construct an inferior design in this same section would undoubtedly continue this legacy.
- 5. <u>Move all utilities</u> Cost and inconvenience to so many people to move utilities including Gas line, fiber optic, phone lines and electric. None of this cost is mentioned in the cost comparison provided at the last County meeting.
- 6. 7 Miles Longer: This 7 miles translates to 2 million gallons of fuel per year assuming 14,000 vehicles, (expected to go much higher)18 mpg avg. for cars and trucks, (probably a bit high, maybe more realistic in the future) (All that additional carbon) Also cost to maintain the extra 7 miles to federal standards.
- 8. <u>Current businesses</u>. These people built these businesses in good faith knowing the State and County were planning to continue the Hwy 12 bypass on the RED ROUTE. Some of these businesses would have to be moved and others would find that their customers would find it just too difficult to reach them.

- 9. <u>Lake and Wetland pollution</u>—With all this extra road surface and bringing the road closer to the lake there will be considerable salt and road grime runoff which will hurt the lakes as well as the added air pollution generated with the much higher traffic, especially trucks in the most heavily populated area. With an alternative route available there is no need to encroach on the lakes and wetlands.
- 10. Access and egress: These issues are not yet addressed. We still do not know how vehicles will access this road from their home or business. We don't know how ES and County A and Hwy 20 will cross this road, stop lights? Over pass? Regardless, it will be MUCH LESS SAFE than it is today with many more vehicles.
- 11. <u>Devaluation of property</u> Realtors are already telling buyers that the expansion of Highway 12 in its current location is a possibility. This holds hostage all 692 homeowners and the 73 businesses until the decision is made.
- 12. <u>Preservation of historical homes:</u> There are several homes near 12 that were built in the 1860's including the Green, Lauderdale and Balestrieri homes.

#### Summary:

The people of the Towns of LaGrange and Sugar Creek should not have to accept less than the SAFEST road possible when a clear alternative is available nor should the future of our property be held hostage not knowing which alternative will be chosen. We need the Jurisdictional Hwy. Planning Committee to send a clear message to the State DOT that the RED ROUTE is clearly the best alternative for the people most affected by it and even though the dirt might not be turned for many years there is no reason the decision cannot be made in the near future.

#### **PETITION**

The undersigned residents and/or land owners of Walworth County hereby petition Walworth County and the Wisconsin Department of Transportation planning committees to not expand US Highway 12 between Elkhorn and Whitewater, Wisconsin into a four lane highway on the existing route in the Walworth Jurisdictional Highway plan or Smart Growth Plans or SEWRPC plans.

| Name             | Address          | Date               |
|------------------|------------------|--------------------|
| est Hadash f     | 5229 SUEFURDOUNI | 1#25 8-9-09        |
| POTTI KADERABIEK | 5229 SURFUND UNI |                    |
|                  |                  | +15 8-9-09         |
| Sharon Kadiral   | el W5229 Surfa   | ood #25 08/09/09   |
| Though Kaderalek |                  | l #25 8.9-09       |
| Darathymag       | 1 5229 Sul       | wood #31 8-9-09    |
| William Sohras   | W5229 SURPM      | WA # 31 8-9-69     |
| £ 0 / .          | togne W5229 8ux  | Durish # 16 8-9-09 |
| Lair Rupelt      |                  | 1000 #45 89-09     |
| Sam austite      | ge W5229 Sug     | Lwood # 16 8-29    |
|                  | W5229 Surfus     |                    |
| Sarard Hypen     | WS229 Sackwood   | # 32 8/9/09        |
| Derise Jano      | W5229 SURFWOOD   | . / /              |
| KATI IANNO       | WEDZG SURFWOOD   | #26 8/9/09         |
| ANTHONY IANNO    | W 5229 SURFWOOD  | £26 8/9/09         |
| FERNANDO JANNO   | WS229 SueFwoo    | #X 8/0/09          |
| NORINA JANNO     | WS229 Suntacon   | 1                  |
| WILLIAM KIEFER   | N 5229 SURFWOOD  | PR #50 8/9/09      |
| BRIAN KIEFER L   | 15229 SULFWOOD.  | <b>450</b> 8-9-09  |
| LINDAKIEFER      | W5229 Sufwoo     | 1 #50 8-9-09       |
| KAROLYN KIEFER   | WSDD9 Sufwoo     |                    |

#### **PETITION**

The undersigned residents and/or land owners of Walworth County hereby petition Walworth County and the Wisconsin Department of Transportation planning committees to not expand US Highway 12 between Elkhorn and Whitewater, Wisconsin into a four lane highway on the existing route in the Walworth Jurisdictional Highway plan or Smart Growth Plans or SEWRPC plans.

| Name            | Address      |            | Date         |
|-----------------|--------------|------------|--------------|
| Mattkiefee      | WS229 Suf    | wood #50   | 8/9/09       |
| Dawn Fieldrandt | WSDZ9 SU     | ywood #50  | 8/9/09       |
| Carole Zakoncay | W5229 S      | yrlwood    | 65 8/9/09    |
| Fred Kakmeaul   | W5229 4      | upluood.   | #58/9/09     |
| Bob Kakonay     | W. 5229 x    | Sarhwood   | 65 8/9/09    |
| War Kakmcay     | 11 2 1       | Signeswood | 658/9/09     |
| Jim O'Brigh     | /            | Gurlwood   | / / / /      |
| Kothlian Offin  | W 5229       | Surfieres  | 1 # 2 8/9/09 |
| Mike offin      | W 5229       | Surfived   | #2 8/9/09    |
| Don officer     | W 5229       | Surfwood   | # 2 8/9/09   |
| Lilein (O'Brin) | 1 ext W 5229 |            | # 2 8/9/01   |
| Mauren Lee      | W 5229       |            | # 2 8/9/0,   |
| Eugene Lee      | W 5 22°      |            |              |
| allysa Lee      | W 5229       | Sulfward   | 1 # 2 8/9/09 |
| Ourmani Le      | e w 5229     | i Sulfund  | #2 8/9/09    |
| austin Lee      | W 5229       | Surfund    | # 2 5/9/09   |
| Pot miller      | W 5229       | Surjand    | # 2 8/9/05   |
| Vince Miller    | W 5229       | Surfund    | #2 8/9/09    |
| Kelly Flynn     | W 5229       | Surfieloof | #3B 8/9/09   |
|                 |              |            |              |
|                 |              |            |              |

#### **PETITION**

The undersigned residents and/or land owners of Walworth County hereby petition Walworth County and the Wisconsin Department of Transportation planning committees to not expand US Highway 12 between Elkhorn and Whitewater, Wisconsin into a four lane highway on the existing route in the Walworth Jurisdictional Highway plan or Smart Growth Plans or SEWRPC plans.

| Name                                    | Address                         | Date            |
|---|---------------------------------|-----------------|
| Tom & Johnson                           | W5279 Surfavoor                 | l Lat 49 8-9-09 |
| Rhoda J. Jahm                           | W5229 Sufue                     |                 |
| Calcus Masterson 1                      | 5229 Surfever                   | l Lat 49 8-9-09 |
| Tommy S. Jahnson                        |                                 |                 |
| Am Ackonean                             |                                 | Lot 65 8-9-09   |
| Canden maes                             | W5285 Court In.                 |                 |
|   |                                 |                 |
|   |                                 |                 |
|   | ******************************* |                 |
|   |                                 |                 |
|   |                                 |                 |
| 400000000000000000000000000000000000000 |                                 |                 |
|   |                                 |                 |
|   |                                 |                 |
| *************************************** |                                 |                 |
|   |                                 |                 |
|   |                                 |                 |
|   |                                 |                 |
| *************************************** |                                 |                 |
|   |                                 |                 |
|   |                                 |                 |

The undersigned residents and/or land owners of Walworth County hereby petition Walworth County and the Wisconsin Department of Transportation to not expand plans to make US Highway 12 between Elkhorn and Whitewater, Wisconsin into a 4 lane highway on the existing route in the Walworth Jurisdictional Highway plan or Smart Growth Plans or SEWRPC plans.

| Name John Manchen St. Jahlu Blak Down 1609  |
|---|
| Janne Salughen 5314 Abble Beach 8/8/09      |
| Curline 1 jula 6, 413296 Pelble Boh 8/8/09  |
| Surpring Gentled W 5 296 Pelolla Del \$8/09 |
| May ane Polk W5293 Rephle beach Dr. 9.8.09  |
| Sori & Endie 5214 Meadow Ln 8809            |
| Brandol Brungaman wold Surjured Dr. 8-8-09  |
| May W 5180 TIASON LOAD 8.8.09               |
| 112 Jules 105/15 Jason RC 8/8/09            |
| Judie Karpel W 5186 Juson Rd. 8/8/09        |
| am Koppel W 5186 Jason rd 8-8-09            |
| Barb Malkrak W5302 Pelible Beach 8-8-09     |
| 100   |
|   |
|   |
|   |
|   |
|   |
|   |
|   |
|   |
|   |

AU6 13

The undersigned residents and/or land owners of Walworth County hereby petition Walworth County and the Wisconsin Department of Transportation to not expand plans to make US Highway 12 between Elkhorn and Whitewater, Wisconsin into a 4 lane highway on the existing route in the Walworth Jurisdictional Highway plan or Smart Growth Plans or SEWRPC plans. Thurs

| Name        | Address   | Date            |                                       |
|-------------|---|-----------------|---------------------------------------|
| A           |   |                 | 2/0/                                  |
| antonile 1  | // // // //   | Pebble Beach Dr | Elkhon 8/8/09                         |
| Martin L    |   |                 | Olkhom 8/8/09                         |
| Sally Ha    |   | Pettle Beach Di |                                       |
| Satty &     |   | Lefble Blad     | 8 Mhorn 8/8/09                        |
| Kuharl X K  | Tap al W 5252   | Peter Beach 1   | 1. Ell hour 8/8/09                    |
| Sett R.Sun  | L W 52.56   | Pebble Beach Dr | Elkharn 8/8/09                        |
| Josephin () | al W5248  | Plantitin Rd    | ELKHARN 8-9-09                        |
| Doc Vyan    |   | Dedio Trail C   |                                       |
| Derne Man   | dusm W5311 to   |                 |                                       |
|             | Con N7637 Bay   |                 |                                       |
|             | Con N 7637 Days   |                 |                                       |
| JOHN D      | 121TA W 54/9  | WALKELTH DR     | ELKHORK, US 8-9-0                     |
| Joe Mc f    | Hugh W52J9  | Stewart Dn      | Elkhon, Il 8/9/1                      |
|             | Hugh 165239   |                 |                                       |
| Ed Kal      |   |                 | d Elkhonn IL 8/9,                     |
| maky Mu     | July 59 Surs  | wood Els        | Edorn Wisc                            |
| A) exalal I | 11/6 1/1 /  | urlwood 6       | 7) 1//                                |
| Tita        | Sinh (1) 52   | 41 Peale Bl     | Elthon We'                            |
|             | erakanne enn nami in tim meglede <u>ste e</u> nninn er me til tim name en men menen gansk |                 | · · · · · · · · · · · · · · · · · · · |
|             | 1.0   | mittel by G     | T. Sick                               |
| ŧ           | xu  | more of         |                                       |

#### PETITION

The undersigned residents and/or land owners of Walworth County hereby petition. Walworth County and the Wisconsin Department of Transportation planning committees to not expand. US Highway 12 between Ellkhorn and Whitewater, Wisconsin into a four lane highway on the existing route in the Walworth Jurisdictional Highway plan or Smart Growth Plans or SEWRPC plans.

| Name   | Address   |   | Date   |
|--|---|---|--|
| Rupard Merter  | N8180 High Ridge.   | Dr Elkhorn  | 8/8/2009   |
| Deal Suff  | N8,40 4. L. Rinco   | De Klehm  | 8/8/2009   |
| Paihand E. Leties  | N8125 High Ridge A  | 1. Elkborn,   | 8/8/09   |
| Wm. Hilla J  | N8194 1JAh Rite DE  |   | 8-8-8  |
| Lide Kate  | N8210 High Ridge Or   | EKhorn  | 8/8/09   |
| aown Muts  | W5227 Ida Hall Lone   | ELYHOND   | 8/8/2009   |
| marian & Tempa   | ~ 823 M. Agilen a   | an Berline  | 3 St. 61107818   |
|  | OS169 Ida Hall love   |   | 8/8/09   |
| Kran Mets  | N8176 Highridg Drive  | Elkhorn   | 8/8/05   |
| Richard Shinis Mertes  | W5187 Ada Hall Lo   |   | 818 09   |
| Elm & Son  | N8206 HUHL10GEDR  | ELKHOLN   | 8 9/09   |
| Em Berro   | N8198 HIGHRIDGE M   | EUXHOLN   | 8/9/09   |
| Lawren D. Sen  | w N8214 HighTRIA  | ga LN ELK/fc  | mu 8/9/09  |
| apple flora NS   | 88 How Good Dr SI   |   |  |
| Mudackatz N8145  | Shah Ridae Dr EK  | horn 8  | 9.09   |
| The state of the s | 0.0   |   |  |
| The second of th | SDECQUE GOMES HOTHER SEA AND METERS AND AND THE SEA AND AND AND AND AND AND AND AND AND AN  |   | and applicate soft of tracking the continue making should be   |
|  |   | <del>Mayan Da Mayasan (da a a gama da</del>   | CONTROL AND AND AND CONTROL SERVICE CONTROL CO |
| MTMCTTON TO CONTROL OF THE TOTAL OF THE PROPERTY OF THE PROPER |   |   | No. Office and physical state of page was prought that in classification of the State of the Sta |
|  |   | egoriade de Problema por enconor (maga esta esta esta esta esta esta esta est   | NAME OF THE PARTY  |
| CONTRACTOR OF THE PROPERTY OF  | la de instrucción de cipala desarriga y prima co figlio de cochres circums fil independención de del Councid como desplacion de que | en proposition of the contract Extreme Contract |  |
|  |   |   |  |

#### **PETITION**

The undersigned residents and/or land owners of Walworth County hereby petition Walworth County and the Wisconsin Department of Transportation to not expand plans to make US Highway 12 between Elkhorn and Whitewater, Wisconsin into a 4 lane highway on the existing route in the Walworth Jurisdictional Highway plan or Smart Growth Plans or SEWRPC plans.

| Name                                    |  | Address     |              | Date   |       |
|---|--|-------------|--------------|--|-------|
| MADIA                                   | KSOC, UC   | N5860 F     | Juy 12 FULLE | en 8/7/09  |       |
| By. LAR                                 | RYF OTTO, 1  | MEMBER.     | , ,          |  |       |
|   | 23   | $\geqslant$ |              |  |       |
| Dout                                    | WATSON   | W 4865      | PITTE        | ELEARN S   | 5/1/  |
|   | rc65 1500  |             |              | 8-7-69   | , , , |
|   |  |             |              |  |       |
|   |  |             |              | of the state and the state of t |       |
|   |  |             |              |  |       |
|   |  |             |              |  |       |
| *************************************** |  |             |              |  |       |
| *************************************** |  |             |              |  |       |
|   |  |             |              |  |       |
| *************************************** |  |             |              |  |       |
| *************************************** | ***********************  |             |              | **********   |       |
| *************************************** |  |             |              |  |       |
| *************                           | ****************   |             |              | ***************************************  |       |
| *************************************** | THE TO SECURE HE SENSE AT SECURE AND ADD SECURE THE SECURE AND ADD |             |              |  |       |
| *************************************** |  |             |              |  |       |

The undersigned residents and/or land owners of Walworth County hereby petition Walworth County and the Wisconsin Department of Transportation to not expand plans to make US Highway 12 between Elkhorn and Whitewater, Wisconsin into a 4 lane highway on the existing route in the Walworth Jurisdictional Highway plan or Smart Growth Plans or SEWRPC plans.

| Hillele Merine   | Address<br>W.5067 Sc                    | Legthour Br.  | alg6,0                                       |
|--|---|---|--|
| Think hermi  | W.50117 Pm                              | Prist Dr.   | aug 6. De                                    |
| Jone Meyers &  | Janquart W:                             | 5036 SAyfrat D.   | E1Uhora 7,09                                 |
| Deborah Ohockelek  | W5038 Bay Poer                          | it Dr. Elkhoun WI   | 53121 Aug 7, 09                              |
| Thomas Chochold  | W 5032 RAY P                            | OINT DO ELKHORU   | WE 53/21 AU670                               |
| Tours Ro   | e 5090 B                                | y Point Dr ?  | 3-9-09                                       |
| Robin Hanson   | J W5041 1                               | Baylout DR  | 8-9-09                                       |
| Maril Has  | yen W50                                 | 41 Bay Point  | 0,8-9-09                                     |
| **************************************   | 00000000000000000000000000000000000000  | . 0   |  |
|  |   |   | The print way and the sprinted of delighters |
|  |   |   |  |
| ridement for the consequence on apply account for prescription account for the prescription of the factors and the   |   | 77000000000000000000000000000000000000  |  |
|  |   |   |  |
|  |   |   |  |
|  |   |   |  |
| and and the state of the state  |   | THE THE REAL PROPERTY OF THE REAL PROPERTY OF THE PROPERTY OF |  |
| ence compare enclosed sector del trends and the market facilities are sent and section and sent and section and sent are sent are sent and sent are sent and sent are sent and sent are sent are sent are sent and sent are sent  | **************************************  |   | NAME OF TRACT OF THE OWNER.                  |
|  | 200000000000000000000000000000000000000 |   | in group music de sarge en un sarge de con   |
| ARMINO PORRECTO DE DE CARGO DE CONTRADA EN CONTRADA EN CONTRADA EN CONTRADA DE | **************************************  |   | KEDIN SPONSESPENIS (PRONO)                   |

PETITION

The undersigned residents and/or land owners of Walworth County hereby petition Walworth County and the Wisconsin Department of Transportation to not expand plans to make US Highway 12 between Elkhorn and Whitewater, Wisconsin into a four lane highway on the existing route in the Walworth Jurisdictional Highway plan or Smart Growth Plans or SEWRPC plans.

| Name              | Address             | Date                         |
|-------------------|---------------------|------------------------------|
| Casey Rohde       | 207 E Court St      | Elkhorn 8/3/09               |
| Bathy Dittrur     | N 7040 Rock Sta     | tion Elkhom 8/3/09           |
| Eldow Bos         | NY528 St Rt.        | 89 Dan 8/4/09                |
| Bett, Rucks       | 208 E.Jeff. 8       | it. Elkkorn 8-4-01           |
| MARTHA PUKERUD    | 69492 CHNON S       | T., DARIEN 8/4/09            |
| Janet Scheuen     | 5654 Parliament     | Delavan 8/4/09               |
| Jelin J. Hohel    |                     | - Elphount 8/4/69            |
| K.W. Loury Koshin | - 54 Patricia St. 1 | ElKhish WI 53121 8/04/09     |
| David Box         | W5197 Jason Rd      | Elkhorn WI 53121 8104109     |
|                   |                     | od Dr. Elkhour, WI 3/05/     |
| Comis Days        | Wsayo Plantati      | on Rd Elbhorn 8-8-09         |
| Injap Manglanz    | Challe W5444 Whit   | etail Trail La Grange 531908 |
| Barbara Holber    | + W5444 Whitetai    | Trail 14 Grange 53140 8/8/1  |
| Peter J. Koss     | W5059 Rubinson Din  | Elkhorn, WI 53121 8-9-0      |

#### PETITION

The undersigned residents and/or land owners of Walworth County hereby petition. Walworth County and the Wisconsin Department of Transportation planning committees to not expand. US Highway 12 between Elkhorn and Whitewater, Wisconsin into a four lane highway on the existing route in the Walworth Jurisdictional Highway plan or Smart Growth Plans or SEWRPC plans.

| N       | ame                           | LE,  | 18/1   | 1/1   | v1/11  | Address                                 | 53/1/5/  | A PHV B                                 | 15.1N             | Date  | 8-8                                     | -04       |
|---------|-------------------------------|--|--|---|--|---|--|---|-------------------|-------|---|-----------|
| ñ       | aci                           | ue   | rite   | -R,   | Gear   | rola                                    | 5362   | 2 Y.C                                   | adhi              | cesi  | 440                                     | 8-8       |
| /-<br>- | Sen                           | ry E   | Jaw  |   | W606Z  | Huy 1                                   | 5362<br>5362<br>4hitz  | WATER,                                  | Wî-               | 8/9   | 109                                     |           |
| ****    |                               |  |  |   | and down the court of the court  |   |  |   | Mhite ma ett eaco | -     |   |           |
| ****    | the Delication of the Control | 20.000mm/s/2000  | Michael Maner Guide  | -   | HERETON AND ENGLISHED CELEBRAT   | сиванноснийнаом                         |  | *                                       |                   |       |   | -         |
|         | -                             |  | -  | 00 to many way or 10 to |  |   |  | Corne resistance d'Assertice            | ***********       |       | *************************************** |           |
|         |                               | Marketon and Marke |  |   |  |   |  |   | ***               |       | ********                                |           |
| -       |                               |  | ***************************************  |   |  |   |  |   |                   |       | AVALANT ON THE                          |           |
|         |                               |  |  |   | <del>dumpti</del> cous <del>dums</del>   |   |  |   |                   |       | ******                                  |           |
| -       | ************                  | No de Lawrence   |  |   |  |   | eenten namummuseum   |   |                   |       | ·····                                   | comments. |
| classes |                               |  | National Control of Control  | caewwww.  | ua ducumbe co una c  |   |  | me enterencias de                       |                   | -     | was and the second                      |           |
| -       | TOTAL PROPERTY.               |  | ************   |   |  |   | e approximate desire   | *************************************** |                   |       | правонийн                               |           |
|         | *********                     | ***************************************  | COMPRISED AND ADDRESS OF THE PERSON NAMED IN COMPRISED IN | ***************************************   |  |   |  | a terra general contrava de l'angua     |                   | ***** |   | -         |
| 1000    |                               |  | # CONTROL OF THE CONT |   |  |   |  |   |                   |       |   |           |
|         | nontraco                      | ***********  | ~~~  |   | ********   |   |  |   |                   | ~~~~  |   |           |
|         |                               |  |  |   | ,,,,,,,,,,,,,,,,,,,,,,,,,,,,,,,,,,,,,,,  |   |  |   |                   |       |   | audomin   |
| -       |                               |  | This makes Column  |   | annia de la composición dela composición de la composición de la composición dela composición dela composición de la composición dela composición de la composición de la composición dela composición de la composición dela composición de | 000400000000000000000000000000000000000 | economica de la composition della composition de | Ohaprodenatida ayın yeri sesi           |                   |       | MANAGE CAN AL DICEM                     |           |
| -       | -                             |  |  |   |  | ************                            |  | *************                           |                   | -     | wastoowenie                             | -         |
| Annels  | -                             |  | ***************************************  | -   |  |   |  |   |                   |       | ,,,,,,,,,,,,,,,,,,,,,,,,,,,,,,,,,,,,,,, |           |

#### **PETITION**

The undersigned residents and/or land owners of Walworth County hereby petition Walworth County and the Wisconsin Department of Transportation to not expand plans to make US Highway 12 between Elkhorn and Whitewater, Wisconsin into a foru lane highway on the existing route in the Walworth Jurisdictional Highway plan or Smart Growth Plans or SEWRPC plans.

| -     | Name                       | Address                           | Date                                    |
|-------|----------------------------|-----------------------------------|---|
| D     | AVID JI                    | Orden W5388 Glashurst Lane        | 8/2/19                                  |
| (     | Mide-                      | - EFSER RUSSELL CINIA-            | 8/2/09                                  |
| 2     | Duni                       | -K 11 11/1                        | - 8/2/69.                               |
|       | Techool                    | Pet W5309 Gladhvest Cn.           | 8/2/09                                  |
|       | Regard.                    | le Bragge 1 W5329 Gladburst Line  | W/2/09                                  |
|       | Dinio 1                    | My Supp W-5328 Colediurstin       | 8/2/29                                  |
| LA CA | 1/2 00                     | Tamberio N 8111 Had hurst         | 8/2/09                                  |
| 1,1   | Cler                       | . Sillek NSily Rose Tir Glasken   | # 8-2-00                                |
|       | Fiche                      | end Servick N8117 ROSE TER        | Selod husit                             |
|       |                            | What NXING ROSETPROSE Gla         |   |
| _     |                            | I With N8193 Rose Terr S          | _                                       |
| _     | . 0.00                     | 4 & Milere W.5354 Glakurit Sh     | •                                       |
| _     | Heale                      | ll Smiley 1 W5581 Smiley In FIAHE | 1A801 8-2-09                            |
| _     | infra                      | Week 5306 Gladkant in             | *************************************** |
|       | Bithy C                    | arten w 5393 Blad hust Son        | 8-2-09                                  |
| . (   | i Seaso                    | my Colum W/5395 Colponier LA      | 8/2/69                                  |
| -     | Thomas                     | E. Selmy. W 5355 Gladbut Jane     | 8/9/09                                  |
|       |                            | 1 Softweet W535 Madhust In        | 8/9/19                                  |
|       | Carone                     | almost Neizz Rose Terrace Elher   | nuz 8/9/9                               |
|       | Sm 1                       |                                   | khin -8-8-6                             |
| J     | Banni                      | 1. A sechen N 8 167 4. S. 14      | 113 Elkho                               |
| 4     | angatanppankibatankalishti |                                   | e-8-1                                   |

The undersigned residents and/or land owners of Walworth County hereby petition. Walworth County and the Wisconsin Department of Transportation planning committees to not expand. US Highway 12 between Elkhorn and Whitewater, Wisconsin into a four lane highway on the existing route in the Walworth Jurisdictional Highway plan or Smart Growth Plans or SEWRPC plans.

| Name               | Address                  | D               | ate         |
|--------------------|--------------------------|-----------------|-------------|
| Candala Brown      | W5197 Sterlingu          | orth Cit        | 8/8/09      |
| Ellen M Bran       | W5197 Sterlinger         |                 |             |
| agril Ruhadon      |                          | out Dr. Unit 30 | 8/8/09      |
| Darolf Richardson  | W5135 Sterling           |                 |             |
| Brully Huin        | WSGGG Ridge Rd           | E15hunguisc     | 8/8/09      |
| Jatrian E Boo      | e N7623 Pleasant P       |                 |             |
| Mail Zislel        | N7623 Pleasantp          |                 |             |
| ED LESNIK          | W4748 OJez               |                 |             |
| Lance Pedersen     | N9685 Nature Rd          | . Lot 53 Eggle  | 8/8/09      |
| GREGORY BESTAGNA   | W7714 WEST SHOKE DR.     | EXHIBEN WI      | 8/8/09      |
| Rachel DeWilt      | 116 N. MAIN St.          |                 |             |
| Jest Delivo        | 116 N. Main St.          | Delavan W       | 11 8/8/09   |
| LEN JOMETRAK       | N7419 MEADOW LAN         | EK DR EIKHAN,   | WI 8-8-09   |
| Man Mamming        | W3629 Scotch Bus         | sh Rd. Elkhor   | n.WI 8-8-09 |
| Then soly :        | 250 Hung Greek Circle to | 824 East Tray L | I 8-809     |
| Want Callien W.    | 5229 Surrecook 44        |                 |             |
| Melanie Radkeure V |                          |                 |             |
| 1 (                | U5229 Sul Wood#          |                 |             |
|                    | N 5729 Surfund H         |                 |             |
| Mary Bonson        | 3572 Westelew Erall      | e Delevan M     | 531158/g/   |
| Mary Benson        | 5680 Parliament La       | Delever         | 8/10        |
| 1                  |                          |                 |             |

PETITION

The undersigned residents and/or land owners of Walworth County hereby petition Walworth County and the Wisconsin Department of Transportation to not expand plans to make US Highway 12 between Elkhorn and Whitewater, Wisconsin into a 4 lane highway on the existing route in the Walworth Jurisdictional Highway plan or Smart Growth Plans or SEWRPC plans.

| Name  | Det 1         | Address 839 Divisio | Emstroy<br>in St | Date 8-09    |          |
|-------|---------------|---------------------|------------------|--------------|----------|
|       | Han V Juin    |                     |                  | Elllary well | 08/06/09 |
| 1.7   | noted til     | 802 DYLA            | n on ELR         | HORMWI       | 8/6/09   |
| Poli  | et Dword      | W5071               | E                | Ź            | 8/4/09   |
| Kahr  | A Xalsch      | WY945 C             |                  |              | 8/6/09   |
| CA    | A ANA         | W2935               | - Cty Rd E       | S PROP       | 8/6/0    |
| 1 /10 | Al Em         | W2299               | ST Peros         | ENSTEDY      | 8-6-09   |
| Á     | wal Lette     | N1185 H             | John Jane        | ERKHORN      | 8/7/09   |
| Ton   | 1 OLECHOWSK,  | W5312 C             | ounty            | A 8/         | 7/09.    |
| Chai  | DANCE         | N7185 Popl          | ar lane          |              | 8/7/09   |
| Longe | - Jullet      | 17:75) EL           | KHORN            | W1. S        | 17/09    |
| Tok   | Attivi        | W5048               | HAWICR           | 0            | 8/2/09   |
| GH    | Paltin Swager | 139 M6626           | Daffadel PS      | ELICHORN &   | 2/7/09   |
| Pel.  |               | ngla 146995         |                  |              |          |
| 1 gn  | Doran - N     |                     |                  |              | 8/8/09   |
| 10m   | rallhism N    | 6702 Uneve          | stred E          | Klom LI      | 8-10-09  |
| DA    | 3 Prole W     | 4736 Pebble         | PR E             | 1/Chorn out  | 8-10-09  |
| Cha   | & Schouteer   | Noylow              | 14041            | L Sllesso    | J-10-C   |
| DA    | UF McGes      | N7073 L             | akesHor          | e AVE Elk    | HORN WIS |
| Ton   | / Nolson 1    | 25039 Cty H         | SyAE/            | Khorn WI     | 8/10/09  |
| Timo  | the str 1     | 16631 Stallm        | ian Ref El       | Klorn        | 8/10/09  |

#### **PETITION**

The undersigned residents and/or land owners of Walworth County hereby petition Walworth County and the Wisconsin Department of Transportation to not expand plans to make US Highway 12 between Elkhorn and Whitewater, Wisconsin into a 4 lane highway on the existing route in the Walworth Jurisdictional Highway plan or Smart Growth Plans or SEWRPC plans.

|   | Name   | Address  | Date   |  |
|---|--|--|--|--|
|   |  | ElkhoRN  | Q.   | -8-09  |
|   | 0 10 11 1  |  |  |  |
|   | Londo I Subala   | N7389 CTY RO H- E  | Wiferen -  | 8-8-09   |
|   | allen W Rochwell   | W4778 POTTER BO  | ELLHOEN  | 8-8-0\$  |
|   | William E Apoor  | W5240 PLANTATION   | JRO ELHHOEN  | 8-08-09  |
|   | (mold Schwater   | 6 5150   |  |  |
| R | et Jaco Pegh   | WS127 Houkhu   | it a Rol.  | 9 Hug 09   |
|   |  |  |  |  |
|   | <b>电影 电影 电影 中心</b> 电影 中心 化二甲基酚 电电子电路 电子电路 <b>电</b> 电路 电电路 电电路 电电路 电电路 电路 电电路 电阻力   |  |  |  |
|   |  |  |  | a promi na parakinika yili yili tikina dadir an distriyin, galariya diga tiran ba iyoni tira yili bishiri  |
|   |  |  |  |  |
|   | phone debilition and the little man's system of the least as all flower day for his last 2004 dyaps, and mayor \$5.0000 for the last 2004 dyaps, and mayor \$5.0000 for the last 2004 dyaps. |  |  |  |
|   |  |  |  | a ghàidh dar ghi mh banan gun ann fan inn annan aid dar dh' Th, ha gun a'n ghaidh Th, dag ghaidh |
|   |  |  |  |  |
|   |  | and the state of t |  | को सम्बद्धाः स्थापन स्थापन<br>स्थापन स्थापन  |
|   |  |  | a nazari ning garake nagaga pak haraga aya Malaja ara pa san ana anaran da |  |
|   |  |  |  |  |
|   |  |  | **************************************                                     |  |
|   |  |  | ***  |  |
|   |  |  |  |  |
|   |  |  |  |  |
|   |  |  |  |  |
|   |  |  | ***************************************                                    |  |
|   |  |  |  |  |

PETITION

The undersigned residents and/or land owners of Walworth County hereby petition Walworth County and the Wisconsin Department of Transportation to not expand plans to make US Highway 12 between Elkhorn and Whitewater, Wisconsin into a 4 lane highway on the existing route in the Walworth Jurisdictional Highway plan or Smart Growth Plans or SEWRPC plans.

| Name                                    | M  | Address    |   |   | Date  |   |
|---|--|------------|---|---|---|---|
| (PULL THOMAS                            | UN 2   | 1525 N. FF | nawam 1                                 | N EUCH+                                 | ~ 8/11/s  | າງ                                      |
| JEFF DEVRIE                             | (\P)(\f  | W5665      | LAKE                                    | HORE OR                                 | EZKHORN O   | 8/11/09                                 |
| Chris Bu                                | utraw  | WSSIL      | Every                                   | unrd                                    | Elkhon  | 8/11/09                                 |
| Diane Fr                                | rkus   | W5627      | Lostn                                   | ation R                                 | d, Elke   | wn 8-11-09                              |
|   |  |            |   |   |   | /                                       |
|   |  |            |   |   | ***************************************                     |   |
|   |  |            | *************************************** |   |   |   |
|   |  |            | *************************************** | *************************************** |   | *********************                   |
|   |  |            |   | *************************************** |   |   |
|   | ************   | *********  |   | **********                              |   | .,,,,,,,,,,,,,,,,,,,,,,,,,,,,,,,,,,,,,, |
|   |  |            |   |   |   |   |
|   | 149 HILL VIII II I   |            |   |   |   |   |
|   |  |            |   |   |   |   |
|   |  |            |   |   |   |   |
|   |  |            |   |   |   |   |
| *************************************** | W. S. W. S. J. W. S. S. W. S. W. W. W. W. S. W. W. W. W. S. W. |            |   |   |   |   |
|   | ***************************************  |            | ***************                         | *************************************** | ATTACHE (A. P. A. W. B. |   |
|   |  |            |   |   | ***************************************                     |   |
| *************************************** |  |            |   |   | -   |   |
| ******************                      |  |            |   |   |   |   |
|   |  |            |   |   |   |   |
| ~~~~                                    |  |            |   | *************************************** |   |   |

The undersigned residents and/or land owners of Walworth County hereby petition Walworth County and the Wisconsin Department of Transportation planning committees to <u>not</u> expand US Highway 12 between Elkhorn and Whitewater, Wisconsin into a four lane highway on the existing route in the Walworth burisdictional Highway plan or Smart Growth Plans or SEWPPC plans

| Sansaledonal rightway plan of Shall Growth Falls of SEWICE plans.  |
|--|
| Name Address Date (Strille Bolle/ W/620 Strile Road 11, Burlington, W/ 53105 8/12/09   |
| ***************************************  |
|  |
|  |
|  |
|  |
|  |
|  |
|  |
|  |
|  |
|  |
|  |
|  |
|  |
|  |
|  |
|  |
|  |
|  |
|  |
| PROFITE TO THE PROFIT |
|  |
|  |
|  |
|  |
|  |
|  |
|  |
|  |
|  |
| PETITION   |
| The undersigned residents and/or land owners of Walworth County hereby pectition Walworth County and<br>he Wisconsin Department of Transportation to not expand plans to make US Highway 12 between Elkhorn<br>and Whitewater, Wisconsin into a four lane highway on the existing route in the Walworth Jurisdictional<br>Highway plan or Smart Growth Plans or SEWRPC plans.  |

| Name                                    | Address   | Date                      |
|---|---|---------------------------|
| Marilya a                               | Juster W 5470 C.R. 15 3                                   | 5 8/13/09                 |
|   | 264 / 10 11/0   |                           |
|   |   |                           |
|   |   |                           |
|   |   |                           |
| *************************************** |   |                           |
|   |   |                           |
|   |   |                           |
|   |   |                           |
|   |   |                           |
| Plans for Highway For many years it     | y 12<br>has been planned that freeway Highway 12 which er | nds near Elkhorn would be |

For many years it has been planned that freeway Highway 12 which ends near Elkhorn would be extended to Whitewater on the West Side of Lauderdale Lakes. It has been brought up again and was discussed after the Smart Growth meeting. Our County Board Chairman, Nancy Russell, said that to save money and farmland they are now considering converting our current Highway 12 to a divided four lane highway in it's current location!!!! Widening Hwy 12 to a freeway in it's current location would be a disaster for the Lauderdale Lakes area.

The next Walworth County Juriodictional Highway Committee meeting is scheduled for August 13, 69 at 2:00 at the Walworth County Health and Human Services Auditorium, W4051 County NN. This is located on the South side of the road across from the Judicial Center. Please talk to your neighbors and plan to attend. People will be allowed to speak.

This Highway project will also be discussed at the next LaGrange Town meeting at 7:30 on August 10 and the town hall.

and the town hall. infe- Don Sakala 742-2177 Rick Calling 262-374-2387

#### **PETITION**

The undersigned residents and/or land owners of Walworth County hereby petition Walworth County and the Wisconsin Department of Transportation to not expand plans to make US Highway 12 between Elkhorn and Whitewater, Wisconsin into a 4 lane highway on the existing route in the Walworth Jurisdictional Highway plan or Smart Growth Plans or SEWRPC plans.

| Name  | Address         | Date                |                   |
|---|-----------------|---------------------|-------------------|
| Susan Learce  | W5528 West St   | nore Dr.            | 8/8/09            |
| Benefa Pea  | rce N5509 West  | Shore DEChlon       | 7/8/09            |
| Paul Hance W  | 5528 W, SHORED  | R. ELKHORN          | 8/8/09            |
| Carol a Kany  | lman W 5508 Wes | + SHore Dr. Elkhan  | 8-8-09            |
| Kenneth KK  | sufmom W 5508 W | est Chore De Elphon | m 8/8/09          |
| Milen+Me  | ull Shel W54    | W WETSEN DI         | x/8/0G            |
| Brenna MKO  | "Age" W5470     | Wasterhore de       | 8/8/09            |
| Willia Stoth  | ) W 5499        | WEST SHOLD PA- ANH  | nen 8-8-09        |
| Mrs. Then La Brown  | must W 5534     | Hest Store 1        | 2. Ely 8/9/09     |
| Ed John My  | 0 W5505 W       | sest showe of El.   | tra \$ 9-09       |
| Rich Rodgers  | W.5570 100      | s-close WI          | 8/9/00            |
| Day.  | WS5ZL WE        | STBERER, WIS        | 3/9/09            |
| Typin Jan   | W5526 We        | its love . Was      | 8/9/09            |
| Duane Ce  | Ln W5539 WG     | ST SHORE DR. E.     | [KHORA), UN 8-9-0 |
|   | Lehn W5539 N    |                     |                   |
|   |                 |                     |                   |
|   |                 |                     |                   |
|   |                 |                     |                   |
|   |                 |                     |                   |
| description of the first such as of which the summan and the summan and the summan and the sum of the first summan. |                 |                     |                   |
| the first purpose produced in the first of the first or again to the first do not the following                     |                 |                     |                   |
|   |                 |                     |                   |

#### **PETITION**

The undersigned residents and/or land owners of Walworth County hereby petition Walworth County and the Wisconsin Department of Transportation to not expand plans to make US Highway 12 between Elkhorn and Whitewater, Wisconsin into a 4 lane highway on the existing route in the Walworth Jurisdictional Highway plan or Smart Growth Plans or SEWRPC plans.

| Name                                    | Address  | D                       | ate  |
|---|--|-------------------------|--|
| RONOCO WELL                             | LEER Y GUS   | N 7525 COUN             | nate<br>1 TRY CUB, 53/2/8/9/   |
|   | -  |                         |  |
|   |  | -                       |  |
|   |  |                         |  |
| *************************************** |  |                         |  |
|   |  |                         |  |
|   |  |                         |  |
|   |  |                         |  |
|   |  |                         |  |
| *************************************** |  |                         |  |
| *************************************** | -  | *********************** |  |
|   | **************************************   |                         |  |
|   |  |                         |  |
|   |  |                         | The state of the s |
| *************************************** |  |                         |  |
|   |  |                         |  |
|   |  |                         |  |
|   |  |                         |  |
|   |  |                         |  |
|   |  |                         |  |
| -                                       | AND THE RESIDENCE OF THE PARTY  |                         |  |
| -                                       |  |                         |  |
|   |  |                         |  |
|   | Water and the Control of the Control |                         |  |
|   |  |                         |  |
|   |  |                         |  |

The undersigned residents and/or land owners of Walworth County hereby petition Walworth County and the Wisconsin Department of Transportation to not expand plans to make US Highway 12 between Elkhorn and Whitewater, Wisconsin into a 4 lane highway on the existing route in the Walworth Jurisdictional Highway plan or Smart Growth Plans or SEWRPC plans.

| Name<br>CPULL THORAS U | Address Date 1525 N. FARRAMM LN EUCH+N 8/11/09 |
|------------------------|--|
| TEFF DEVRIES JESUS     | W5665 LANCESHORE OR ELKHARN 08/11/09           |
| Chris Burtraw          | WSTH Evergrund Elbhon 8/11/09                  |
| Diane Firkus           | W5627 Lost nation Rd. Elthon 8-11-09           |
| Jane Nagen 1           | 24959 Paddock Dr. Elkhorn 08/13/09             |
|                        |  |
|                        |  |
|                        |  |
|                        |  |
|                        |  |
|                        |  |
|                        |  |
|                        |  |
|                        |  |
|                        |  |
|                        |  |
|                        |  |
|                        |  |
|                        |  |
|                        |  |
|                        |  |

**PETITION** 

The undersigned residents and/or land owners of Walworth County hereby petition Walworth County and the Wisconsin Department of Transportation planning committees to not expand US Highway 12 between Elkhorn and Whitewater, Wisconsin into a four lane highway on the existing route in the Walworth Jurisdictional Highway plan or Smart Growth Plans or SEWRPC plans.

| Juristicuonai riigiiway pian o          | I Smart Growin I lans of SE wild C plans   |                          |
|---|--|--------------------------|
| Name                                    | Address                                    | Date                     |
| Scoth & Maron                           | WSZ4) STOWORDER.                           | ElMon w 8/10/09          |
| Wancy B (peor                           | Mon 17497 Country                          | les Dr EKhorn WI 8/10/04 |
| RD Jacols                               | M X7497 COUNTRY                            | CLUP DP EIXHORN W 8-10-  |
| 1 denu Wilson                           | WS453 T, ppecano                           | reTRI Elkhan WI 8/10/1   |
| John Summers                            | 2 W5155 STErlingu                          | orth Ct. Elkhin 8/10/0   |
| MA Kafian                               | W5196 Jason Rd                             |                          |
| Jaid Newberg                            | N 7575 Country Plub<br>ND N 7414 CONSTRUTE | Elkharx Wi 8-10-09       |
| ROBERTLSplan                            | NO N744 CONSTRAIN                          | ELKHORE 8/10/09          |
| *************************************** |  | f (                      |
| \$4000000000000000000000000000000000000 |  |                          |
| *************************************** |  |                          |
| *************************************** |  |                          |
|   |  |                          |
|   |  |                          |
|   |  |                          |
|   |  |                          |
|   |  |                          |
| 7,                                      |  |                          |
|   |  |                          |
|   |  |                          |
|   |  |                          |

#### **PETITION**

The undersigned residents and/or land owners of Walworth County hereby petition Walworth County and the Wisconsin Department of Transportation planning committees to <u>not</u> expand US Highway 12 between Elkhom and Whitewater, Wisconsin into a four lane highway on the existing route in the Walworth Jurisdictional Highway plan or Smart Growth Plans or SEWRPC plans.

| Name<br>Daibais | Jeaff                                 | Address                                 | High     | LICHORA<br>BIDGE / DO   | (W)Dat                         | 8/18/00 |
|-----------------|---------------------------------------|---|----------|---|--------------------------------|---------|
| Venu Jos Kart   | D0196                                 | 6 Wats                                  | Loce Dr. | Elkhorn   | WI                             | 8/10/09 |
|                 |                                       | *************************************** |          |   | #***************************** |         |
|                 |                                       |   |          |   |                                |         |
|                 |                                       |   |          |   |                                |         |
| ,               |                                       |   |          |   |                                |         |
|                 |                                       |   |          |   |                                |         |
|                 |                                       |   |          | ***************************************   |                                |         |
|                 |                                       |   |          |   | ********                       |         |
|                 |                                       |   |          |   |                                |         |
|                 | , , , , , , , , , , , , , , , , , , , |   |          |   |                                |         |
|                 |                                       |   |          |   |                                |         |
|                 |                                       | *************************************** |          | THE ANGEL AND AND AND SET SECURITY SET SECURITY SET SHE SHE AND A SECURITY SET. |                                | -       |
|                 | 7.4                                   |   |          |   | ************                   |         |
|                 |                                       |   |          |   |                                |         |
|                 |                                       |   |          |   |                                |         |

#### PETITION

The undersigned residents and/or land owners of Walworth County hereby petition Walworth County and the Wisconsin Department of Transportation planning committees to <u>not</u> expand US Highway 12 between Elkhorn and Whitewater, Wisconsin into a four lane highway on the existing route in the Walworth Jurisdictional Highway plan or Smart Growth Plans or SEWRPC plans.

| Name                                    | Address                                 | Date ,                                 |
|---|---|--|
| Kendy Dricke                            | 45126 Stranbury Hill                    | 8/11/09                                |
| Shown Havan                             | W6031 Marines Hill Trail                | 8/11/09                                |
| Jaras arube                             | W5581 Plantation Rd.                    | 8/11/09                                |
| Jamey Newett                            | WSSS Z Briarwood Pd                     | 8-11-09                                |
| Molly Classul                           | 700 S. Wadpine Dr.                      | 8-11-09                                |
| San Fols                                | 4726 Potter Rd.                         | 8-12-09                                |
| Laina Hone                              | W5336 LAUDERNALE Dr                     | 8-12-09                                |
|   |   |  |
|   |   |  |
|   |   |  |
|   |   |  |
|   |   |  |
|   |   |  |
|   |   | ************************************** |
|   |   |  |
|   |   |  |
| *************************************** |   |  |
| *************************************** |   |  |
|   |   |  |
| 77                                      |   |  |
|   |   |  |
|   |   |  |
|   | .,,,,,,,,,,,,,,,,,,,,,,,,,,,,,,,,,,,,,, |  |

The undersigned residents and/or land owners of Walworth County hereby petition Walworth County and the Wisconsin Department of Transportation planning committees to not expand US Highway 12 between Elkhorn and Whitewater, Wisconsin into a four lane highway on the existing route in the Walworth Jurisdictional Highway plan or SmartsGrowth Plans or SEWRPC plans.

| Name<br>KoJhleen Stefanelli  | Address<br>N7072 Laj | Keshore Ave E | Date<br>Thorn WI                        | 8-12-0 |
|--|----------------------|---------------|---|--------|
| TONY STEFANELL.  | N 7072 CAKE          | SHORE AVE P   | Texton wi                               | 8-12·C |
|  |                      |               |   |        |
|  |                      |               |   |        |
|  | ~~~                  |               | *************************************** |        |
|  |                      |               |   |        |
|  |                      |               |   |        |
|  |                      |               |   |        |
|  |                      |               |   |        |
| and the state of t |                      |               | ********************                    |        |
|  |                      |               |   |        |
|  |                      |               |   |        |
|  |                      |               |   |        |
|  |                      |               |   |        |
| The second secon |                      |               |   | -      |
|  |                      |               |   |        |

#### PETITION

PETITION

The undersigned residents and/or land owners of Walworth County hereby petition. Walworth County an the Wisconsin Department of Transportation planning committees to not expand. US Highway 12 betwee Elkhorn and Whitewater, Wisconsin into a four lane highway on the existing route in the Walworth Jurisdictional Highway plan or Smart Growth Plans or SEWRPC plans.

| Name  | Address                    | Date                                    |
|---|----------------------------|---|
| Dan Jegerski  | N6916 Greenleaf Ct         | althorn, N 8/11/09                      |
| Therexa Jegorski  | 11                         | . (1                                    |
| CHRIS SPEAR C   | MG927 Greenleaf            | CF Elkhornall Elis                      |
| Ju Korke  | W5080 Mille lake Dr. 4Khom |   |
| You Spear   | 176927 Orealeas            | C+ EDKNOWN 8                            |
| -/  |                            |   |
|   |                            |   |
|   |                            |   |
| A100-11-020-12-02-12-02-12-02-12-02-02-02-02-02-02-02-02-02-02-02-02-02 |                            |   |
| *   |                            |   |
| ,   |                            |   |
|   |                            | *************************************** |
|   |                            |   |
|   |                            |   |
| -   |                            |   |
|   |                            |   |
| ***************************************                                 |                            |   |
|   |                            | -                                       |
|   |                            |   |
|   |                            |   |
|   |                            |   |
|   |                            |   |
|   |                            |   |
|   |                            | *************************************** |

#### PETITION

The undersigned residents and/or land owners of Walworth County hereby petition Walworth County and the Wisconsin Department of Transportation planning committees to not expand US Highway 12 between Elkhorn and Whitewater, Wisconsin into a four lane highway on the existing route in the Walworth Jurisdictional Highway plan or Smart Growth Plans or SEWRPC plans.

| Name                                    | Address                                 | Date      |
|---|---|-----------|
| Marion Braft                            | 7085 Laberline are                      |           |
| Casande & Pice                          | N7101 Lakeshore Ave                     | · 3//2/6x |
| Hestri Kumpetys                         | N7144 Callishor and                     | 8/12/09   |
| Thomas A. Bail                          | N7156 Lakeshote Ave                     | 8/12/09   |
|   | N7114 Lakedone Ave                      | 8/12/03   |
| Malle                                   | N7168 takeshare fre                     | 8-12-03   |
| STA Page                                | N7172 Lateshore Ave                     | 8-12-09   |
| Dennit Max                              | -N7176 Lakeshope Ave                    | 8-10-09   |
| Ganclose ()                             | 65071 clastrate CANE                    | 8-12-05   |
| Brenda Palmes                           | W5044 Clearwater Ln                     | 8-12-09   |
|   |   |           |
|   |   |           |
| *************************************** |   |           |
|   |   |           |
|   |   |           |
|   |   |           |
| ·                                       |   |           |
|   |   | :         |
|   |   |           |
|   |   |           |
|   | *************************************** |           |

#### PETITION

The undersigned residents and/or land owners of Walworth County hereby petition. Walworth County and the Wisconsin Department of Transportation planning committees to not expand. US Highway 12 between Elkhom and Whitewater, Wisconsin into a four lane highway on the existing route in the Walworth Lorindistical Highway the County Blonce or SUMPLE Or hope. Jurisdictional Highway plan or Smart Growth Plans or SEWRPC plans.

|   | Name     |              | Add     |               |               | Date , ,          |
|---|----------|--------------|---------|---------------|---------------|-------------------|
|   | Day      | Contis       | N6412   | Nothwood D.   | L Elkhorn     | 8/11/09           |
|   | Brp      | n Piwb       | 169/2   | Greenless c   | + N 16("      | 2/11/05           |
|   | Kem      | bug Kens     | N6996   | Northwood or  | Elthorn 742-4 | 8/11/09           |
|   |          | In Chierten  |         |               | Elkhorn       | 8/11/09           |
|   | mar      | y Leahy      | N6995   | Lakeshir      | Elkhorn       | 8/11/09           |
|   |          |              | 1       | S LAKESH      | _             | 8/11/09           |
|   | Maryles  | n Memmel     |         | LAKESHORE P   |               | EN 8/11-09        |
|   | O //     |              |         | akeshore an   |               | 4 1 1             |
|   | Char     | les Theashel | d N 70  | 12 Lebashe    | ze ave E      | Okhora 9/11/      |
|   | Rebec    | g George     | N 703   | 7 Lakeshore   | Ave Elk       | 53121 (horn 8/11/ |
|   | W        | #            | N7037   | Lakushore A   | 1e. Elichorn  | 8/11/09           |
|   | £/16     |              |         | MIPRETAKE DK. |               | 9-11-08           |
|   | Jef (    | Jannel       |         | MIDDLE LAKE   |               | 8/11/09           |
|   | Jet B    | ch.          | V6957   | Noth wood As. | FIKhorn       | 8/12/09           |
|   | Kalik    |              |         | Northward Dr. |               | 8/12/09           |
|   | 260      |              |         | lorthubod pr. |               | 8/12/09           |
|   | Euch Pet |              |         | thwood Dr.    |               | 8/12/09           |
| ( | 2/       | Gower 1      | 17025 4 | rkeshore Ave  | Elkhorn       | 8-12-09           |
| 1 | 1/       |              |         | echeretre     |               | 8-17-09           |
|   | Rand     | Breber 1     | W5060   | Cleanate      | Elphon        | 8-17-69           |
|   |          |              |         |               |               |                   |

The undersigned residents and/or land owners of Walworth County hereby petition Walworth County and the Wisconsin Department of Transportation to not expand plans to make US Highway 12 between Elkhorn and Whitewater, Wisconsin into a 4 lane highway on the existing route in the Walworth Jurisdictional Highway plan or Smart Growth Plans or SEWRPC plans.

| Name  | 04           | Address 1839 Division | EAST TOY Date    | 15 001   |           |
|-------|--------------|-----------------------|------------------|----------|-----------|
| 121   |              |                       |                  |          |           |
| 4/1   |              | of N 6088 Had         |                  |          |           |
| 1     | noted Fix    | 802 DYLAN             | DR ELRHORI       | 1W)      | 8/6/09    |
| Tol   | et Dword     | 2 W5071               | ES               |          | 8/4/09    |
| Kah   | A Halsch     | W 4945 CT             | y RollES         |          | 8/6/09    |
| CA    | M 1201       | W2935                 | Cty Rd ES        | FIXTON   | 8/6/0     |
| 1 lin | MEM          | W2299                 | ST Peids 8       | 15 TO17  | 8-6-09    |
| La    | wal Lift     | N1185 6               | she kure &       | WHER!    | 8/7/09    |
| TON   |              | W5312 CO              | •                |          | / /       |
| (May  | D BALL       | 17185 Rok             | choo Elkh        | ma 8     | 17109     |
| Luy   | - Jullet     | MITS) ELI             | KHORN, WI.       | 81       | 7/09      |
| Total | XI Inc       | W5048 f               | tAWIKIND         | 87       | 17/09     |
| GA    | Palter Suray | ranger N6626)         | Deffedel PSL ZLK | HORN SY  | 7/09      |
| led.  |              | 11899S                | .,               | /        |           |
|       |              | X64TE COBBRI          |                  |          | 13/09     |
| 10m   |              | V6702 Univers         |                  |          | 8-10-09   |
| DA    | 3 Parle a    | 14736 Pebble          | PR Ellchu        | rn out   | 8-10-09   |
| Cha   | & Schouteer  | Nogracia              | 40412            | Illeson. | JI 8-10-1 |
| DA    | UF McGe      | e N7073 LA            | KesHoreA         | Ve EIKH  | 1RN WIS   |
|       |              | US039 Cty Hw          |                  |          |           |
| 7 mis | the solve    | NU631 Stallma         | n Ry Elklor      | n 8/     | 10/09     |
|       |              |                       |                  |          |           |

**PETITION** 

The undersigned residents and/or land owners of Walworth County hereby petition Walworth County and the Wisconsin Department of Transportation to not expand plans to make US Highway 12 between Elkhorn and Whitewater, Wisconsin into a 4 lane highway on the existing route in the Walworth Jurisdictional Highway plan or Smart Growth Plans or SEWRPC plans.

| Name   | Address                                 |   | Date    |          |
|--|---|---|---------|----------|
| William Vincent  | Elkh                                    | end                                     | 8~      | 8-09     |
| Donald & Lubada  |   | TYRUH-ELL                               |         |          |
| allen a Rochwell   | C 164778                                | BTIER BS EL                             | MOEN    | 8-8-08   |
| William & Spears   | W5240                                   | PLANTATIONRO                            | ELKHOEL | 8-08-09  |
|  | W 5150                                  |   |         |          |
| to Jaun Pegh   | 45127                                   | Howkhunda                               | - Rd.   | 9 Hug 09 |
|  |   |   |         |          |
| and well-belong the hypothologic or could not ever an extend by proving from could arrive the set and make an prime or house per   |   |   |         |          |
|  |   |   |         |          |
|  | -                                       |   |         |          |
|  | *************************************** |   |         |          |
|  |   | vaquantananananananan                   |         |          |
|  |   |   |         | ~~~~     |
|  |   |   |         |          |
| ability and the state of each to this count for the first the state of |   | ######################################  |         |          |
|  |   |   |         |          |
|  |   | *************************************** |         |          |
|  |   |   |         |          |
|  |   |   |         |          |
|  |   |   |         |          |
|  |   | ***************                         |         |          |
|  |   | ******************                      |         |          |

#### **PETITION**

The undersigned residents and/or land owners of Walworth County hereby petition Walworth County and the Wisconsin Department of Transportation planning committees to not expand US Highway 12 between Elkhorn and Whitewater, Wisconsin into a four lane highway on the existing route in the Walworth Jurisdictional Highway plan or Smart Growth Plans or SEWRPC plans.

| Name          | Address                             | Date      |
|---------------|-------------------------------------|-----------|
| Thomas Diffe  | The NEOCE Prairie A. ElKhorn        | 7/6/09    |
| Long and fine |                                     | 8/6/09    |
| Sy Rk         | year N7421 COUNTRY CLYB             | DR 8/6/09 |
| Join Is Sto   | war W5229 Surpovad Dr. #107         | 8/6/09    |
|               | £ 1. £37                            | 8-6.09    |
| Sim & boul    | 11 #39                              | 8-6-09    |
| Brad OF       | 500 W 5229 Surperod # 108           | 8-6-09    |
|               | wont W5229 Suparood # 107           | 8-6-09    |
|               | Olym W5279 Surfwood # 108           | 8-6-09    |
|               | Doeolyf w 6229 Sugerood # 39        | 8-6-09    |
|               | elkeli 125639 COOLHILL              | 8-6-09    |
|               | ANIOT WS639 COOL HILL PD.           | 8.6.59    |
| PILL IZ       | of the colours will be              | 8.6.69    |
| Louise Men    | 10006 Prairie Ot                    | 8/4/09    |
| ANOULA        | AME WEST ONLY ON CH                 | 8/7/09    |
| adreine       | Louish N7160 Rendeal St.            | 8/7/09    |
|               | EMAN 125 S. LINCOLN St. EIKHOYN     | 8/7/09    |
| Markie Schn   | nid+ WS580 Lost Nation Rd. Ellchorn | 8/8/09    |
| Liana Green   | w7714 West Shore Dr Eikhorn 1       | . 1       |
| L. 15.0       | 205 Turtle Creek Dr. Pelavar        | 8/8/09    |
| - 1           | metizak koyigmeadan hark 131 Marier |           |
|               |                                     |           |

#### **PETITION**

The undersigned residents and/or land owners of Walworth County hereby petition Walworth County and the Wisconsin Department of Transportation planning committees to not expand US Highway 12 between Elkhorn and Whitewater, Wisconsin into a four lane highway on the existing route in the Walworth Jurisdictional Highway plan or Smart Growth Plans or SEWRPC plans.

| Name                                    | 2 2 4 0                                 | Address           |  | Date         |
|---|---|-------------------|--|--------------|
| Ju                                      | m) & heles                              | 5549 Octo Par     | rk Rd  | 8-10-09      |
| Bu                                      | il forni                                | W4945 B. Ed       | VES.   | 8-10-09      |
| Paste                                   | V.F. Dumek                              | W4975 CTY RI      | n E9   | 8-10-09      |
| Robert                                  | TA. Schueid                             | or W4945 CTY      | RdES#3   | 7 8/10/09    |
| my                                      | -2-                                     | N7445 Course      | T CLUB<br>DRWE   | 8/10/09      |
| Corni                                   | SDunek                                  | 2/ 4945 Cty Rd &  | 8+218  | 8/10/09      |
| Warn                                    | me Winnell                              | - #165 Willow     | Run  | 8:/10/09     |
| Sull                                    | 1 minimula                              | W4945074 801-5#   | 772  | 8/10/09      |
| Antum                                   | Chamber                                 | N 7536 Redge      |  | tewate 8/10/ |
| Becniste                                | te Divane                               | 17455 Country (1) | DC   | 8/10/09      |
| Elemor                                  | Valuassori N                            | 17454 Country (   | 7. Dr  | 8/10/09      |
|   |   |                   | and the state of t | 7            |
| *************************************** |   |                   |  |              |
|   | *************************************** |                   | ***************************************  |              |
| *************************************** |   |                   |  |              |
| *************************************** |   |                   |  |              |
|   |   |                   |  |              |
|   |   |                   |  |              |
|   |   |                   |  |              |
|   |   |                   |  |              |
| *************************************** |   |                   |  |              |
| -                                       |   |                   |  |              |

The undersigned residents and/or land owners of Walworth County hereby petition Walworth County and the Wisconsin Department of Transportation planning committees to not expand US Highway 12 between Elkhorn and Whitewater, Wisconsin into a four lane highway on the existing route in the Walworth Jurisdictional Highway plan or Smart Growth Plans or SEWRPC plans.

| Name<br>Carol Hanson | Address<br>N 7694   | Rendell Dr.        | <b>Date</b> 8 - 6 - 09 |
|----------------------|---|--------------------|------------------------|
| Clarence Hanse.      |   | Rendellar          | 8-6-09                 |
| Betty Brose          |   | leasant Pt. Circle | 8-6-09                 |
| Karle Gentle         | WSONG T   | ippocaree          | 8/8/09                 |
| Jan Baker            |   | Juson Dr.          | 8/8/09                 |
| Jan W. Skepi         | End 60 443  |                    | 8/8/09                 |
| Marle Dent           | L .   |                    | 8/8/09                 |
| Carl Lockhan         |   |                    | W. 8/8/09              |
| Brail Parks          | N7679 a   | TAVE SULHANN       | 8/8/09                 |
| Riled M. Sousann     | W5397   | CocutyBlA Elkhorm  | 8/9109                 |
|                      |   |                    |                        |
|                      |   |                    |                        |
|                      |   |                    |                        |
|                      |   |                    |                        |
|                      |   |                    |                        |
|                      |   |                    |                        |
| i d                  |   |                    |                        |
|                      |   |                    |                        |
|                      | waa 1994 1995 in 1995 ah 1997 1994  |                    |                        |
|                      | eat-dui, aux printifiche des diffs septimistiering der ein de tie den prinsipulie dug ett mit oppen |                    |                        |
|                      |   |                    |                        |
|                      |   |                    |                        |

PETITION

The undersigned residents and/or land owners of Walworth County hereby petition Walworth County and the Wisconsin Department of Transportation planning committees to not expand US Highway 12 between Elkhorn and Whitewater, Wisconsin into a four lane highway on the existing route in the Walworth Jurisdictional Highway plan or Smart Growth Plans or SEWRPC plans.

| Name                                    | Address                                 |   | Date                                    |
|---|---|---|---|
| Met beling                              | W5427 TERRITOR                          | IA/ ELKHERN   | 8-6-09                                  |
| Kenny C-                                | W5037 Middlake                          | ls Elkhow   | . 8-6-09                                |
| I Cherry                                | 10 EBERGERAGE                           | To doe  | 1 8-6-09                                |
| Dand Peardon                            | NS860 US Hwy 12                         | ELKHORN   | 8-6-09                                  |
| Mr. S. Bromlal                          | 219 KNOLL RD.                           | WALWORTH  | 8-6-09                                  |
| Savid Cleveland                         | N7446 BAY DR                            | ELKHOEN WI  | 8-6-09                                  |
|   |   |   |   |
|   |   |   |   |
|   |   | 190 de 2000 de 100 de 200 de 200 de 1900 de 1 |   |
|   |   |   |   |
|   |   |   |   |
|   |   |   | *************************************** |
|   |   |   | ~~~                                     |
| *************************************** | *************************************** | ***************************************   |   |
| *************************************** |   |   | **********                              |
| *************************************** |   |   | *******                                 |
|   |   |   |   |
|   |   |   |   |
|   |   | ***************************************   | ***************                         |
|   |   |   |   |
|   |   |   |   |
|   |   | ************  |   |

#### **PETITION**

The undersigned residents and/or land owners of Walworth County hereby petition Walworth County and the Wisconsin Department of Transportation planning committees to not expand US Highway 12 between Elkhorn and Whitewater, Wisconsin into a four lane highway on the existing route in the Walworth Jurisdictional Highway plan or Smart Growth Plans or SEWRPC plans.

| Name                   | Address                   | Date            |
|------------------------|---------------------------|-----------------|
| May to las kanga)      | 2 WIZOZ LAWDERDALE DE     | . 8-6-09        |
| Jakar ban Ka           | neles W520 Louvenoage Pro | 5/6/9           |
| Bil Delix              | USA/STANdoville UR        | 7/6/19          |
| En John John           | W (191 Landerland         | 4/6/09          |
| CHindernan             | WSMI Lande Lale           | 8/6/09          |
| Maira Nzien            | WS#79 Lauderdak Dr.       | 8/6/09          |
| June Clarky            | W5219 LAUJERABLE F        | M. 8/6/09       |
| 24 Bich                | W5225 Laurendale J        | 04 8/6/09       |
| A. Dez                 |                           |                 |
| MAR J.M.               | ) 45231 LAGRADACE DA      | 53121 8/6/09    |
| 9,6,350 /              |                           |                 |
| Carmen Veatter         | gh N1763- ASTA DR. E.CKE  | 1000 9/E/03     |
| Thomas les Storto      | N7762 ASTA DE ELKHOR      | N 8/6/69        |
| Donna Mahaffey         | L N7748 Asta DR. ELKI     | tORN 8-6-09     |
| John Mahelle           | N 7798 ASTADR. ELK        | hoRN 8-6-09     |
| The Out !              | N7724 Asta Dr GK          |                 |
| Debba Maron            | N7724 Asta Dr. Elk        | herm 8-6-09     |
| Geraldine Van De Kreke | W 5171 Landerdale Dr. E   |                 |
| Char Willard           | 642 4110 X Mysey 8 4781   | Oil span 8-6-08 |
| Ive McKeska            | 7683 Rendell Dr. Elkhorn  | 8/1/09          |
|                        | W5179 Lauderdale Dr.      | Elkhur 8/2/09   |
|                        |                           |                 |

#### **PETITION**

The undersigned residents and/or land owners of Walworth County hereby petition Walworth County and the Wisconsin Department of Transportation to not expand plans to make US Highway 12 between Elkhorn and Whitewater, Wisconsin into a four lane highway on the existing route in the Walworth Jurisdictional Highway plan or Smart Growth Plans or SEWRPC plans.

| Name   | Address  |  | Date                                    |
|--|--|--|---|
| Dakleight Total                                | Rya W5428 Lua  | derdale Drz. Fall  | 870                                     |
| - Doler w podlay                               | w 5324 Landordale  | Dr. Edinous  | 53/2/<br>WD 34403                       |
|  | N 5324 Landerdale  |  |   |
| Otto Swim W 53                                 | 39 Lander Late Dr  |  |   |
| Gail + Rill Rin                                | um W 5342 J  | an derdale Dr  | Elfan 53/3;                             |
| BU REM   | resp d   | ( <  | / <                                     |
| Lewi Mesoniel                                  | L W5354 Ja   | usterdale No.  | 11 53121                                |
| Steve meornic                                  | K W5354 Ja   | usholale A   | 11 53121                                |
| Ed Judyg ?                                     | WS358 L  | auderdale  | Drive                                   |
| GIZ Susurer                                    | - W5162 L  | suderoble D  |   |
| Javy Swam                                      |  | 1. //  | *************************************** |
| Year Bupusu                                    | 5 W5767 8  | Hondale  | Dr. 11                                  |
| /  |  |  |   |
|  |  |  |   |
| межен профессов дисова ободора д посам в вести | ***************************************  | **************************************   |   |
|  |  | MAN A 1944 Book of the state of |   |
|  |  |  | *************************************** |
|  | # ### NOTE OF THE OWN PROPERTY OF THE OWN PROP | OF COME OF STREET OF STREE |   |
|  |  |  |   |
|  |  | TO ADMINISTRAÇÃO SE  |   |

The undersigned residents and/or land owners of Walworth County hereby petition Walworth County and the Wisconsin Department of Transportation planning committees to not expand US Highway 12 between Elkhorn and Whitewater, Wisconsin into a four lane highway on the existing route in the Walworth Jurisdictional Highway plan or Smart Growth Plans or SEWRPC plans.

| Name                                    | Address                                  |   | 1 - 1        | Date   |
|---|--|---|--------------|--|
| Million Czenzy                          | w. W5279 X                               | swerdel                                 | Drue 8       | 18/02  |
| Bruce Bariman                           | ~ W5272 /a                               | udordal                                 | EDr          | 8/8/2009   |
| Mut Police                              | W 5291                                   | 11                                      | ((           | 8-8-09   |
| Kleft Hom                               | W5308                                    | 11                                      | 11           | 8-8-09   |
| Wille Golde                             | 45292                                    | 11                                      | //           | 8-8-09   |
| Kirlin David                            | W5746 North                              | Dr., Elkh                               | orn WI       | 8-9-09   |
| Schard A Coutland                       | W 5273 LANDE                             |   |              |  |
|   |  |   | •            |  |
|   |  |   |              |  |
|   | 2011 1 1 1 1 1 1 1 1 1 1 1 1 1 1 1 1 1 1 |   | ************ |  |
|   |  | ******                                  |              | and an extend for an entry are all the contract of the contrac |
|   |  | *************************************** |              |  |
| *************************************** |  |   |              |  |
|   |  |   |              |  |
|   |  |   |              |  |
|   |  |   |              |  |
|   |  |   |              | ~~~~   |
| ****                                    |  |   |              | nga. 45-linkah ko ta ka ka ka ka ka ka ki ali ali ali ali ali ali ali ali ali al   |
|   |  |   |              |  |
|   |  |   |              |  |
|   | ***************************************  |   |              |  |
|   |  | *****                                   |              |  |
|   | <u></u>                                  |   |              |  |

PETITION

The undersigned residents and/or land owners of Walworth County hereby petition Walworth County and the Wisconsin Department of Transportation planning committees to not expand US Highway 12 between Elkhorn and Whitewater, Wisconsin into a four lane highway on the existing route in the Walworth Jurisdictional Highway plan or Smart Growth Plans or SEWRPC plans.

| Name  | Address   |                 | Date                                  |
|---|---|-----------------|---------------------------------------|
| Ullin S Haffel  | WS327   | Pelble Beach Dr | 8/06/09                               |
| Albein & Hold Mounce Schul  | ke) W5335-  | PebblaBead a    | 8/06/09                               |
| Susan Trihu   | W5331   | Pebble Brach    | Dr 8-06-09                            |
| ***************************************   |   |                 |                                       |
|   | of direct all server or arrangement are for direct and the direct and the server are specific |                 | · · · · · · · · · · · · · · · · · · · |
|   |   |                 |                                       |
|   |   |                 |                                       |
|   |   |                 |                                       |
| to co for, as any even submitted that the product of transfer for the stand of the form of filly of transfer transfer |   |                 |                                       |
|   |   |                 |                                       |
|   |   |                 |                                       |
|   |   |                 |                                       |
|   |   |                 |                                       |
|   | ***************************************   |                 |                                       |
|   |   |                 |                                       |
|   |   |                 |                                       |
|   |   |                 |                                       |
|   |   |                 |                                       |
|   |   |                 |                                       |
|   |   |                 |                                       |

#### **PETITION**

The undersigned residents and/or land owners of Walworth County hereby petition Walworth County and the Wisconsin Department of Transportation to not expand plans to make US Highway 12 between Elkhorn and Whitewater, Wisconsin into a 4 lane highway on the existing route in the Walworth Jurisdictional Highway plan or Smart Growth Plans or SEWRPC plans.

| Name              | Address           | Date         |        |
|-------------------|-------------------|--------------|--------|
| Tatel             | W5286 PERSLO      | Bospille.    | 7/8/09 |
| Low Gianter       | W5286 Poblisi     | BEACH Dr.    | 8/8/09 |
|                   | 10W5267 Pette     |              | 8/8/09 |
| - 1/ / //// /NIVI | al 10 BZG PEB     | A .          | 8/8/09 |
| Ju Maximolem      | enver W5263 Pebbl | Black Dr.    | 8 8 09 |
| /\                | 115063 Call       |              | 8 8 09 |
| Mile Kahle        | W5263 COUR        |              | 8-8-09 |
| (This Scholl      | W529Z Coc         | rt Cons      | 8-8-09 |
| LA Doer           | - W5210 Page      |              | 8-8-09 |
| 260 ange          | el wood Men       |              | 3-8-09 |
| Joli Cens         | D WSDAI COM       | int Ln. 8    | 5-8-09 |
|                   | in WSD43 Con      |              | -8-09  |
|                   | yamo W 5251 CA    |              | 8-09   |
|                   | ha W5289 Pelo     |              | 818/09 |
|                   | Ten W 5270 Pes    |              | 8/8/09 |
|                   | NCASTER W5270,    |              |        |
|                   | WSZTY Feffle      |              | 8/8/09 |
|                   | 100274 Felle      |              | 8/8/09 |
| . /               | W5243 Pebble      |              | ' /    |
|                   | W5243 Pepple Bear |              | 8/8/09 |
| Susan Sour        | W5281 Pelible Bro | get Drie     | 8/9/09 |
| Mrchant Spo       | di w 5281 Pell    | e fach prive | 8/9/09 |
|                   |                   | 1            |        |

PETITION

The undersigned residents and/or land owners of Walworth County hereby petition. Walworth County and the Wisconsin Department of Transportation to not expand plans to make US Highway 12 between Elkhorn and Whitewater, Wisconsin into a 4 lane highway on the existing route in the Walworth Jurisdictional Highway plan or Smart Growth Plans or SEWRPC plans.

| Name   | Address                   |                | Date        |               |
|--------|---------------------------|----------------|-------------|---------------|
| Julia  | Kuffet 834 Swee           | Thrias Or. E   | Elkhour, W. | 8/6/09        |
| Claret | et Mayou 18 west 5        | 7 4            | Elkhrin wi  | 8/6/09        |
|        | Jandel W554               |                |             |               |
| Joa    | n Gandel 849              | Sweetbrian     | Elkhorn     | 101 8/6/09    |
|        | t Blakesley               |                |             |               |
| Wie    | la Vanter Vous -          | - W 5385 [     | Boywood     | 9. EK -8-6-6  |
|        |                           | 508 Pa         |             | hhora 8/6/0   |
|        | ,                         | aguired ane    | Eekk        | m,WI 8/6/0    |
| ٧.,    |                           | 10 S, Edwar    |             | Genera 8/6/0  |
| B      | thy Hedgerock             | 817 Ryon       | Pono El     | Choise WI     |
|        | the melahn 4              |                |             | han u.        |
| ble    | line Borrow W.            | 5424 Ymen      | Clph        | our wi        |
| Be     | inice Popysa w            | 5320 Tupp      | uno Ell.    | <u>Gi</u>     |
| ma     | igaset Heller W.          | 1955 Creek     | Rat Belan   | reany WI      |
| Max    | me Dould . 206            | Potler Rd      | to Elk      | hom Wi        |
| Sal    | ule 17,6ht 1238           | William &      | t Sake      | Denera / blog |
| Sey    | the and Ed Soremon N      | 18011 Surfevos | Dr. Cekle   | our Wi 9/409  |
| Aelo   | Sept P                    | B1             | Elkh        | ou WI         |
| Kuly   | If Suc 7                  | BY             | Elkhon      | Wi            |
| Catty  | I Six ?<br>By S. Kaleta W | 5285 Pebble    | Beckler El  | block +       |
| 11/1   |                           | 92 Court W     | FIKhorn     | 14/2 8/6/2    |

The undersigned residents and/or land owners of Walworth County hereby petition Walworth County and the Wisconsin Department of Transportation to not expand plans to make US Highway 12 between Elkhorn and Whitewater, Wisconsin into a 4 lane highway on the existing route in the Walworth Jurisdictional Highway plan or Smart Growth Plans or SEWRPC plans.

| Name Address Date Spling M 8/9/0 Supplies Studies, M 8/9/0 Muday Kelle W5952 Lake WOOd Circle Elkhorn 8/10/09 |
|---|
|   |
|   |
|   |
|   |
|   |
|   |

#### **PETITION**

The undersigned residents and/or land owners of Walworth County hereby petition Walworth County and the Wisconsin Department of Transportation to not expand plans to make US Highway 12 between Elkhorn and Whitewater, Wisconsin into a 4 lane highway on the existing route in the Walworth Jurisdictional Highway plan or Smart Growth Plans or SEWRPC plans.

| Name                                    | Address                             | Date                                    |   |
|---|-------------------------------------|---|---|
| WAYKE                                   | GRABONSKI WY951 PLIAINNT LAKIRS     |   | 8-7-09  |
| Magd                                    | don'M shaunderg 45873 Bat 1/1 Sp.   | ٤                                       | 3-7-09  |
| No                                      | ma Ma See N7073 Lakestore Av        | 2                                       | 8-7-09  |
| K                                       | nen Fulbright Andus 17622 US Hung 1 | 12                                      | 7-7.09  |
| Jo                                      | In M. Anderson N7622 U.S.H.         | vy 12                                   | 8/8/09  |
|   |                                     |   | ( /   |
|   |                                     |   |   |
|   |                                     |   |   |
|   |                                     | .,,,,,,,,,,,,,,,,,,,,,,,,,,,,,,,,,,,,,, |   |
| *************************************** |                                     | *************************************** | emprovide ya musen u samun samun samun ya |
|   |                                     | **********                              |   |
| ***********                             |                                     |   |   |
|   |                                     |   |   |
| ***********                             |                                     | ***                                     |   |
|   |                                     | ~~~~                                    |   |
|   |                                     |   |   |
| ***********                             |                                     | -                                       |   |
| -                                       |                                     |   | ****  |
|   |                                     | aran'ny makana arapa jiraka arapa       |   |
|   |                                     |   |   |
| *******                                 |                                     |   |   |
|   |                                     |   |   |

#### **PETITION**

The undersigned residents and/or land owners of Walworth County hereby petition. Walworth County and the Wisconsin Department of Transportation planning committees to not expand. US Highway 12 between Elkhorn and Whitewater, Wisconsin into a four lane highway on the existing route in the Walworth Jurisdictional Highway plan or Smart Growth Plans or SEWRPC plans.

|   | Name  | Address  |  | Date          |
|---|---|--|--|---------------|
|   | Carl I. Homan   | W5086 Farm Village Ln, E   | Ithora, WI   | 8-8-09        |
|   | Carreline J. Hona   | n 45086 Farm Vig. Zm. E  | Elkern WI  | 8-8-09        |
|   | Ruhard Zupan  | W5090 FarmVillageLA  | - ElKhorn W  | 8.8.09        |
|   | Kimberly Zupan  | ) WS090 Form Village   | LN ETKHONN 1   | t 8-809       |
|   | JON LINDNER   | W5069 FARM VILLA   |  |               |
|   | Thomas Bushey   | W5042 FARM VILLAGE LAN   | VE ZIKHOW,   | WI 8-8-09     |
|   | Parallade.  | W5042 Farm 1/1/lage of   | me Elkhorn,  | Wt 8-8-09     |
|   | Dandwon   | WSOS8 Farm Villa   |  |               |
|   | Hany Fogast   | W5033 FARM VILLAGE   |  |               |
|   | Sugar m Back  | as W5033 Farm Village  | Ln ElKhor  | n, WI 8/10/00 |
|   | John a Unnes  | y W5033 Farm Village.<br>N8517 TAMARACK RI   | ) WHITEWATE  | NZ 8/10/69    |
| 6 |   |  |  |               |
|   |   |  |  |               |
|   |   |  |  |               |
|   |   |  |  |               |
|   |   | ######################################   |  |               |
|   |   | and to distribute the state of the distribute for more belongs to the sound of articles to the sound one, because  |  |               |
|   | ***************************************   |  | Note that the state of the stat |               |
|   | der still der belande. So der fill fill der die der betreigt der stadt die vor plante deuen de betreit der verg | them will be the stiffed to the size for the state to the state of the | **********************   |               |
|   |   |  |  |               |
|   |   |  |  |               |
|   |   |  |  |               |

### La brans 8-10 @ 7:00 pm

#### **PETITION**

The undersigned residents and/or land owners of <u>Walworth County</u> hereby petition Walworth County and the Wisconsin Department of Transportation to not expand plans to make US Highway 12 between Elkhorn and Whitewater, Wisconsin into a 4 lane highway on the existing route in the Walworth Jurisdictional Highway plan or Smart Growth Plans or SEWRPC plans.

| Name   | Address            |   | Date                          |   |
|--|--------------------|---|-------------------------------|---|
| Jana Dil Lucy  | W1977 Form         | Willage F.  | Tkhocs                        | 88-09                                   |
| Willia Blh.  | WY977 Farm         | 1/1/gro La. E   |                               | 8-8-99                                  |
| With P. g  | 6 64982 FARM       | Druse La  | ECHANN                        | 8/4/09                                  |
| Sur Danfort  | B W 4983 Farm ?    | Ila In 9  | Ellhon                        | 8/8/09                                  |
| Custho   | Sun 14954 Fan      | mVilia &  | Ellehn                        | 8/8/09                                  |
| Richall  | ohnson W4853 Ste   | gale Clases   | Weg                           | 8/8/09                                  |
| Stelle ID  | legs W4954 Fa      | m Villa   |                               | 8-8-09                                  |
| Day Bearing  | WAGTI FARM VILL    |   |                               | 8-9-09                                  |
| Catherine  | Bischoff W4        | Ul FARUVICE   | AGE                           | 8-9.09                                  |
| MICHAEL KI   | annos w4841 57     |   | HASE W                        | 4 8-9-09                                |
| Di Drause  | N7829 Paddock      | k S/1   | ***************************** | 8-9-09                                  |
|  | Cuy760 Stage Chase |   |                               |   |
| (Barbare Fre   | ensett N4760Stea   | gle Trastak   | hornus                        | 31218-9-09                              |
| / /  |                    | *   |                               |   |
|  |                    | D-00-1000 to 100-01 00-00 00 00-00 00 00-00-00-00-00-00-00- |                               |   |
|  |                    |   |                               |   |
| 1  |                    |   |                               |   |
|  |                    |   |                               |   |
|  |                    |   |                               |   |
|  |                    |   | ***********************       | *************************************** |
| elican file sibili sibili di di fili filologia sacari di rumas des que a sifrancel esculos del filidore destinaçõe |                    | ****************  |                               |   |

The undersigned residents and/or land owners of Walworth County hereby petition Walworth County and the Wisconsin Department of Transportation planning committees to not expand US Highway 12 between Elkhorn and Whitewater, Wisconsin into a four lane highway on the existing route in the Walworth Jurisdictional Highway plan or Smart Growth Plans or SEWRPC plans.

| Name<br>Probet Belle 4   | Address<br>So13 | Robinson Dr EM   | Date 8-06-07                            |
|--------------------------|-----------------|--|---|
| Africa Baker W78500      | es Huy          | 12, Elkham W TS3121  | 8-6-09                                  |
| Michael Baker W5015      | Robins          | in Dr El Khon Wis  | 8/6/09                                  |
| Paul Bakes N7850         | 45              | 1á Elkhorn Wis   | 8/6/09                                  |
| Sym Sheere W 5666        | Huy             | 2, whitewater WI   | 816109                                  |
| Magner Grece W.          | 760 V           | az 12, whenster Wi   | 8-6-09                                  |
| Robert M. Eushwar        | M-53            | 110-45 How 12 allion,  | N. 8-7-09                               |
| Buce R. Hought gs. W     |                 |  |   |
| John W Mongan N7843      | Hwy             | 2 Elkhorn, WI 5313   | 1 Aug 8,2009                            |
| Mr flu 4580              | Huy 1           | z whence wis   | 519 Deg \$209                           |
| David W. Himsel W5288    | Territ          | oriel Rd Elkhern WI  | 3121 Aug. 8. 2009                       |
| Grand Hims C V.          | 5288            | Territorial EIKH   | era WI Augusto                          |
| Cin Schimel fengy wistor | Tem;            | bonal Rd Elthorn   | , W/ Aug 8,09                           |
| Z Llight WS              | 30070           | MATORIACRO ELKHON  | 1 WI 8-8-09                             |
|                          |                 |  | auroremandowodowanesser-                |
|                          |                 |  |   |
|                          |                 |  | 0.0000000000000000000000000000000000000 |
|                          |                 |  |   |
|                          |                 |  |   |
|                          |                 |  |   |
|                          | **********      | nde Mil tribulguro fronci fra Giliozay nilo figlia aresend di diductur |   |

#### **PETITION**

he undersigned residents and/or land owners of Walworth County hereby petition. Walworth County and be Wisconsin Department of Transportation to not expand plans to make US Highway 12 between Elkhorn and Whitewater, Wisconsin into a four lane highway on the existing route in the Walworth Jurisdictional lighway plan or Smart Growth Plans or SEWRPC plans.

| Name              | Address            | Date                |
|-------------------|--------------------|---------------------|
| Dordhea K Jarl    | & W5228 STEWART DI | 2 8/2/09            |
| JESSE + KAREN     | LIWRENCE W523      | S LAUDERDALE 8/2/09 |
| JEFF BLUHAL       | N 7885 US HOY/Z    | 8/3/09              |
| AdoLp HPiek       | W5206 Ido H        | 96L Ln 8-3-69       |
| MONTE J. WILKOW   |                    | 112. 08/8/009       |
| Paulifnitleonskie |                    | 8/8/09              |
| Fina day          | W5059 Refurem      | an 8/9/69           |
| Charl Schwatzer   | N8490 MJ HM        | 14 8-9-09           |
| Jupu Ehweitzer    |                    |                     |
| LATINGUE JAQUINE  | N8136 ROSE 1       | REACE 8-9-09        |
| Mine Smith        | 1 - 1              | 141267 8-9-09       |
| Dordon Smilk      |                    |                     |
| Atter Smith       | N8198 US HI        |                     |
| TRUIA Doubt       | N8198 USH          | N12 8-10-09         |
|                   |                    |                     |
|                   |                    |                     |
| 17                |                    |                     |
|                   |                    |                     |
|                   |                    |                     |
|                   |                    |                     |

#### **PETITION**

The undersigned residents and/or land owners of Walworth County hereby petition. Walworth County and the Wisconsin Department of Transportation planning committees to not expand. US Highway 12 between Elkhorn and Whitewater, Wisconsin into a four lane highway on the existing route in the Walworth Jurisdictional Highway plan or Smart Growth Plans or SEWRPC plans.

| Name              | Address                 | Date      |
|-------------------|-------------------------|-----------|
| ALEX J. MAUGANO   | WSZSI COURT LN          | 8/7/09    |
| MARK F. CURCIO    | W5291 COURT LN          | 8/7/09    |
| NORINA M JANNO    | W5229 SURFWOOD #45      | 8/7/09    |
| STEPHEN C. MAC    | S WSDSS COURT IN.       | 8/7/09    |
| Steven G Angiler  | i Wsaya Court Lu        | 8/7/09    |
| PAUL KLASSMAN     | WSZSZ PEBBIE COVET      | 8/7/9     |
| Richard Schoultz  | N 75 22 STEPLING WORDTH | or 8/9/09 |
| BONNIE Schoultz   |                         |           |
| Marisa Lancaster  | W5270 Pebblebeach Dr    | 8/9/09    |
| John Lancasta     | W5210 Repble beach Dr   | 8/9/09    |
| Cherisse Faflik   | W5270 Pebblebeach Dr    | 8/9/09    |
| CATHY MAES        | 65255 Count IN          | 8/9/09    |
| Mary Ann ODonnell | W5290 Court Ln.         | 8/9/09    |
| John ODonnell     | W5290 Court Ln.         | 8/9/09    |
| Carole O'Donnell  | WS290 Court 2N          | 8/9/09    |
|                   | W5290 Court Lu          | 8/9/09    |
| David Fairbur     | nw5259 Court LN         | 8-9-09    |
|                   | in W5259 court LN       | PD-P-8    |
| Katelyn Fairburn  | W5259 COURT LN          | 8-9-09    |
|                   | W5259 Court LA          | 8-9-09    |
| MORENT MARG W.    | 5229 LUNFWOOD # 31      | 8-9-09    |

#### **PETITION**

The undersigned residents and/or land owners of Walworth County hereby petition Walworth County and the Wisconsin Department of Transportation to not expand plans to make US Highway 12 between Elkhorn and Whitewater, Wisconsin into a 4 lane highway on the existing route in the Walworth Jurisdictional Highway plan or Smart Growth Plans or SEWRPC plans.

| Name   | Address  | Date   |         |
|--|--|--|---------|
| Savid Nor  | Jeff W5253 Pebbe L   | Beach Ds.  | 9-15-09 |
| Bonnie Mo  | rdentalk W5253 Pelle   | Beach Dr.  | 9-15-09 |
| Bibel BA   | Reef QW 5064 Ro  | BiNSON Dr.   | 9-15109 |
| Sopn Rad   | , WED64 BOB;   | usan DA-   | 9-15-09 |
|  |  |  |         |
|  |  | a to the section was allowed that the section of th |         |
| ***************************************  |  |  |         |
|  |  |  |         |
|  |  |  |         |
|  |  |  |         |
|  |  |  |         |
| *******************************  |  |  |         |
|  |  |  |         |
|  |  |  |         |
|  | and the state of t |  |         |
| All the desired the design appropriate to the second process are second as desired to the second second second |  |  |         |
| *  |  |  |         |
|  |  | 18 84 11 00 7 100 14 18 18 18 18 18 18 18 18 18 18 18 18 18  |         |
|  |  |  |         |

The undersigned residents and/or land owners of Walworth County hereby petition. Walworth County and the Wisconsin Department of Transportation planning committees to not expand. US Highway 12 between Elkhorn and Whitewater, Wisconsin into a four lane highway on the existing route in the Walworth Jurisdictional Highway plan or Smart Growth Plans or SEWRPC plans.

| Name     | Address   | Date         |
|----------|---|--------------|
| This !   | Jam 1775 Fagle De Lake Geneva                                   | 8-31-09      |
|          | Fouris N7232 Care Elkhoun                                       | 8-31-09      |
| 3 Live   | Klopp 3508 Midvaled & Jenorulla                                 | 8/31/09      |
| [ ] hull | W5002 FORM VILLAGE (ON E) Khorn, WZ                             | 9/2/69       |
| Nelissa  |   | 914109       |
| Varely   | n Kyle WKO2 Gy red J. Muluwomago                                | 914109       |
| Tarry P. | echous wsgog terntionial rd Elkhorn                             | 9/5/09       |
| The 1    | KRISTL WG725 Bluff ROAD   | 9/6/09       |
| ED MAG   | ECKIAL N7431 Mannan Hills (x - Elkhor                           | J 9/6/09     |
| Rastell  | Romans 1 1315 Blooming field PI Whitewater Wal-53               | 190 9/6/809  |
| Righter  | Withman W 6 70 5 HWY 12 5319                                    | 90 9/9/10    |
| Adam     | Watson 3819 W. Sharine Rd. Whitewater                           | r WI. 9-5-09 |
|          | Blowngy 4949S Eat Shure RD ECST TO                              |              |
| 1 Hany D | e Broghant W5211 Surfwood DR. Akhorn i                          | 1 9-8-09     |
| Farry    | Hough W 5084 EAGLE DR. ELKHOR                                   | NOST 9-8-09  |
|          | Model W5501 Parke In Whise                                      | D 9-9-69     |
| Wilm     | a Home 512 S. Home PKRDGI                                       |              |
|          | ICREND W.5534 GREENINGRO. LAGRANG                               |              |
| Poter    | Middlety 2326 Bally Wall RD 1                                   | 1 Bau 941-09 |
| Refer    | Eyerson 12310 Lake Shore Dr                                     | Mezur 9/11/0 |
| HADLEY   | Expersion 123,0 Luke Shore by<br>Courte W5330 WET SHORE TEXHORE | 5 9-11-09    |
|          |   |              |

PETITION

The undersigned residents and/or land owners of Walworth County hereby petition. Walworth County and the Wisconsin Department of Transportation planning committees to <u>not</u> expand. US Highway 12 between Elkhorn and Whitewater, Wisconsin into a four lane highway on the existing route in the Walworth Jurisdictional Highway plan or Smart Growth Plans or SEWRPC plans.

| Name         | <i>i</i> )                              | Address                                 |   | Date                    |
|--------------|---|---|---|-------------------------|
| Prenda       | Wisniewski                              | N7415 Coun                              | try Club On.                            | 8-7-09<br>8-301. \$/1/9 |
| GREG 1       | WISNIEWSKEI QN                          | N 1415                                  | COUNTRY CLU                             | BBN. 8/7/9              |
|              | 7                                       |   |   |                         |
|              |   |   |   |                         |
|              |   |   |   |                         |
|              |   |   |   |                         |
|              |   |   |   |                         |
|              |   |   |   |                         |
|              |   |   |   |                         |
|              |   |   |   |                         |
|              |   |   | *************************************** |                         |
| ************ | ~~,,,,,,,,,,,,,,,,,,,,,,,,,,,,,,,,,,,,, |   |   |                         |
|              |   |   |   |                         |
|              |   |   |   |                         |
|              |   |   |   |                         |
|              |   |   |   |                         |
|              |   | 400000000000000000000000000000000000000 |   |                         |
|              | ~~~~~                                   |   |   |                         |
|              |   |   |   |                         |
|              |   |   |   |                         |
|              |   |   |   |                         |
|              |   |   |   |                         |
|              |   |   |   |                         |
|              |   |   |   |                         |

#### PETITION

The undersigned residents and/or land owners of Walworth County hereby petition. Walworth County and the Wisconsin Department of Transportation to not expand plans to make US Highway 12 between Elkhor and Whitewater, Wisconsin into a 4 lane highway on the existing route in the Walworth Jurisdictional Highway plan or Smart Growth Plans or SEWRPC plans.

| Name         | Address           | Date              | ( )         |
|--------------|-------------------|-------------------|-------------|
| CHARLES LOI  | PARDO WSSLY HILL  | VIEW RD           | 9 5/09      |
| Xaurette X   | opardo W5562 4    | LILL VIEWRI       | 0 9/5/0     |
|              | W 5330 PLANT      |                   |             |
| 111          | yreve 8 W5345     |                   | 11          |
| Delin Ha     | "                 | /c                | //          |
| Karent alon  | Zemul W5124 Plan  | tation Rd Elkinon | n 9/5/09    |
| Brue Bai     | won W5272 La      | y derdale Dr. El  | Khom 9-5-   |
| Judith & B   | auman W5Z72ha     | uderdale D E      | lkhoen 9/E  |
| - 15/3eS'    | USTAS Landerdol   | - Do E/Eleone     | 95/05       |
| Jun Dail     | N7733 Laura LN El | Khorn             | 9/5/09      |
| Ma Cent      | W5258 Hantetigo   | BO EIKHOUS WI     | 53121 9/5/c |
| Janet Summer | s W5155 Sterling  | worth Cl-ETKhur   | nut of      |
| Louanne Seve | un wsazz Planta   | tin Rd Elkhor     | n 9/5/0     |
| Donald St.   | Servan PLANTA     | TOW ROBELKIND     | RK 9/5/0.   |
| Mary Sass    | W5159 Sterlings   | bouth Ct, Elkh    | am 9/5/0;   |
|              | W5/59 Sterling    |                   |             |
| Nera Fterra  | ri W5395 Shagbar  | Klapor            | n W1 9/57.  |
| Joyl B. Fens | - W 5395 Shasbor  | han Elkhore       | W1 9/5/     |
|              | Toronco's         |                   |             |
| Ker Lye      | - 4 5296 Lantas   | tis by Ellen      | 4. 9/5/2    |

PETITION

The undersigned residents and/or land owners of Walworth County hereby petition Walworth County and the Wisconsin Department of Transportation to not expand plans to make US Highway 12 between Elkhorn and Whitewater, Wisconsin into a 4 lane highway on the existing route in the Walworth Jurisdictional Highway plan or Smart Growth Plans or SEWRPC plans.

| Name   | Address  |  | Date                                    |          |
|--|--|--|---|----------|
| CARTEM)  | N5333 Brarwood   | Elk Horn W   | 53121                                   | 9-5-09   |
| Showl Their  | W5718 Pubbu  | ne Spanies D   | r. Elkho                                | n 9-5-00 |
| Wawn Rhyan   |  | Fron Rd E  | 1Khom                                   | 9-5-09   |
| Richard Stay   | N7440 Canh   | ny Clib Dore   | ETKhin                                  | 9-5-09   |
| Ken (no)e  | W5342 West   | Shore Dr   | I3(2)                                   | 9-5-00   |
| Carolyn Johnson  | W5344 Wed  |  | 53/21                                   | 95.09    |
| DAVID KEILMAN  | W5166 PLANT  | ~ סרדני  | 53121                                   | 5/5/09   |
| ENRIQUEA LOPEZ   | WS285 LAK  | EWOOD (4R  | 53121                                   | 9/5/09   |
| Drug Hoog  | 47995 SURFLOW  |  |   | 9/5/09   |
| Respond & Levenber   |  |  |   | 9/5/08   |
| 4  |  |  |   |          |
|  |  |  |   |          |
|  |  |  |   |          |
| Name and control of the first and and along the self-than the first of the self-than the first than the control on the self-than the self-than the control on the self-than the self-tha |  |  | *************************************** |          |
|  |  |  |   |          |
|  |  |  |   |          |
|  |  |  |   |          |
|  |  | Western Street Street Street and Street Stre |   |          |
|  | para an al-life, til, til al-life del an-life tonom att att del til til til til til til til til til ti |  |   |          |
|  |  |  |   |          |
|  |  |  |   |          |
|  |  |  |   |          |

The undersigned residents and/or land owners of Walworth County hereby petition. Walworth County and the Wisconsin Department of Transportation to not expand plans to make US Highway 12 between Elkhom and Whitewater, Wisconsin into a 4 lane highway on the existing route in the Walworth Jurisdictional Highway plan or Smart Growth Plans or SEWRPC plans.

| Name   | Address  | Date   |
|--|--|--|
| Maurien Roeder   | 1142 Bluesten Ct   | Elkhorn WI S312/   |
| Coups Gorsler  | 1142 Bluestein d   | EKKhara U. 5312  |
| Phuley Dethrea   | 5221 7th   | Elkhorn UT SJE/<br>Elkhorn UJ, 53121<br>DELAURU, WI, 5311  |
|  | ·····································  | g.<br>   |
|  |  |  |
|  |  |  |
| ***************************************  | ay ragga ban peri maya iyan ngana naber er mi Maru it na merere Presi aban ni Milleri Mille in tali in in di G   | and the system of the state parties for the first construction and the first of the first property of the first construction of the first constructi |
| · · · · · · · · · · · · · · · · · · ·  | \$ \$\dagger_{\text{\tint{\text{\tint{\text{\tin}\text{\tex{\tex | ### \\\\\\\\\\\\\\\\\\\\\\\\\\\\\\\\\\   |
| The second state of the property of the second state of the second | **************************************   | · 사사 시간을 들어보다는 네이지 하느록 할 수 있는 데 이에 아니는 아무네 하는 것이 되었다. 이 기니는 의 실험 하지 않는 하는 것  |
|  | · 不会就会的现在分词 医克里氏 医克里氏 医甲甲甲甲甲甲甲甲甲甲甲甲甲甲甲甲甲甲甲甲甲甲甲甲甲甲甲甲甲甲甲甲甲甲甲甲  | स ह को में भी में कर में हैं है है है के का कार कर हो भी कार के साथ है का का है का है क  |
|  |  |  |
| · · · · · · · · · · · · · · · · · · ·  | ~~ p. p. u.  | · 中于华州 共和中市 领有的 华克斯 安徽州 斯拉特 医勃勃氏虫 计加速信息 医克克奇 经产品 人名 安安 化产气 电影中枢  |
|  |  |  |
|  | ·····································  | THE PROSPERSE WAS TO THE STATE OF THE PARTY  |
|  | ***************************************  |  |
| Note that the state of the stat |  | · · · · · · · · · · · · · · · · · · ·  |
|  |  |  |
|  |  | *  |
| The state of the control of the control of the state of t | 如此"专行"的 (1) (1) (1) (1) (1) (1) (1) (1) (1) (1)  | # # # # # # # # # # # # # # # # # # #  |
|  | ***************************************  | a ye well an early extensive per great and the first the early trick to we the gift an extensive design the second ab  |
| P True and the state of the sta |  |  |
|  | (PT ( ( ( ) ( ) ( ) ( ) ( ) ( ) ( ) ( ) (  | Land Marting get affire personated पह तीन को पास प्राप्त कर के प्राप्त कर के प्राप्त की प्राप्त कर कर की प्राप्त कर पहिल्ला के प्राप्त कर पहिल्ला के कारण  |
|  |  | ~~~~~~~~~~~~~~~~~~~~~~~~~~~~~~~~~~~~~~   |
|  |  |  |

PETITION

The undersigned residents and/or land owners of Walworth County hereby petition. Walworth County and the Wisconsin Department of Transportation planning committees to not expand. US Highway 12 between Elkhorn and Whitewater, Wisconsin into a four lane highway on the existing route in the Walworth Jurisdictional Highway plan or Smart Growth Plans or SEWRPC plans.

| Name                          | Address  | Date   |
|-------------------------------|--|--|
| John M. Spadey                | W5428 LAKENEW  | 1 8-8-09   |
| Mary ame Stody                | W5442 LAKENI   | en 8-8-09  |
| Je Fill                       | WS158 Wandawig   | a & OKHOLIN 8-8-09   |
| brendalvilleam                | W5377 Wisconsin Dr &   | lehorn 8-8-09  |
| Kara Brockmann                | US230 Wandawega De   | Elkhorn 8-9-09   |
| Jin WhetLOW                   | W5730 warda we   | gar Dt Fikhets 8-9-04  |
| Jenes Gasciar                 | W5393 Wisc. Dr.  | Ellohorn 8-9-09  |
|                               | es force of supplier or sign of the property of the property of the property of the contract of the property of the contract o | i thuirti or and on the lateral and the transfer to the proper the teach of the lateral and th |
|                               |  |  |
|                               |  |  |
| *****                         |  |  |
|                               |  |  |
|                               |  |  |
|                               |  |  |
| **********                    |  |  |
|                               |  |  |
|                               |  | ***************************************  |
|                               |  |  |
|                               |  | THE PARTY WAS COME TO SEAL THE   |
| ***************************** |  |  |
|                               |  |  |

#### PETITION

The undersigned residents and/or land owners of Walworth County hereby petition. Walworth County and the Wisconsin Department of Transportation planning committees to not expand. US Highway 12 between Elkhorn and Whitewater, Wisconsin into a four lane highway on the existing route in the Walworth Jurisdictional Highway plan or Smart Growth Plans or SEWRPC plans.

| Name   | Address                | Date                       |     |
|--|------------------------|----------------------------|-----|
| James Parahem  | N7029 POPLAR LN        | 1. EIKHORN 9-4-09          |     |
| Andrew Date  | N7043 SYCAMORE         | LN FIKHORN8-4-09           |     |
| James a relies   | N8050 CtyRd.P          | Whitevater 8-4-09          |     |
| Kan Olyan  | NEOSOCHPAP Wh          | Hewatr 8/4/09              |     |
| K. Balow   | Evergreen Un           | 8-4-09                     |     |
| Skye Shaffer 1   | N 7068 Evergreen L     | 8-4-09<br>In WISSIE 8-4-09 |     |
| Andrew Int   |                        | Rd FoxFray 8-4-00          | 7   |
| BOB SOMERS   | W5357 KANOSHA          | DR ELKHORN D-4-09          |     |
| JIMROSLOF  | W5409 KENOSHADR.       | 33/21 4 AUG 09             |     |
| LAURA ROSLOF   | W5409 Kenosh Di        | R 53121 8/4/09             |     |
| Josel M Lucaman  | · W5412 Karosha Dr.ve. | ElAnora 53101 8409         |     |
| Rose G. Treemen  | W5412 Kenosha D.       | v Elkhom 53121 8-4         | - 0 |
| be bleck   | N7043 SYCAMORE         | LN. Elkhorn 33121 8-4      | 0   |
| Barrellone and the second and the se | N7024 Po               | plac In Ellhorn W153       | 21  |
| May and Tour   | lem N7029Poplar        | Jane Elphon WIS31          | 21  |
| Just au  |                        | CNEIKHERN WILS ST          |     |
| 10, mus (and)  | V7666 SYEAMORE         | La ELIGHERNUI 530          | 2,  |
|  | W5198 Wandaweya        | Ekhan 53/21                |     |
|  | 917 Lafrette Love 1    |                            |     |
|  | 1097 Cty. Rd. NN ELE   |                            |     |
|  |                        | EIKHOAN WI 53121           |     |

#### PETITION

The undersigned residents and/or land owners of Walworth County hereby petition Walworth County and the Wisconsin Department of Transportation to not expand plans to make US Highway 12 between Elkhorn and Whitewater, Wisconsin into a 4 lane highway on the existing route in the Walworth Jurisdictional Highway plan or Smart Growth Plans or SEWRPC plans.

| Name       | Address                      |                      | Date ,               | 1           |
|------------|------------------------------|----------------------|----------------------|-------------|
| Amita      | Bettinger we                 | 017 Greening         | Aug                  | 10-09       |
| amantl     | Bettinger we want            | SadeRy 20 E          | 190<br>ast Irou53120 | Ace 02/09   |
| Dan Do     | (1K/M) ( W 9125              | Lekeview to Cake     | 6- neve 53/47        | ASC 1100    |
| Libith     | Sohnson GROW                 | Shinton Phy          | 11/no Bay 5319       | 8-11-09     |
| Chi's Cock | 29700 C                      | lover Dr. Notified S | 3185 / 4-1           | 11-09       |
| Juny 1     | 29700 C<br>ayfeithur 33261 1 | I Lake Shore         | 3 11 09 Syn 3        | 616238      |
| Det        | 2411 H                       | shland Dr. 8/        | 11/09                |             |
| undy D.    | July W2532 al                | lock Endtoy,         |                      | 8/11/9      |
| Barbar     |                              | visionST, EAST T     |                      |             |
| Tune 1     | Short W33/1 Cre              | Dwood as, Whiten     | Later WI 53/90       | 8/11/09     |
|            | ettel W5002 fa               | rm Village, ElK      | hore AT 53           | 3121 8/11/1 |
| Yarm       |                              | nd Are Elkho         |                      |             |
| Dale       | (lavon 46098<br>N9043 C      | Hury 12 h            | Witawata Vi.         | 5390        |
| By was     | N9043 C                      | o. Rd. H. White.     | water WI 5719        | 0 8/11/09   |
| Locist     | 5000 Comma                   | Estealy White        | center WIS           | 3190 8/11/0 |
| Tomi       | ayleitner 33241 M            | . LAKE STORE DR      | CARAYSLAKE,          | 1L 60030 81 |
| Jerry      | Krowfa W576                  | 7 Bubbling Stra      | SE FILLOM WI         | 532/8/14    |
| _co++      | RhyAN WSylo,                 | Monterion Rl         | Ellhone WE           | 53121 8-11k |
| RICK S     | NUELS N7642                  | E LIKE SHORE DR      | WNITEMSTER W         | 1 53/908/11 |
| hris Bu    | rron 115 Ferris D            | Morth Prairie W      |                      |             |
| Art Cde    | MAN 403 5. Whi               | ton St. Whitewat     |                      |             |

PETITION

The undersigned residents and/or land owners of Walworth County hereby petition Walworth County and the Wisconsin Department of Transportation to 101 expand plans to make US Highway 12 between Elkhorn and Whitewater, Wisconsin into a 4 lane highway on the existing route in the Walworth Jurisdictional Highway plan or Smart Growth Plans or SEWRPC plans.

| Name  | Address               | Date            |                   |
|---|-----------------------|-----------------|-------------------|
| Bettinger                                       | 46017 Greening        | Rous            | 8-11-09           |
| Bettinger<br>Bryn McGillistan<br>Toggh Dehentig | 4 N8223 Pleas         | ant hill hope   | Ha Frange 8/11/19 |
| Togch Doherty                                   | N8223 Meas            | aut hell Done   | 2 de for 8/11/09  |
| Constance Foot                                  | <u></u>               |                 |                   |
| Paul GRZESinsil                                 | WSGTI GARRY           | A Ellawi        | 8-11-09           |
| Be- fachl                                       | 118 Lucillest         |                 | 8-11-09           |
| 1-200   | WS622 VICEITT         | Elkhoin 53 El   | 8-11-09           |
| and the   | >605 N Jackson        | st Elkhorn W    | 15321 8/11/09     |
| HEARY MUNOT                                     |                       |                 |                   |
| Christen Griego                                 |                       |                 |                   |
| Bobbi Fairchild                                 |                       |                 |                   |
| Patricia Nielsen 100:                           | s 5th St Foot Att     | inson 53538     | 8-12-09           |
| Jemi Banne                                      | an W5590 1            | 3 narwood Re    | 1 8-12-09         |
| Jim Seeger                                      | S W5494 Los           | + Nation Rd     | (Elk) 8/12/09     |
| Noreen Diegers                                  | 31                    |                 | 8/12/09           |
| Lindon Parpart                                  | W7354 US              | Hwy D ww        | <u> </u>          |
| Ken Sadler                                      | 371 Hartridg          | Le Dr. Hartland | 8-13-09           |
| Ashley Shepad                                   | We232 thuy 12         | whitewater      | VI 8(13/09        |
|   |                       |                 | r WI 8/13/09      |
|   |                       |                 |                   |
| SARA ADSIT WE                                   | 719 NORTH LAKE SHORED | n. FLKHORN, W   | 53121 8/15/69     |

#### **PETITION**

The undersigned residents and/or land owners of Walworth County hereby petition Walworth County and the Wisconsin Department of Transportation to not expand plans to make US Highway 12 between Elkhorn and Whitewater, Wisconsin into a 4 lane highway on the existing route in the Walworth Jurisdictional Highway plan or Smart Growth Plans or SEWRPC plans.

| Name  | Address Date   | 61PP 17-81      |
|-------|--|-----------------|
|       | Rhonda Worklife W5146 Plantation Rd.   |                 |
| Llan  | e Beng 630 B. Broad St. Elkhonn WI 5312  | 1 8-11-09       |
| Mudi  | th Uninus 315 W. Hiddu Trail Ellehoun WI 531:  | 21 8-1109       |
| Laber | ne Bothum N9034 Townlin Rd East Toy WI 53KD  | 8/4-09          |
| Sara  | Masciopirto W5580 Blackfort in Elklon:   | 53121 8-14-09   |
| King  | That W5425B Histories Rd. Elkhous  | 53121 8-5-09    |
|       | Hotel N5425B History Rd. Polehows<br>Az Robert Wortz W57165B HIVIN R S                     | Elkhon W1 8/15, |
|       | us Hilman 27331 nainer Hills C. Akhor  |                 |
| 16.   | 12 Wit Margar US445 V.S. Mighay 18716  | hon, ux 8/15/3  |
|       | > Computate A MIN. STORY AND. WHITEM   |                 |
| ^     | - FALLE ZIS S. WOODWAND DR, WALTEWATER   | 7 1             |
| RIGH  | ARD KOLLY N7344 CHAPER DR WHITCHARD  | n w1 8/15/09    |
|       | DRA HAMILTON N7511 COUNTRY CLUB Dr. E.   |                 |
|       | endo Alexander GRAVIN 1424 ELSD O  |                 |
| Ti    | ny A/exquely W7857 w Bluchero.   | or ww 8/15/09   |
| Gr    | other Bottinger 407 Negley Ave Dolar   | 1an WI 53/15 01 |
| MASS  | ino (Ecofolini VIA MACCORIO 73 - R   | ONE ITACY       |
| MA    | then Bothinger 407 Negley Ave Deknino (Ecofo LINI VIA MACCOSIO 33 - 18<br>MA DE NEDICI ~ 1 | t. A.           |
| ANDRE | V Smith WOTH NORTH PARE STORE DR. ELKHORN 1  | 8/15/09         |
| Ther  | rythller N496 CTVH Palmyra, WO   | 81,5105         |
| Kodh  | Romy W6232 Hy 12 Whitewater no 8-  | -16-09          |
| 3     | MINIFACK W3569 SCOTCHBUSHRA EIKHON   | ) 53121 8-17-6  |

PETITION

The undersigned residents and/or land owners of Walworth County hereby petition Walworth County and the Wisconsin Department of Transportation planning committees to <u>not</u> expand US Highway 12 between Elkhorn and Whitewater, Wisconsin into a four lane highway on the existing route in the Walworth Jurisdictional Highway plan or Smart Growth Plans or SEWRPC plans.

|   | Name Thomas & SANTI | Address<br>W5198 BIMF RJ | Date 8/09                               |
|---|---------------------|--------------------------|---|
|   | Trevor Harenza      | MG12 E Lakeshore Dr      | 8/28/09                                 |
|   | DAVID SWAJISIN      | W5162 Lauderdale Di      | e. 8/29/09                              |
|   | LIZ Suansan         | WSIUZ Laudurchle Dr      | - ETICHON_ 8/29/09                      |
|   | Von Friedberg       | N7751 Pleasant LK        | Ad ElKhorn 8/28/2009                    |
|   | Clot Warren         | WT75 Spring prame Par    | Depus 6/29/200                          |
|   | CHEVS hus           | WT25 BPTING PRHRIE       | BUZL. 8/21/01                           |
|   | Ros Zimangaile      | W9519 Offde              | Exhan 8/28/09                           |
|   | M. Kay Zimmanck     | W5579 Oriole             | Elkhorn 8/29/09                         |
|   |                     | AC35 W. PINKLUEEK        | ELEHONN @/zg/og                         |
| - | Enggan Flynde fei   | W6098 Hwy 12             | WW 8/29/09                              |
|   | Ismitts             | 1468 Highland            | LD 8/29/109                             |
|   | Dave BOTTUM 1       | N8640 Stringers Boldge E | East Troy 8/30/09                       |
|   |                     | /                        |   |
|   |                     |                          |   |
|   |                     |                          |   |
|   |                     |                          |   |
|   |                     |                          |   |
|   |                     |                          |   |
|   |                     |                          | *************************************** |
|   |                     |                          |   |

#### PETITION

The undersigned residents and/or land owners of Walworth County hereby petition Walworth County and the Wisconsin Department of Transportation to not expand plans to make US Highway 12 between Elkhorn and Whitewater, Wisconsin into a 4 lane highway on the existing route in the Walworth Jurisdictional Highway plan or Smart Growth Plans or SEWRPC plans.

| Name                                    | Address   | Date                                   | , ,   |
|---|---|--|---|
| -All Jan                                | N 7481 Country al   | bor Ekhorn W.                          | 8/22/09   |
| Dancy Clarkour                          | N8072 Spraguet  | w Elkhorn, Wisc                        | 8-22-09   |
| B. n. Ciarla                            | -2 N 8072 SPROGO  |  | 8/22/09   |
| L. P. Qudy                              | W SOUY Robin  | on Dr. ElKhom, Wi.                     | 8/22/09   |
| Middlette Lade                          | W 5004 Rob  | insen Dr Stution                       | 2 W. 8/22   |
| Lamort Hushum                           | W 4996 Paizinso,  | S ELKHORN WI                           | 8/23/09   |
| Wante Jude                              | - W4996 Relian  |  | 8/23/09   |
|   |   |  | 8/24/69   |
| Frank Walker S.                         | luia W 5068 Ro  | ason Drive Elkhow,<br>busin Dr. Elkhow | 8/24/09   |
|   |   | ECN, LAGRANGE W                        | 8/30/09   |
| , , ,                                   |   |  |   |
|   |   |  |   |
|   | ay da magalayan hayan sarayil iya 100 mil 18 Manga ara da an 1800 ku ar ga marandaninga 180 diya di halib di dabin di               |  | -   |
|   | an de staget, de la verse nominga ann amount announce announce proved the straight has still day by dyight for supplify and the sec |  |   |
|   |   |  |   |
|   |   |  |   |
| *************************************** |   |  |   |
|   |   |  |   |
|   |   |  |   |
|   |   |  | Al enteron accessed to the place on all also for gardining. |
|   |   |  |   |
|   |   |  |   |

The undersigned residents and/or land owners of Walworth County hereby petition. Walworth County and the Wisconsin Department of Transportation planning committees to not expand. US Highway 12 between Elkhorn and Whitewater, Wisconsin into a four lane highway on the existing route in the Walworth Jurisdictional Highway plan or Smart Growth Plans or SEWRPC plans.

| Name                | Address                      | Date                                |
|---------------------|------------------------------|-------------------------------------|
| Peter Timblys       | W9175 GAIT Share EN          | st Tray 8-19-09                     |
| Brilee Debram       | SAI Antique lana, Eag        | le, w/ 8-17-09                      |
| anne friedlander    | NOUYY HWY89 Delava           | n WI 8-20-09                        |
| Lynn Shoemake       |                              | te water, WI Ave, 8/20/09           |
| Butter (1/EINSTEIN) | N3042 Huy 67 John            |                                     |
| Gorad Palm          |                              | 12TH, M 53.84 8/20/09               |
| Faul Good           | W1358 South Show Dr Par      | mupy 8/21/02                        |
|                     | 880 TARRANT, FO.             |                                     |
| alan Im             | 1317 Yourt Ridg              |                                     |
| Sue Cogon           | 5850 Marines Hel             | ls Circle frange 8-2209             |
| Janice Shaw         | N546 Hwy A Pala              | ma W/ \$ 8/22/09                    |
| John HANSON         | 21330 Willow Co Lake Z.n     | d 160017 812429                     |
| Steven Cervantes    | 134 Brook Lane Dela          | um y/1 8-23-09                      |
| P. KOLKER           | N7259 BEASANT LAKE,          | G ENKHOW, W/8-23-09                 |
| Robert Monader      | W6111 Hwy 1                  |                                     |
| Megantack           | 875 W3971 Hwy ZZ             | Eagle 8-24-09                       |
| Gamantha Haynes     | 2140 Belvidereline Dr. Elgin |                                     |
| Jones My Dormon     |                              |                                     |
| Amy Dillan          | N26238 E. Lakesho            | re Dr. 53105 8/24/09                |
|                     | 238 Flakechor                | e Dr. 5305 2/24/re                  |
| Steve Show          | 1221 W Yoden Wh              | e Di. 5305 2/24/0€<br>etwor 8/25/09 |
|                     |                              |                                     |

PETITION

The undersigned residents and/or land owners of Walworth County hereby petition Walworth County and the Wisconsin Department of Transportation planning committees to <u>not</u> expand US Highway 12 between Elkhorn and Whitewater, Wisconsin into a four lane highway on the existing route in the Walworth Jurisdictional Highway plan or Smart Growth Plans or SEWRPC plans.

| Name   |  | Address                                 |         | 1 201                                   | Date | 01 000  |
|--|--|---|---------|---|------|---------|
| Elizabeth  | Moyer                                  | W7456 F                                 | leasant | St. Delavan                             | Aug  | 26.2009 |
|  |  | N9043 Co                                |         |   | 8/2  | 7/09    |
| Lynn W.B. Smith<br>LAURIE LAU  | wlok                                   |   |         | 2d. East The                            |      | 28-09   |
|  |  |   |         |   |      |         |
| ***************************************  |  |   |         |   |      |         |
| ***************************************  |  |   | ε       |   |      |         |
|  |  |   |         |   |      |         |
|  |  |   |         | *************************************** |      |         |
|  |  |   |         |   |      |         |
|  |  | *************************************** |         |   |      |         |
|  |  |   |         |   |      |         |
| ***************  | ###################################### |   |         | *************************************** |      |         |
|  |  |   |         |   |      |         |
|  |  |   |         |   |      |         |
|  |  |   |         |   |      |         |
| ****************   | ***********                            | *******                                 |         |   |      |         |
| ***************************************  |  | *************                           |         |   |      |         |
|  |  |   |         |   |      |         |
| Maddada annium ton ann |  |   |         |   |      |         |
| ****************   | ************************************** |   |         |   |      |         |
|  | *********************                  |   |         |   |      |         |
|  |  |   |         |   |      |         |

#### **PETITION**

The undersigned residents and/or land owners of Walworth County hereby petition Walworth County and the Wisconsin Department of Transportation to not expand plans to make US Highway 12 between Elkhorn and Whitewater, Wisconsin into a 4 lane highway on the existing route in the Walworth Jurisdictional Highway plan or Smart Growth Plans or SEWRPC plans.

| Name Address Date 08/08/2009 Nevall Denduta N7730 Laura Lane, ELKNOW 53/21 Smily Dendura N7730 Laura Lane Elkhorn 53/21 Bruca Jana N7427 Mariner H. 1/5 C. 15/20 Ronoll Mullor W5623 For ES Py Elkhorn 53/20 Day, De Angelis W5603 Frest RJ Elkhorn 53/20 | 9<br>109<br>3/2 |
|---|-----------------|
| Bries Jano N7427 Mar ner Hills Charles<br>Ronord Muller W5623 For ES Py EIRBORD   | 9<br>Wg<br>3/2  |
| Ronoll Muller W5623 FOREST PU ELKADON SO  | 3/2<br>3/2      |
| Ronoll Muller W5623 FOREST PU ELKADON SO  |                 |
| 1 1 1 1 2 1 1 1 08/08   | 12/             |
| 08/08   | ZHÌ !<br>  Z    |
| JUSTIN J. JANKOWSKI WS463 PIN OAK RD ELICHARY SJ  | 300 9<br>= 1    |
| Vim FRENCHY W5135 STERUNIA WONTATOR CHANGE  | 12/             |
| Charlett Shayelon WS464 WESTSHORE DRIVE ENGLISHES   |                 |
| Flel I Rabush L. CJGE WORTH DRIVE ELKHORN OBJOR   | 284             |
| Ku Kaleta W5285 PEBBLEBEACH DE ELKHORN  |                 |
| Jahn an tonicie N7468 BAY DR. ELKHORN -3/21   |                 |
| and Some M W5216 PLANTATION RO ELKHARD 53121  | ,               |
| DAVID SHEBULA N7746 W. SHOKE DE EKKHOUN 53121 OBTA  | 1/2             |
| M. E. Sulande W5583 Oxide Dr Ellow 53121 9/28   | a               |
| Ed Soreman X8011 Sarfevood 11 12 9/d/   | Ex,             |
| Jack Potospych N7756 W. Shore Dr Elkhorn 5312196  | 9/a             |
| AND TECTS SMITH W5774 Not VEW ENGHOR WI 5212/ Alo   | ¥28             |
| Preside and writing west here "1" - c orla  | 1/2             |
|   |                 |
|   |                 |
|   |                 |

#### **PETITION**

Date

The undersigned residents and/or land owners of Walworth County hereby petition Walworth County and the Wisconsin Department of Transportation to not expand plans to make US Highway 12 between Elkhorn and Whitewater, Wisconsin into a 4 lane highway on the existing route in the Walworth Jurisdictional Highway plan or Smart Growth Plans or SEWRPC plans.

Address

| BALL Kupick | N7755 LAYRA | L N   | 8-10-09   |
|-------------|-------------|---|---|
|             |             |   |   |
|             |             |   |   |
|             |             |   | a yana dinishadin ili acadamin dara dinisha sara dalayan di ana di digayanga ata da ili aya da ma'nishi Albari                  |
|             |             |   |   |
|             |             |   |   |
|             |             |   |   |
|             |             |   | gan ar alp, an apack life, an above, anaproproduct by a cour rate or decay objected the   |
|             |             |   |   |
|             |             | tina anala di Balika anala dipanaji inga panja ana na pipingaya da gaban da gaban da gaban da gaban da gaban d<br>Sana da gaban da da da gaban d |   |
|             |             |   |   |
|             |             |   | of the first of the pulsage are pulsages from the pulsage and the first figure report can be with the reservoir distribution of |
|             |             |   |   |
|             |             | Produktion (Intel <sup>®</sup> Street for the All Street, the All Street, the All Street Street, and All Street, and  |   |
|             |             |   | ng galan tin ting ng al ak a anak at at at a an a san a san an a a an a an  |
|             |             |   |   |
|             |             |   |   |
|             |             |   |   |

The undersigned residents and/or land owners of Walworth County hereby petition Walworth County and the Wisconsin Department of Transportation to not expand plans to make US Highway 12 between Elkhorn and Whitewater, Wisconsin into a 4 lane highway on the existing route in the Walworth Jurisdictional Highway plan or Smart Growth Plans or SEWRPC plans.

| Name Address Date                                     |   |
|---|---|
| Pon Thelander WSSR3 Onde Dr Elkhorn, WI 53121 98/0    | ٤ |
| Donna Poiz SterlingwoAt Bay Bot 21 BK4 8/8/09         |   |
| Don Poiz Stelley word Bay Lot BUCH 8/09               |   |
| Whichael Breeze N7671 Waststown Da. 818/09            |   |
| faither fort 18671 Weststand Da. eleles               |   |
| MICHAEL HURLBURT N7242 CONTRAYSIDE LN ELECTION 8/8/09 |   |
| Betty Jezinski N7522 Cardinal Dr Ellchoin 8509        |   |
| Pat walar 5605 Forest Elthorn 9-9-09                  |   |
| John Filmert in 5983 Bayder ETKhoon 9-8-00            |   |
| Man Filst 5183 boyn Elk his 8-rd                      |   |
| Miller higher W5175 Bayshore prive Elkhorn 8-9-09     |   |
| Pan Work W575 Bashore Drive ElKhorn 8-9-09            |   |
| Mayout Praeunberger # 7635 Rendell Dr. Elkhorn 8-9-09 |   |
| Ein James H6627 BIECH Rd. Ellown, W1 8-9-09           |   |
| Janu R. Jem W5191 DAYSHOUR. CIKONIN SED               |   |
| - Jou Myth USKE Blad Port Cett Elper To               |   |
| David Jacol w524 LAtions Cirche Elleky                |   |
|   |   |
| Dail N 7733 LANGA LN, EKHOEN, WT 8/9/09               |   |
| No Man NSCET COULTIN SIKhon W 8/10/40                 |   |
| July worsy Each to outron we stopen                   |   |

#### **PETITION**

TE 111 IUIV
The undersigned residents and/or land owners of Walworth County hereby petition Walworth County and the Wisconsin Department of Transportation to not expand plans to make US Highway 12 between Elkhorn and Whitewater, Wisconsin into a 4 lane highway on the existing route in the Walworth Jurisdictional Highway plan or Smart Growth Plans or SEWRPC plans.

| Name Address Date  |  |
|--|--|
| Shane Krepke 7607 By Slag De 7/8/09  |  |
| Address Date Share Freshe 7607 Bry Share De 7/8/09 West Trans 5 \$55 - TERRINGER 27/8 7 8/8/09 |  |
| Transie Krish 5135 Sterling worth (# #37 4/8/09  |  |
| lan OHAI WSDLA Sterlingwestert 8-8.09  |  |
| Bill Schubert N7463 Country Club II. Elkhorn 8/8/09  |  |
| hely Muly W5237 STERLINGWORTH CT. ECKHORN 8/8/08   |  |
| Candon Melaluly 15237 Sterling worth Ct. Elkhorn 8/8/09  |  |
| Claudia Siesenjon w 5233 Sterlingworth Ct. Elkhorn 8/8/69                                      |  |
| lugar on Sty WSZZISTRKLINGWORTHET ELKHOR 88-08   |  |
| Geral fore Storg WS 23 S lextingworth Elkhorn 88-09  |  |
| Jum James 25 217 Sterlengworth Elkhou 5/8/09   |  |
| Jerry Lemien WS J Skilingweits CT EMALOR 8/0/09  |  |
| Harles Indian w sono terlinguary Olhon & R/os  |  |
| bonne Young W5175 Stealingwath of Elkhoun W/ 8/8/09  |  |
| Muhad 1 Chang W5134 STERLINGWARTH UNIT 24 W/S/8/   |  |
| Welling Douglas 7659 Bayahare Elkham, WI 8/9/09  |  |
| ROSEN TO WEISE BAYSHORE EXCHORN, WI 8/8/09   |  |
| Turnels Fing W418 Payshow Elkhom IND 8/8/09  |  |
| January W5726 Lost Nation alkhum W: 8/8/09   |  |
| Eller Course W5126 Lost Nation Rd. ElKhorn Wi 8/8/09   |  |
| Carol Prazna WSS83 Oriole Dr Elkhorn WI 8/8/09   |  |

#### PETITION

The undersigned residents and/or land owners of Walworth County hereby petition. Walworth County and the Wisconsin Department of Transportation to not expand plans to make US Highway 12 between Elkhorn and Whitewater, Wisconsin into a 4 lane highway on the existing route in the Walworth Jurisdictional Highway plan or Smart Growth Plans or SEWRPC plans.

| Name               | Address               | Date               | 1 /        |
|--------------------|-----------------------|--------------------|------------|
| PETTER C. SPAVE    | DING W5187 B          | WOHATE DIT         | 8/7/09     |
| Dancy Snalldin     | w51876                | Bay Shore Dr       | 8/7/09     |
| Janey Spallding    | Lot 32 Louderda       | Ja Hursd Arve      | 8/7/09     |
| Margaret Owens     | Lot 32 Shore          | & Surpavod hering  | 8/7/09     |
| MANICON            | ~1.0133 Landerdo      | 318 Surfwood Drive | e 8/7/09   |
| MODEL              | Lat 34 Lander<br>3hor | dale Surfwood Dr   | Tre 8/7/09 |
| Randers            | N7498 13AY            | DR                 | 8/1/99     |
| Jan andus          |                       |                    | 8/7/89     |
| Politic L. Hamilto | 4                     |                    | 87/09      |
| Virginia Jacobson  | WSSZY West            | Show El Ham        | 8/7/09     |
| In a goden         | W5524W                | 17 Show Da. E      | EU 8/1/09  |
| Harmond Johnson    | W5278 Plant           | tation Rd          | 8/7/09     |
| Joan Donns         | n W5278 P             | lastation Rd       | 8/7/09     |
| Woma & Nam         | Oton W5137            | Kate CX            | 8/7/09     |
| Barry Fre          | a w5614               | Sol HILLAR.        | 8/7/69     |
| Geraldine K.       | uts 215614 Co         | ol Hiel Dr         | 8/7/09     |
| Janey & Thelor     | W5590 Hill            | View Class         | 8/7/09     |
| 12/15              | ic h                  | 4 4 64             | 3/7/09     |
| Loho C Smith       | W5209 STERN           | INGWORTH CT        | 8/7/09     |
| british boneba     | WS171 Fgg             | 10 orange          | 8.7.09     |
| Wellen Lugg        | N7627 (20             |                    | 8-7-39     |

#### **PETITION**

The undersigned residents and/or land owners of Walworth County hereby petition Walworth County and the Wisconsin Department of Transportation planning committees to not expand US Highway 12 between Elkhorn and Whitewater, Wisconsin into a four lane highway on the existing route in the Walworth Jurisdictional Highway plan or Smart Growth Plans or SEWRPC plans.

| Na     | me                    | Address                  | Date   |
|--------|-----------------------|--------------------------|--|
| D      | & ARASTO STRE         | 116 0000                 | 57-09<br>5751  |
| 7      |                       |                          | WI 53121 8-7-09  |
| /_(    | four tealing wish     | 11 Hawkhunter Rd         |  |
| _/     | - Luly W5141          |                          | 5/Khorn W1 8/10/09   |
|        |                       | 113 Strawberry Hill,     |  |
| $\leq$ |                       | STRAWBERRY HIL           | 1 Rd ELKHORNW, 53121   |
|        | Time Schindles WS     | 163 STRHWBERRY Hill Rd E | 1khorn Wl 5312/8-10-9  |
|        | Cruig Schindles W5163 | STRAWBERRY Hill Rd Elkh  | orn WI 53121 8-10-6)   |
| -      | Dianina Linjae Pet    | ble Beach 12 ElKhorn     | WI 53121 8/10/09   |
|        | Michael C. Wilying h  | 5+53 Type canoe trai     | LELXHORÁ 5312/8/10/09  |
|        |                       | 0 -                      |  |
|        |                       |                          |  |
|        |                       |                          | Biggrey private through the St. of the Control of the St. of the S |
| -      |                       |                          | The divide frame exhibition as feed to district from times or a single Physiolenes of from   |
|        |                       |                          |  |
|        |                       |                          | हैं के कारण करने के का कारण करने का कारण करने हैं हैं के कारण के का का का का का कि कि का का कि कि का का कि कि  |
|        |                       |                          |  |
|        |                       |                          |  |
|        |                       |                          |  |
|        |                       |                          |  |
|        |                       |                          |  |
|        |                       |                          |  |

The undersigned residents and/or land owners of Walworth County hereby petition. Walworth County and the Wisconsin Department of Transportation planning committees to not expand. US Highway 12 between Elkhorn and Whitewater, Wisconsin into a four lane highway on the existing route in the Walworth Jurisdictional Highway plan or Smart Growth Plans or SEWRPC plans.

| Name   | Addr   | ess  | Date  |
|--|--|--|---|
| Mike Parent  | W5202 )  | asga RD.   | 8/8/09  |
| alen Vara  | t W5139(   | Hartitin Rd  | 8-9-09  |
| LEE FERA   | W5123  | Autation RD  | 8-9-09  |
| STACIE FORA  | ١(   | Ĺť   | 8-9-09  |
| Sara Zupan   | 45090 Far  | m Village Lane   | 8-9-09  |
| Kerry Turcotte   | W5202 Jasor  | r Road   | 8-8-09  |
| J  |  |  | , , , , , , , , , , , , , , , , , , ,   |
| -  |  | Booker die der verzel erren, zeichte zur deutsche der die bezieht der der geweiten des geleichte der des |   |
|  |  |  |   |
| ***************************************  | artik filirin dire dinuk kan sak ori'nir da ka an dinuk da esi direka da da da da da e |  |   |
| we specified at an attending to the control registed descriptions and specified and the specified data description and specified and specified data descriptions and descriptions are descriptions and descriptions and descriptions are descriptions are descriptions and descriptions are descripti |  |  |   |
| AURO 00000 000 000 0000 0000 0000 0000 00  |  |  |   |
|  |  |  |   |
|  | ***************  |  | ~~~~  |
|  |  |  |   |
|  |  |  |   |
|  |  |  |   |
|  |  |  |   |
|  | ~~~~   | 70 70 70 70 70 70 70 70 70 70 70 70 70 7   |   |
|  |  |  |   |
|  |  |  |   |
|  |  |  |   |
|  |  |  | STORY OF SEASON FROM A STORY OF SEASON SEASON SEASON FROM SEASON SEASON SEASON SEASON SEASON SEASON |

#### PETITION

The undersigned residents and/or land owners of Walworth County hereby petition Walworth County and the Wisconsin Department of Transportation planning committees to not expand US Highway 12 between Elkhorn and Whitewater, Wisconsin into a four lane highway on the existing route in the Walworth Jurisdictional Highway plan or Smart Growth Plans or SEWRPC plans.

| Name John Market | Address<br>N7671 200 AJE É   | _               | 8/8/2003 |
|--|--|-----------------|----------|
| Va Out nha by  | N7671 2nd Aae E  |                 | 7 / /    |
| Swid & 5m  | W4985 PLEASANT.  |                 | 8.9-2009 |
| Mary Street  | W1985 Placesant L  | aka Ro: Elkhorn |          |
| papetto.   | W4985 Pleasant La  | eke Rd; Elkhorn | 8/9/09   |
| Warla Stier W  | 4985 Pleasant Stake  | rd; Elkhorn WI  | 8/9/09   |
| Michael Worster h  | 1445 Paddocy Orive   | Flkhom, WF 8    | 19109    |
| Kelly Vuhowen  | 56 W Sedgemendau   | St Elkhorn, WI  | 8/9/09   |
|  |  |                 |          |
| ~~~~~~~~~~~~~~~~~~~~~~~~~~~~~~~~~~~~~~~  | ,,,,,,,,,,,,,,,,,,,,,,,,,,,,,,,,,,,,,,,  |                 |          |
|  |  |                 |          |
|  |  |                 |          |
|  |  |                 |          |
|  |  |                 |          |
| ATEN AND ALLEY AND A RESIDENCE OF THE RE |  |                 |          |
|  |  |                 |          |
|  |  |                 |          |
|  |  |                 |          |
| armina manara ya maya maya na aran ka aka maya aran ya da da ab maya da da aka aka da da da ay a an  | Of the file of the second of t | A COUNTY        |          |
|  |  |                 |          |

#### **PETITION**

The undersigned residents and/or land owners of Walworth County hereby petition Walworth County and the Wisconsin Department of Transportation to not expand plans to make US Highway 12 between Elkhorn and Whitewater, Wisconsin into a 4 lane highway on the existing route in the Walworth Jurisdictional Highway plan or Smart Growth Plans or SEWRPC plans.

| Name             | Address            | Date              |
|------------------|--------------------|-------------------|
| ff Kang          | UTS43 (GUESINE) DE | 8/5/09            |
| Werry Keems      | 27543 CORDON DR    | 8/9/09            |
| Workink Buli     | · / ·              | ardena (91 8/9/09 |
| a Man            | 1/                 | SINAL DE 8-8-9    |
| Jeffing of ruin  | · ·                | 1 1               |
| De alea          | 4 N7509 Cax du     |                   |
| Cane Dra         | WSOOB Pleasant Jan |                   |
| & Drot           | W5008 Pleasent     | 1 0 0             |
| David Birtock    | W4927 Pleasant     | LK Rd 8-9-09      |
| Tamy Birstock    | ,                  |                   |
| Patu Pagel       | N7496 Pleasant CK  |                   |
| Rojestarel       | N1496 Pleason (KR) | 0 8-9.09          |
|                  | 19546 CHOSINA Ta.  | 3.9-09            |
| Bers G. Newson   | y N7548 Cardinal   | Or. 8-10-09       |
|                  | N7548 Cardinal     |                   |
| Roger W. Dobial  |                    |                   |
| Hazel M Schmi    | dl N7561 Cardu     | nal Dl. 8.10.69   |
| JOM PEPLIN       | W4949 DIPASAR      | 1 /Ale RD 8/10/09 |
| Musel & Pe       | CES-N 7526 CARDI   | NAL DR 8/10/09    |
| Gatte & Peterson |                    | 11 8/10/09        |
| Masandra J. Ca   | uaglia! 11         | -//               |
| Tanya & Peters   | de 11              | 11 8/10/09        |

PETITION

The undersigned residents and/or land owners of Walworth County hereby petition Walworth County and the Wisconsin Department of Transportation planning committees to <u>not</u> expand US Highway 12 between Elkhorn and Whitewater, Wisconsin into a four lane highway on the existing route in the Walworth Jurisdictional Highway plan or Smart Growth Plans or SEWRPC plans.

| Name             | Address                | Date 8-07-09    |
|------------------|------------------------|-----------------|
| Charlette Blecar | N 7497 Meadow Lark Dr. |                 |
| April 3/lein     | N7497 Meudow bark f    | ) >>+ 3885 - 39 |
| Harry Hough      | W 5084 Engle Dr.       | 742-2956        |
| Krista Leitz     | W4984 Dunbar Dr.       | 8/8/09          |
| Roy Set          | W4984 Dunbar Dr        | 8/8/09          |
| Barbara Lour     | 1 W5084 Eagle Dr       | 8/8/09          |
| Man Jul          | W5092 Ey De De         | 8/8/04          |
| J. Jan           | W6345 Pierce Rd        | 8/8/09          |
| Tather Halking   | XI 7481 MEADOWLARK DR  | 8/8/09          |
| Mile Galdine     | N7481 MEXIDOU LARK DC. | 8/8/09          |
| Per Cumsh        | n7476 meadavlarle D    | 8-8-09          |
| Mote Ganowsky    | 17476 mendadas KDT     | 8/8/09          |
| Relations        | NOTHTE MED DULLARK DR  | 8-8-09          |
| Dan Volache      | 114941 DWBAR DR        | 8-8-89          |
| MXCull           | ATUKS he CAROW JAPA    | 8-8.09          |
| Frysk PARKL      | 3KN. BROAD ST.         | 8-8-09          |
| Louth Maurine    | NZY16 Mechanlarkor     | 8-9-09          |
| David Maurin     | N7416 Meadow / ark Dr. | 8.9.09          |
| alun Mouss       | N4947 Dunly Or.        | 8/9/09          |
| Janos Peris      | N7497 Medan LAK De     | 8/10/09         |
|                  |                        |                 |

PETITION

The undersigned residents and/or land owners of Walworth County hereby petition Walworth County and the Wisconsin Department of Transportation planning committees to <u>not</u> expand US Highway 12 between Elkhorn and Whitewater, Wisconsin into a four lane highway on the existing route in the Walworth Jurisdictional Highway plan or Smart Growth Plans or SEWRPC plans.

| Name  | Address                                 | Date   |
|---|---|--|
| - DAM   | <u> </u>                                | 8,775029   |
| Church Wiltro   | K W4732 Pelith DV                       | 8/9/09   |
| So your   | K. Numer Balan Dr                       | - 819/09   |
| VM  | N 6066 Bloom D                          | 8/9/29   |
| Stacy Jacq  | 1 2 2 2 2 2                             | 8/9/04   |
| Mar a Ros   | 0 1/ 0                                  | 8/9/09   |
| The be  | W4790 Bridle Rus                        | 8/9/04   |
| South Box.  | 421 A. Lindya St                        | 8/9/27   |
| Denera Que  | sterla N740 Carrage Dr.                 | 8/10/09  |
| Julie Lenesta   | e nosiy corregens                       | 8/10/09  |
| I She Mar   | L N7560 CARRIAGE DR                     | 8-10-09  |
| · Muchally  | 104790 Bridle Run                       | Shilon   |
| 0   |   |  |
|   |   |  |
|   |   |  |
| ***************************************   |   |  |
|   | *************************************** | go de seu seu seu seu de 16 de septimo timo de seguira seu per seu sel seu minore de sel de destroir de librar qui de seu de sel de la |
|   |   |  |
|   |   |  |
| which should shifted an analysis and go had go do to the plant does below the fill day you they see below the day |   |  |
|   |   |  |
|   |   |  |

PETITION

The undersigned residents and/or land owners of Walworth County hereby petition Walworth County and the Wisconsin Department of Transportation planning committees to <u>not</u> expand US Highway 12 between Elkhorn and Whitewater, Wisconsin into a four lane highway on the existing route in the Walworth Jurisdictional Highway plan or Smart Growth Plans or SEWRPC plans.

| Name   | Address                   | Date     |
|--|---------------------------|----------|
| Carl Most theway   | - NGGSL GILBERT ST        | 5-3-09   |
| Ehristople Hober   | N6826 6.16e+ St           | 8-8-09   |
| and the second s | houp KGSL. NK826 Gilbutst | 18/08/29 |
|  | N6799 GILBERT ST          | 08/08/09 |
| Robert Stickney  | N6184 Gilbertst           | 8/8/09   |
| Baren Stickney   | 176184 Cithert St.        | 8-8-09   |
| folding.   | N6776 6. 16est St         | 8-8-09   |
| Kuyll Drown  | W6768 GILBERT ST          | 5-8/69   |
| Quit M Proper  | N 10843 Gilbert St        | 8-8/09   |
| David Aman   | N6842 6:1697454           | 8-8-09   |
| OX ~ '   | Nesua Gilbert St          | 8-9 001  |
| Kim Crosby   | W5160 County Rd. A        | 8-10-09  |
| Frank Crosby   | W5140 County RD A         | 8-10-09  |
| Scott Ag Col   | DN6916 NORTHWOOD IN       | 8-10-09  |
|  |                           |          |
|  |                           |          |
| ************************************   |                           |          |
|  |                           |          |
| ***************************************  |                           |          |
|  |                           |          |

#### **PETITION**

The undersigned residents and/or land owners of Walworth County hereby petition Walworth County and the Wisconsin Department of Transportation to not expand plans to make US Highway 12 between Elkhorn and Whitewater, Wisconsin into a four lane highway on the existing route in the Walworth Jurisdictional Highway plan or Smart Growth Plans or SEWRPC plans.

| Name   | Address              | Date  |
|--|----------------------|---|
| Maria M Sieling  | W.5036 Robinson DV   | 8/5/09  |
| Rita Sik   | Ce) 524( Beblo Bah   | 8/5/09  |
| allen & Majket   | WSZOZ PEBRIERGACH DO | 8/5/09  |
| Kiila Higden   | W4988 ADBINSON DR    | 8/9/09  |
|  | W4988 NOBINSON DA    | 8/9/09  |
| Krubaly a Ran  | e W5008 Rahmson Dr.  | 8/9/09  |
| Post Will  | W1985 Robbson Ar     | 8/9/09  |
|  |                      |   |
|  |                      |   |
|  |                      |   |
|  |                      |   |
|  |                      |   |
| this are second-control finds any sinds an earth out ad high a special find about this as in this particular an earth on second discount |                      |   |
|  | ***                  |   |
|  |                      |   |
|  |                      |   |
|  |                      |   |
|  |                      |   |
|  |                      |   |
|  |                      |   |
|  |                      |   |
|  |                      | of ET Planty Scott Page 45 for 150 all registration received Makes and Afficiation according to the Scott Plants. |
|  |                      |   |

PETITION

The undersigned residents and/or land owners of Walworth County hereby petition. Walworth County and the Wisconsin Department of Transportation to not expand plans to make US Highway 12 between Elkhorn and Whitewater, Wisconsin into a four lane highway on the existing route in the Walworth Jurisdictional Highway plan or Smart Growth Plans or SEWRPC plans.

|     | Talle.   | 11             | Audicos                                 |  | De                                      | ice                                     |   |
|-----|--|----------------|---|--|---|---|---|
| Ú.  | Dicher (   | állum          | 145036                                  | ROBINSON   | P. T                                    | -5-09                                   |   |
| 2   | La DIAM  | Janie sean     |   | PayPai   |   | 8-5-                                    | 3 |
| 1   | 1: 10  | To projection  | ţ                                       | Dagra  |   | C                                       |   |
|     | MACLER   | Kollie         | W3008                                   | Robinson Dre   | ve                                      | 8-5-09                                  |   |
|     | **************   | ************** | ~~~~                                    | nad Hadif Sandring (Hadi Martifald) areals along all to an Equal discharge as we had   |   |   |   |
|     |  |                |   |  |   |   |   |
| -   | ***************************************  |                |   | ***************************************  | *************************************** |   |   |
| -   |  |                | ***                                     |  |   |   |   |
|     |  |                |   |  | *************                           | **********                              |   |
|     |  |                |   |  |   |   |   |
| -   |  |                |   | ***********************  | ************                            | *************************************** |   |
| ~   |  |                |   |  | ~~~~                                    |   |   |
| -   |  |                | ***********                             |  |   | ~~~~                                    |   |
|     |  |                |   |  |   |   |   |
| _   |  |                |   |  | ************                            |   |   |
| -   |  |                |   |  |   |   |   |
| -   |  |                |   |  |   | *************************************** |   |
| _   |  |                |   |  |   |   |   |
|     |  |                |   | A STEET OF THE STATE OF THE STA |   | *************************************** |   |
|     | *************  |                |   | ***************************************  |   |   |   |
|     | ****************   |                | *************************************** |  |   |   |   |
|     | -  |                |   |  |   |   |   |
|     |  |                |   |  |   |   |   |
|     | ***  |                | *************************************** |  |   | *************************************** |   |
| *** |  |                | ##************************************  |  | **************                          |   |   |
| -   | The other the street defends on the street of the street o |                |   |  |   |   |   |
|     |  |                |   |  |   |   |   |

The undersigned residents and/or land owners of Walworth County hereby petition. Walworth County and the Wisconsin Department of Transportation planning committees to not expand. US Highway 12 between Elkhorn and Whitewater, Wisconsin into a four lane highway on the existing route in the Walworth Jurisdictional Highway plan or Smart Growth Plans or SEWRPC plans.

| Name   | Address                | Date   |  |  |
|--|------------------------|--|--|--|
| Fot Syller   | WS702 North Dr.        | Elkhwa 8/6/05                                    |  |  |
| Dian Signitur  | WS702 North Drive, Elk | 2-6-09   |  |  |
|  |                        |  |  |  |
| ATTENDED TO THE TOTAL OF THE TO |                        |  |  |  |
|  |                        |  |  |  |
|  |                        |  |  |  |
|  |                        |  |  |  |
|  |                        | D##14/1148HP#################################### |  |  |
|  |                        |  |  |  |
| ***************************************  |                        |  |  |  |
|  |                        |  |  |  |
|  |                        |  |  |  |
|  |                        |  |  |  |
|  | 200000000              |  |  |  |
| ***************************************  |                        |  |  |  |
|  |                        |  |  |  |
| Naman W Sal  | ·7                     |  |  |  |

PETITION

The undersigned residents and/or land owners of Walworth County hereby petition. Walworth County and the Wisconsin Department of Transportation planning committees to <u>not</u> expand. US Highway 12 between Elkhorn and Whitewater, Wisconsin into a four lane highway on the existing route in the Walworth Jurisdictional Highway plan or Smart Growth Plans or SEWRPC plans.

| 145     | аше   |         |                | 750                       | uuress |            |        |              | Date   |                            |
|---------|-------|---------|----------------|---------------------------|--------|------------|--------|--------------|--------|----------------------------|
| ing     | iak.C | Bulloch | W5328          | Pebble                    | Buch.  | Drive E    | allon, | WI5          | 3/2/   | 9/6/09                     |
| nts     | Jbu   | Metzh   | W5328<br>W5328 | lebbk                     | Buch   | Drine      | Elhhim | , WI         | 53.12/ | 9/4/09                     |
|         |       |         |                |                           |        |            |        |              |        |                            |
| -       |       |         |                |                           |        |            |        |              |        |                            |
|         |       |         |                |                           |        |            |        |              |        |                            |
|         |       |         |                |                           |        |            |        |              | ~~~    | ~~~~~                      |
|         |       |         |                |                           |        |            |        |              |        |                            |
|         |       |         |                |                           |        | ********** |        |              |        |                            |
|         |       |         |                |                           |        |            |        | ************ |        |                            |
|         |       |         |                |                           |        | *******    |        |              |        |                            |
| 10.70   |       |         |                |                           |        |            |        |              |        |                            |
|         |       |         |                |                           |        |            |        |              |        |                            |
|         |       |         |                |                           |        |            |        |              |        |                            |
|         |       |         |                |                           |        |            |        |              |        |                            |
|         |       |         |                |                           |        |            |        |              |        |                            |
|         |       |         | 1              |                           |        |            |        |              |        |                            |
|         |       |         |                | -,                        |        |            |        |              | ****** | to an extend of the common |
| -       |       |         |                |                           |        |            |        |              |        |                            |
| (0.000) |       |         |                | V + 0 D # V D D D D D D D |        |            |        |              |        |                            |
|         |       |         |                |                           |        |            |        |              |        |                            |

#### **PETITION**

The undersigned residents and/or land owners of Walworth County hereby petition Walworth County and the Wisconsin Department of Transportation to not expand plans to make US Highway 12 between Elkhorn and Whitewater, Wisconsin into a four lane highway on the existing route in the Walworth Jurisdictional Highway plan or Smart Growth Plans or SEWRPC plans.

| Name   | Address             | Date   |
|--|---------------------|--|
| C. PLUNKETT  | 2203 CEDAR ST R.M.  | 8-7-09   |
| Claudia necholsk   | i W 4969 Spurk Ad   | 8/7/09   |
| Agren Forth  | N7163 Poplar Lane   | 8/7/09   |
| Luis Solarel   | 125 Blm &t Dalalan  | 8/7/09   |
| Tod Jester   | W 5092 Engle Druc   | 8/4/09   |
| Lusha L. Pelman  | V N6776 Gilbert St  | 8/9/09   |
|  | W5460 Acoru Way     | 8/9/09   |
| Wan Kraemer  | WELL HAF RD         | 8-9-09   |
| Ligg thift.  | WSGOT TEHLIBRIAL Rd | 8-9-09   |
| Katring Baile  | N7156 Lakeshore Ave | 8/10/09  |
| Diame First  | Inger WSIN STrawber | MYM 8/10/09  |
|  | 7                   | 3  |
|  |                     |  |
| NATIONAL CONTRACTOR OF THE PROPERTY OF THE PARTY OF THE P |                     |  |
|  |                     |  |
|  |                     |  |
|  |                     |  |
|  |                     | AD AND PROCESSION OF SECURITY OF THE SECURITY OF A SECURITY AND ARROWS AN ARROW AND ARROWS AND ARRO |
|  |                     |  |
|  |                     |  |
|  |                     |  |
|  |                     |  |

#### PETITION

The undersigned residents and/or land owners of Walworth County hereby petition Walworth County and the Wisconsin Department of Transportation to not expand plans to make US Highway 12 between Elkhom and Whitewater, Wisconsin into a 4 lane highway on the existing route in the Walworth Jurisdictional Highway plan or Smart Growth Plans or SEWRPC plans.

| Name Roy  | 120          | Address  |  | Date      |              |
|-----------|--------------|--|--|-----------|--------------|
| Wendy     | PeTerson     | W5110 ST   | wort Dr. El                              | KHorn     | 8-7-09       |
| Luces     |              | W5/20 Sk   | wost Dr ETA                              | Horn      | 8/8/09       |
| William   | Model        | 16/64  |  |           | 3/8/09       |
| Row       | ia Delle     |  | 685 15tor                                | e Ellbor  | 2 8/8/09     |
| Kangy     | Morlins      |  | ZAYSHONE                                 |           | /. //        |
|           | Zuts/        |  | Condall In                               |           |              |
| LINDA     | ZENGER       | N7673 K  | ENDELL Dr.                               | ELKHOR    | NW18/8/09    |
| Richard   | Dangen       | N7673  | RENdeu DR                                | ELKHORN   | , WI 8/08/09 |
| 1.//_     | RICK LANGES  | N7680 RE   | NOTUL DR                                 | ECKHORN U | u e/e/09     |
| B. Miches | Bill Nichols | WS149 S  | tewart or                                | ECKHORN U | 11 8/8/09    |
| Janny     | Jewman       | W5036  | Hawk                                     | Ophor, 1  | N1 8-8-09    |
| All       | Ost muge     | Ci 5/39  | 1 spugget De                             |           |              |
| Tw        | Ywo          | W 5091   | HAWK                                     | ELKho     | NN 8/8-/09   |
| SH        | J Plyman     | N7696  | 1 st Ace                                 | + Itho    | on 8/9/09    |
|           |              |  | *****************                        |           |              |
|           |              | at will the designation of the following consequent to the second consequence to the second cons | ***************************************  |           |              |
|           |              |  | 4000-400-604-000-600-600-600-600-600-600 |           |              |
|           |              |  |  |           |              |
|           |              | a thinky pung per anti-dynap na er del fils anna de refer in   | <u> </u>                                 |           |              |
|           |              |  |  |           |              |

The undersigned residents and/or land owners of Walworth County hereby petition Walworth County and the Wisconsin Department of Transportation to not expand plans to make US Highway 12 between Elkhom and Whitewater, Wisconsin into a 4 lane highway on the existing route in the Walworth Jurisdictional Highway plan or Smart Growth Plans or SEWRPC plans.

| Name -   | Address  |                          | Date                                    |  |
|--|--|--------------------------|---|--|
| Juhrel Chy   | - W495   | 5 Orkivood               | Dr. East Tree                           | 4 8-7-09   |
| Nancy & ney or   | W4955 6  | newood Dr                | East Truy                               | 8-7-09   |
| Su Short   | W4943 Da   | Shwood Drive             | Cost Troy                               | 8-7-09   |
| Im Acon  | W4943 0  | AKWEND ON                | Cost Troy                               | 08-07-09   |
| and the second s |  |                          | ,                                       |  |
|  | AND THE PERSON NAMED IN COLUMN TO TH |                          |   |  |
|  |  |                          |   |  |
|  |  |                          |   |  |
|  |  |                          |   |  |
|  |  | ************************ | *************************************** |  |
|  |  |                          |   |  |
|  |  |                          |   |  |
|  |  |                          | 515444115411541154115411541154115411541 |  |
|  |  |                          |   |  |
|  |  |                          |   |  |
|  | Managa a a a a a a a a a a a a a a a a a   |                          |   | and the state of t |
|  |  |                          |   |  |
|  |  |                          |   |  |
|  |  |                          |   |  |
|  | THE REAL PROPERTY SERVICE AND  |                          |   | de hande des divertisation representatives de des section de 160% des  |
|  |  |                          | *****************                       |  |
|  |  |                          |   |  |
|  |  |                          |   |  |

**PETITION** 

Petelivar Nous Celus

The undersigned residents and/or land owners of Walworth County hereby petition. Walworth County and the Wisconsin Department of Transportation planning committees to not expand. US Highway 12 between Elkhorn and Whitewater, Wisconsin into a four lane highway on the existing route in the Walworth Jurisdictional Highway plan or Smart Growth Plans or SEWRPC plans.

| Jurisdictional Highway plan or Smart 0 | Growth Plans or SEWRPC plans. |          |
|--|-------------------------------|----------|
| Name Carol Kratersen                   | Address Elkhonn, with         | Date     |
| Gerald T. Petersey<br>Suald > Butus    | N7622 Pleasand Pt Civ         | 8/6/09   |
| John Overot                            | 105450 Greening RU            | 8/8/09   |
| an bahowski                            | W5798 N. DRIVE                | 8/8/09   |
| Kinnerh Brown                          | N7768 Laura LN                | 8/19/09  |
| MARY BRAVER<br>Mary Bran               | N7768 Cavra Lu                | 8/10/65  |
| Cathe Lyando                           | N7787 Laura Ker.              | 8-10-09  |
| Jul 6                                  | N7787 Laura LN.               | 8/10/09. |
| Gernette Kudick                        | N7755 Laura In                | 8/10/09  |
| David Smann Gree                       | N7714Lawa Lane                | 8/10/09  |
| May bu                                 | N7714 Loung Lane              | 8-10-09  |
| V                                      |                               |          |
|  |                               |          |
| 4442488444844848488484848484           |                               |          |
|  |                               |          |
|  |                               |          |
|  |                               |          |
|  |                               |          |
|  |                               |          |
|  |                               |          |

#### **PETITION**

The undersigned residents and/or land owners of Walworth County hereby petition. Walworth County and the Wisconsin Department of Transportation planning committees to not expand. US Highway 12 between Elkhorn and Whitewater, Wisconsin into a four lane highway on the existing route in the Walworth Jurisdictional Highway plan or Smart Growth Plans or SEWRPC plans.

| Av   | Name                                    | Address Elkhom, we      | Date                                    |
|------|---|-------------------------|---|
| W    | Caroltaterna                            | N7622 Appent Pt. Circle | 8/6/09                                  |
| Ju   | Suald Status                            | N7612 Pleasand Pt Civ   | 0/8/09                                  |
| de   | of John Duerot                          | 65450 GREEning ROM      | 8/8/09                                  |
| del  | an bochowski                            | W5798 N. DRIVE          | 8/8/09                                  |
| ORIG | V - V                                   | N9781 LAUKH LANC        | 8110-09                                 |
| OW   | 4 Lynn J. Jeka                          | N 4781 Laure Lane       | 8-10-09                                 |
|      | 0 0                                     |                         |   |
|      |   |                         |   |
|      |   |                         |   |
|      |   |                         |   |
|      |   |                         |   |
|      | *************************************** |                         |   |
|      |   |                         |   |
|      |   |                         |   |
|      |   |                         |   |
|      |   |                         | *************************************** |
|      |   |                         |   |
|      |   |                         |   |
|      |   |                         |   |
|      |   |                         |   |
|      |   |                         | ~~                                      |
|      |   |                         |   |

PETITION

The undersigned residents and/or land owners of Walworth County hereby petition Walworth County and the Wisconsin Department of Transportation to not expand plans to make US Highway 12 between Elkhorn and Whitewater, Wisconsin into a 4 lane highway on the existing route in the Walworth Jurisdictional Highway plan or Smart Growth Plans or SEWRPC plans.

| Name    | 1 , 1.     | Address                      | 01 1               | Date      |         |
|---------|------------|------------------------------|--------------------|-----------|---------|
| Waugh   | (Behin     | W4947 O                      | <u> Pakuroel v</u> | /r Mu     | 96,09   |
| Same C. | Mully 1    | V49560A                      | KWOOD DR.          | É         | 3-6-09  |
| Kaye R. | Mueller a  | 04956 Oak                    | evered Dr          | J         | 0-6-09  |
| Do      | Zugan n    | 14952 O                      | ohund Dy           | . 8       | -6-09   |
| Carol 9 | Burny W    | 495200                       | kund S             | n. 8/     | 16/09   |
| R/de    | rear D     | W4920                        | Oaluvoo            | 8         | 609     |
| Geans   | Limano     | W4920                        | Oasewood           | D0 8      | 6.09    |
| Patria  | a abehren  | 2 624947                     | OAKWAU DIZ         | : EOTTVUY | 8-6-09  |
| Sarber  | Sten       | #1 49 38                     | Mukwod No          | li d      | 8-6-09  |
| 150     | Ster       | _/V8/4/                      | onhwood v          | 134.      | 8-6-09  |
|         |            |                              | ipper Gaku         |           | 8-6-09  |
| Donna   | Lableki N  | 8/50 lepper D                | akwood Lane        | £         | 8-6-09  |
| Thomas  | Sulsa'     | N 8450 P                     | erwoukwood         | 44.       | \$-6-09 |
| Ellen 3 | Burneep 1  | 18119 Pleasani               | Pake Ref East 7    |           | 8-6-09  |
| Lee     | Dark PRUPE | ery TRUSTEE)<br>14914 HANCOC | - LANE, GAST       |           | 8-6-09  |
| MicHE   | FL J. Ux   | Jun W4                       | 928 Houteoc        |           | 1-6-09  |
|         | a a mon    |                              | 973 Oakur          |           | 8-6-09  |
| SBA     |            |                              | 173 Oakson         |           | 8-6-09  |
| y ac    | h Ill zu   |                              | 59 OKICW 00        |           | 8.6-09  |
| Dust    | Jelgen     |                              | 9 Ouk woo          | O.        | 8-6-05  |
| Ulx     | ason       | W 496                        | 3 ONKN             | 00D DR    | 89-09   |

The undersigned residents and/or land owners of Walworth County hereby petition Walworth County and the Wisconsin Department of Transportation to not expand plans to make US Highway 12 between Elkhom and Whitewater, Wisconsin into a 4 lane highway on the existing route in the Walworth Jurisdictional Highway plan or Smart Growth Plans or SEWRPC plans.

| Name           | Address              | Date                 |
|----------------|----------------------|----------------------|
| agous Confray  | WUSGEN. Labooker     | Dr 8-6-07            |
| Russel Jak     | 228 Westura PA       | Elblon 8.6.09        |
| Carel Satta    | 228 Westward Dr.     | Ellan 8-6-09         |
| Jae Loeffle    | 740 N. PATriciA      | St. ElKhorn 8-6-09   |
| To Time        |                      | - Elkhon 86-09       |
| Hather Flett   | W5413 Schmidt        | Rd. Elkhorn 8-60     |
| F GWATE O      | H5860 HY17           | Ellton 8-6           |
| The Kan        | N6427 US Hu          | 12 21Khorn W1 8-61   |
| May Mindel 1   | 14197 County RlP.    | DELAVA W1531158      |
|                |                      | eneus WI 86-2009     |
|                |                      | 5/KhORY WI 8-6-09    |
|                | Ub107 STALLMAN RD    |                      |
|                |                      | EUCHORN Wi 8-6-0     |
| DENNIS JOHNSUN | NS236 BOWEL QD       | ELTHORN WI 8-6-0     |
| Com Vaix 4     | 14603 Leins M. 111   | Pd FastTory WI 8/6/6 |
| Jon Variet a   | 14603 Leins Mill A   | of Eastley WI 8/6/0  |
| Tour Thise     | OSSIA BONDO Pol El   | Man 1015 8-6-09      |
|                |                      | Elthon 86-09         |
|                | Good F. Marlet St El |                      |
|                | d ws424 Eiknom       |                      |
| mairen oneu    | 1 N7465 Mendowlard   | Pr (-6-00.           |

PETITION

The undersigned residents and/or land owners of Walworth County hereby petition Walworth County and the Wisconsin Department of Transportation to not expand plans to make US Highway 12 between Elkhorn and Whitewater, Wisconsin into a 4 lane highway on the existing route in the Walworth Jurisdictional Highway plan or Smart Growth Plans or SEWRPC plans.

| Name              | Address      | -0.4       | D    | ate       |        |
|-------------------|--------------|------------|------|-----------|--------|
| Janalet (3 3 feet |              |            |      |           | 8-7-09 |
| Janet 5 abell     | W4935 F      | allock On  | . 80 | Chom      | 8-7-09 |
| Many Modey        | W4941        | PADDOCK DY | · E  | (Khorn    | 8/7/09 |
| Tim Wars          | W4945 Pa     | dack un    | Ell. | <u></u>   | 8-7-09 |
| CRT wh            |              |            |      |           | 8-1-09 |
| Shetara Da De     |              |            |      |           | 8-1-09 |
| Deramon, Do       |              |            |      |           |        |
| 1901              |              |            |      |           |        |
| Rungell & Ba      |              |            |      |           |        |
| Muhle Mr. Berl    |              |            |      |           |        |
| Stephanewa        |              |            |      |           |        |
| Christine Ghil    |              |            |      |           |        |
| De ghilan         |              |            |      |           |        |
| Kamar M. Aldreil  |              |            |      |           |        |
| Carol Person      |              |            |      |           |        |
| afferme Deter     |              |            |      |           |        |
| Their & Buston    | = W5071      | Paddock O. | Elk  | hon WI    | 8/7/9  |
| Was Malint        | 1 60 50 S6 / | Adona CT   | Elki | lam WI ?  | 8-7-09 |
| Hie Showed        | ,            |            |      |           |        |
| Joan Drockoushi   | W5073        | Aldonact   | E    | thorn WI  | 8-7-09 |
| Chris Nerin       | W5019        | Aldena Ct. | EI   | Chorn, WI | 8-7-09 |

#### **PETITION**


The undersigned residents and/or land owners of Walworth County hereby petition Walworth County and the Wisconsin Department of Transportation to not expand plans to make US Highway 12 between Elkhorn and Whitewater, Wisconsin into a 4 lane highway on the existing route in the Walworth Jurisdictional Highway plan or Smart Growth Plans or SEWRPC plans.

|   | •  |  |  |
|---|--|--|--|
| Name  | Address  | Date   |  |
| Leith m Ki  | wie W 5022   | ALDONACK+ 8-7-2009   |  |
|   | W5069 Aldon  |  |  |
| // // /   | VSOTA Alde   |  |  |
| Marelyn C. Bran   | nez W5072 Aldor  | ra Ct 8-7-09   |  |
| ^ ^   | 2 N2774 Cty Rd   | _  |  |
|   | 1 N 2073 Huy   |  |  |
|   | W6010 Moiner H   |  |  |
|   | 1213 Longreadle Li   |  |  |
| Kun Tal   | W5715 NineIn   | dia Tr. 8/7/05   |  |
| allen M. Ads  | Lu W5/08 Ware  |  |  |
|   | /  | a Cf telehow 8/7/09  |  |
| Count James   | w 509, ald   | 1- Elben 8/5/09  |  |
|   |  |  |  |
|   |  |  |  |
|   |  |  |  |
|   |  |  |  |
|   | SECON STUDY, NO SECON STEELED STUDY OF THE SECON ST |  |  |
|   |  |  |  |
| Name and the parties are also are distincted the field of Trappe and have the second Print, and other and the All The | and the color and the color and the color and different and the color an | HINDS BAN ONLY OF THE BAY BAY BY THE SENSE OF THE SENSE BANK THE SENSE OF THE SENSE |  |
| And at each the good review springers and majories their at most of significant group, as group as them to be         | ,,,,,,,,,,,,,,,,,,,,,,,,,,,,,,,,,,,,,,   |  |  |
|   |  | Prompts when delayer as each do not did the Mitchell Lyphill (in the section is the first first and all the Mitchell and All the Mitche |  |
|   |  |  |  |

#### PRESENTATION BY COMMISSION STAFF AT THE PUBLIC INFORMATIONAL MEETING AND HEARING



## **Preliminary Recommended** Jurisdictional Highway System Plan for Walworth County





#150858

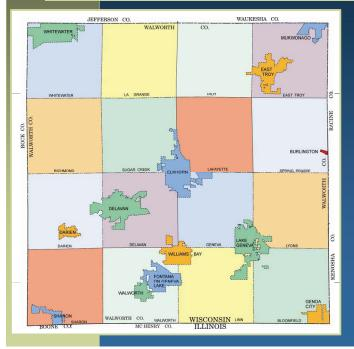
### Introduction

### Walworth County Jurisdictional Highway System **Plan**

- Update to original plan prepared in 1973, and reviewed and updated four times over past 35 years
- Long-range plan considering both existing and future needs
- Two types of recommendations
  - Level of government—state, county, or local—which should have jurisdictional responsibility for each arterial street and highway in Walworth County
  - New arterial facilities and widening of existing facilities with additional traffic lanes
- **Advisory plan**



## Walworth County Jurisdictional Highway Planning Committee

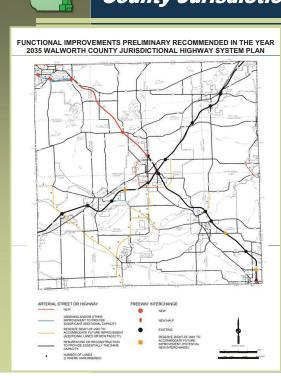


- Guides planning effort
- Liaison to the governments responsible for implementing plan
- Representatives from:
  - Each of the 28 cities, villages, and towns in the County
  - Walworth County
  - Wisconsin Department of Transportation
  - U.S. Department of Transportation

3



Preliminary Recommended Functional Improvements Under the Year 2035 Walworth County Jurisdictional Highway System Plan



- New arterial facilities and widened existing arterial facilities.
- Preliminary recommended by the Walworth County Jurisdictional Highway Planning Committee.
- 485 miles of planned arterials
  - 450 miles will require only preservation, or resurfacing and reconstruction
  - Eight miles will require widening to provide additional traffic lanes
  - 27 miles of new facilities

4



## USH 12 Between Cities of Elkhorn and Whitewater

- Two alternative improvements to USH 12 were considered:
  - The long planned extension of the USH 12 freeway between the Cities of Elkhorn and Whitewater.



 The widening of the existing surface arterial route of USH 12 to four traffic lanes between the Cities of Elkhorn and Whitewater.

5



## Need for Improvement of USH 12

## Segments of USH 12 are approaching design capacity.

- Between USH 12 freeway in the City of Elkhorn and a point north of CTH A:
  - Current average weekday traffic volumes on this segment of USH 12 are approaching the design capacity of the existing two lane facility.
  - Additional capacity would potentially be needed in the short term.
- For the remainder of USH 12 to the City of Whitewater.
  - Forecast long term future average weekday traffic volumes are expected to approach or exceed the design capacity of the existing two lane facility.
  - Additional capacity would potentially be needed in the long term (20 to 30 years in the future).



## USH 12 Alternative—Freeway Extension

The long-planned and officially mapped alignment of the USH 12 freeway extension.

- Recommended in State and regional plans in the mid-1960's, and in the original Walworth County jurisdictional highway system plan adopted in 1973.
- Portion of the right-of-way officially mapped by the Wisconsin Department of Transportation in 1967.
- Could be implemented in stages.

7



## USH 12 Alternative—Widen to 4 lanes existing USH 12

The reconstruction and widening of the existing route of USH 12 from two to four traffic lanes

- Reconstruct as a surface arterial (not as a freeway) maintaining at grade intersections.
- This facility would be constructed as a fourlane divided facility (some stretches could be undivided).
- Speed limits could range from 45 to 55 miles per hour.

8



## Comparison of USH 12 Alternative Improvements

## Advantages – Widening Existing USH 12 to Four Lane Surface Arterial

- Lower construction costs.
- Potentially less property acquisition.

### **Advantages – Extending USH 12 Freeway**

- Higher speed facility providing greater accessibility.
- Safer facility (Freeway crash rates are onehalf that of four lane arterials).

9



# Walworth County Jurisdictional Highway Planning Committee Preliminary Recommendation

- Continue to recommend the long planned extension of the USH 12 freeway between the Cities of Elkhorn and Whitewater.
- WisDOT should conduct as soon as possible the necessary preliminary engineering and environmental impact study of the USH 12 corridor between the Cities of Elkhorn and Whitewater.
  - WisDOT would consider a number of alternative improvements, including these two alternatives.
  - Decision as to what would be built to be made by WisDOT following preliminary engineering and environmental impact statement.



# Preliminary Recommendations for Street and Highway System Jurisdictional Responsibility

- Recommendations for the level of government—state, county, or local which should be responsible for each street and highway.
  - Changes in land use, traffic volumes, and traffic patterns.

-1



## Jurisdictional Responsibility Classification Criteria

- Trips served the average trip length on each segment of the planned arterial street and highway system.
- Land uses served the areawide significance of land uses connected and served by the planned arterial street and highway system.
- Operational characteristics traffic volumes, travel speed, land access, system continuity, and facility spacing.

12



## Jurisdictional Responsibility Classification Criteria—continued

### **State Trunk Arterials**

- Serve routes of statewide and regionwide importance.
- Serve the longest trips, particularly trips through Walworth County and between Walworth County and other counties.
- Connect land uses of statewide and regionwide significance.
- Provide highest level of mobility (highest speed and lowest land access).
- Regional or interregional continuity.

13



## Jurisdictional Responsibility <u>Classification Criteria</u>—continued

### **County Trunk Arterials**

- Serve travel between the communities of Walworth County.
- Serve land uses of countywide importance.
- Provide intermediate level of traffic mobility.
- Provide intermediate level of land access service, and intercommunity system continuity.



## Jurisdictional Responsibility Classification Criteria—continued

### **Local Trunk Arterials**

- Serve predominately travel within the communities of Walworth County.
- Provide the lowest level of arterial traffic mobility.
- Provide highest degree of arterial land access service.
- Intracommunity system continuity.

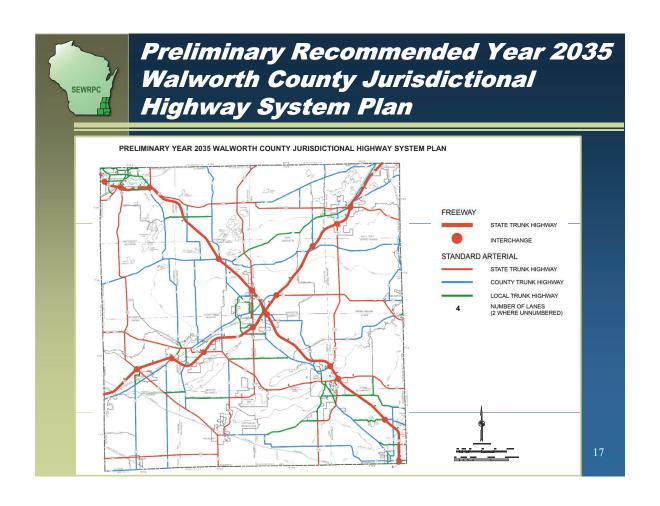
15

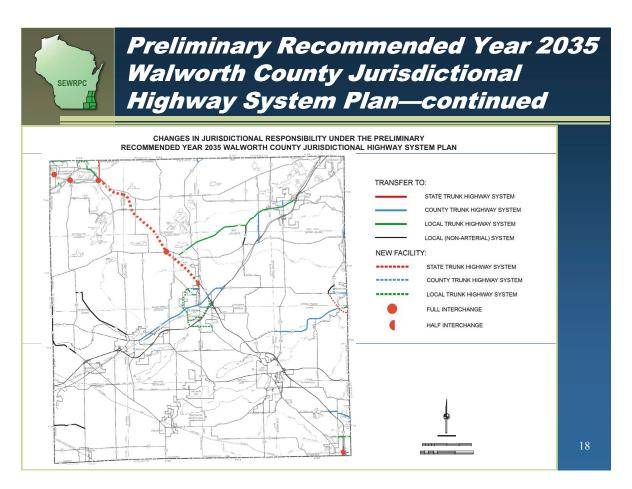


# Development of Preliminary Recommended Jurisdictional Classification

- The classification of each arterial facility in terms of trip service criteria (trip length).
- The classification of each arterial facility in terms of land use criteria.
- The classification of each arterial facility in terms of traffic volume.
- The combining and refinement of these three criteria and the application of the remaining criteria, including travel speed, system continuity, and facility spacing.

16







## Next Steps

- Prepare a record of the public comments.
- Advisory Committee to consider public comment and recommend final year 2035 Walworth County jurisdictional highway system plan.
- Final recommended year 2035 Walworth County jurisdictional highway system plan would then be considered by the Walworth County Board of Supervisors, and subsequently by the Southeastern Wisconsin Regional Planning Commission and each city, village and town within Walworth County.

19

#### DISPLAY BOARDS AVAILABLE FOR VIEWING AT THE PUBLIC INFORMATIONAL AND MEETING AND HEARING

### Walworth County Jurisdictional Highway System Plan

#### Introduction

- Update to original plan prepared in 1973, and reviewed and updated four times over the past 35 years
- Long-range plan considering both existing and future needs.
- Two types of recommendations:
  - Level of government--state, county, or local--which should have jurisdictional responsibility for each arterial street and highway in Walworth County.
  - New arterial facilities and widening of existing facilities with additional traffic lanes.
- Plan is advisory to the State of Wisconsin, Walworth County and the local governments in Walworth County.

### Walworth County Jurisdictional Highway System Plan

#### **Advisory Committee**

The Southeastern Wisconsin Regional Planning Commission (SEWRPC) is preparing the update to the Walworth County jurisdictional highway system plan under the guidance of the Walworth County Jurisdictional Highway Planning Committee. The Committee includes representitives from each of the 28 cities, villages, and towns in the County, the County itself, as well as from the Federal and State levels.

| Crawford, Shane                | Deputy County Administrator –<br>Central Services, Department of<br>Public Works, Walworth County |
|--------------------------------|---|
| Yunker, Kenneth R<br>Secretary | Executive Director, Southeastern<br>Wisconsin Regional Planning Commission                        |
| Abell, Joseph                  |   |
| Brandemuehl, Tom               | Public Works, Village of Mukwonago  |
| Brunner, Kevin M.              |   |
| Burwell, Dorothy C             |   |
| Duwe, David P                  |   |
| Dykstra, Diana                 | President, Village of Sharon  |
| Etten, Evelyn                  |   |
| Fero, Ron                      |   |
| Goad, Barry S.                 |   |
| Hoffmann, Pat                  |   |
| Johnson, Dewayne J             |   |
|                                | Wisconsin Department Of Transportation  |
| Jordan, Dennis                 |   |
| Kendall, John                  |   |
| Lauderdale, Daniel L           |   |
| Loesch, William R              |   |
| Logterman, Cecil R             |   |
| Mangold, William R             |   |
| McComb, Dwight E               |   |
|                                | Engineer, Program Development Engineer,   |
|                                | Federal Highway Administration,   |
|                                | U. S. Department of Transportation  |
| Mehring, Jerry                 |   |
|                                | Public Works, Village Williams Bay  |
| Monroe, Kenneth                |   |
| Redenius, Wayne                |   |
| Schiffleger, Bruno E           |   |
| Simons, Jim C.                 |   |
| Stoesser, John                 |   |
| Tapson, Samuel E               |   |
| Van Dreser, Jim                |   |
|                                | Public Works Committee  |
| Vander Veen, Edward            |   |
| Watters, Todd V.               |   |
| Wendorf, Mark E                |   |
|                                | City of Delavan   |
| Wolfgram, Jim                  |   |
|                                | Town of Linn  |

### Walworth County Jurisdictional Highway System Plan

## USH 12 Between Cities of Elkhorn and Whitewater

- Two alternative improvements to USH 12 were considered:
  - The long planned extension of the USH 12 freeway.
    - Recommended in State and regional plans in the mid-1960's, and in the original Walworth County jurisdictional highway system plan adopted in 1973.
    - Portion of the right-of-way officially mapped by the Wisconsin Department of Transportation in 1967.
    - Could be implemented in stages
  - The reconstruction and widening of the existing route of USH 12 as a surface arterial (not as a freeway) from two to four traffic lanes.
    - Would be constructed as a four lane divided facility, though some stretches could be constructed as undivided.
    - Speed limits could range from 45 to 55 miles per hour.

## Walworth County Jurisdictional Highway System Plan

## USH 12 Between Cities of Elkhorn and Whitewater



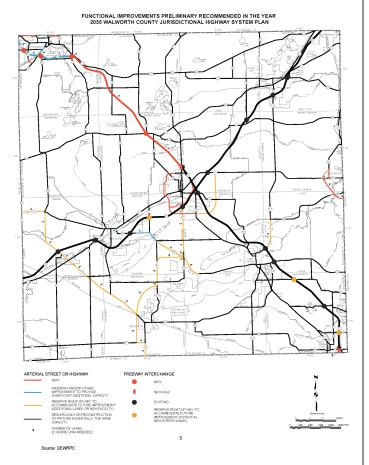
| COMPARISON OF USH 12 ALTERNATIVES BETWEEN THE USH 12 AND STH 67 INTERCHANGE AND CTH P |
|---|
|---|

|  | USH 12 Atternatives   |  |  |  |
|--|---|--|--|--|
| Evaluation Measures                      | Long-Planned Freeway Extension*                                     |  | Existing USH 12<br>Surface Arterial Widened<br>to Provide Four Traffic Laries* |  |
| isruptions                               |   |  |  |  |
| Right-of-Way Acquisition                 |   |  |  |  |
| Resistential Units                       |   | 40   | 11   |  |
| Businesses                               |   | 1  | 8  |  |
| Institutional Buildings                  |   |  | 1  |  |
| Acres                                    |   | 491  | 66   |  |
| Primary Environmental Corridora (acres)  | 44  |  | 21   |  |
| Secondary Environmental Confdors (acres) |   | 5  | >1   |  |
| Isolated Natural Resource Area (acres)   |   | 15   |  |  |
| Wetlands (acres)                         |   | 19   | 6  |  |
| Prime Agricultural Land (acres)          | 291   |  | 34   |  |
| Capital Costs (2006 Dollars)             | Initial Two-Traffic<br>Lane Arterial<br>without Grade<br>separation | Ultimate Four-Traffic<br>Lane Freeway with<br>Grade Separation | Four-Traffic Lane<br>Surface Arterial  |  |
| Construction                             | \$37,200,000  | \$100,000,000  | \$55,000,000   |  |
| Right-of-Way                             | \$16,700,000  | \$16,700,000   | \$9,200,000  |  |
| Total                                    | \$53,900,000*   | \$116,700,000°   | \$64,200,000   |  |

Advanta State Forest which have been dissignated as natural state of distancial or grades algorithment, according to a state of the sta

The existing route of USH 12 would be reconstructed and widened to four times as a surface arterial (not as a fleeway) maintaining at grade intersections.

Switzer SPINRPPC



## Walworth County Jurisdictional Highway System Plan

## USH 12 Between Cities of Elkhorn and Whitewater

- Walworth County Jurisdictional Highway Planning Committee recommendation:
  - Continue to recommend the long planned extension of the USH 12 freeway between the Cities of Elkhorn and Whitewater.
  - WisDOT should conduct as soon as possible the necessary preliminary engineering and environmental impact study of the USH 12 corridor between the Cities of Elkhorn and Whitewater.
    - WisDOT would consider a number of alternative improvements, including the planned extension of the USH 12 freeway, and the widening of the existing surface arterial from two to four traffic lanes.
    - Decision as to what would be built to be made by WisDOT following preliminary engineering and environmental impact statement.

## Walworth County Jurisdictional Highway System Plan

## Preliminary Recommendations for Street and Highway System Jurisdictional Responsibility

 Purpose is to make recommendations for the level of government--state, county, or local--which should be responsible for each segment of arterial street and highway in Walworth County.

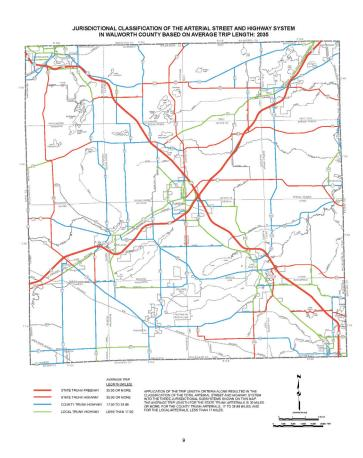
## Jurisdictional Responsibility Classification Criteria Used to Develop Plan

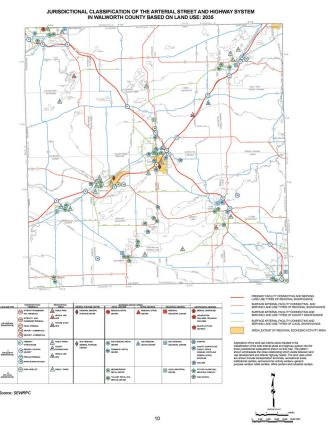
- Trips served the average trip length on each segment of the planned arterail street and highway system.
- Land uses served the areawide significance of land uses connected and served by the planned arterial street and hay system.
- Operational characteristics traffic volume, travel speed, land access, system continuity, facility spacing.

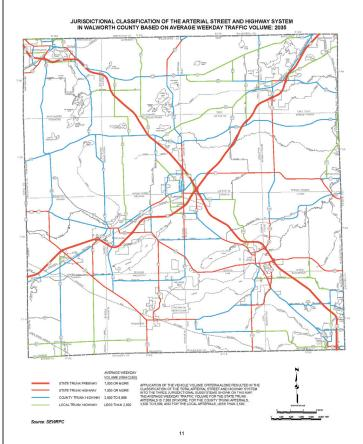
### Walworth County Jurisdictional Highway System Plan

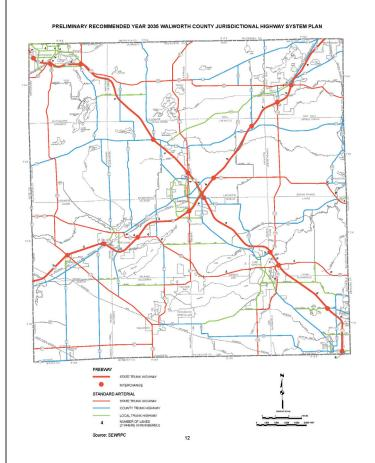
#### Development of Preliminary Recommended Jurisdictional Plan

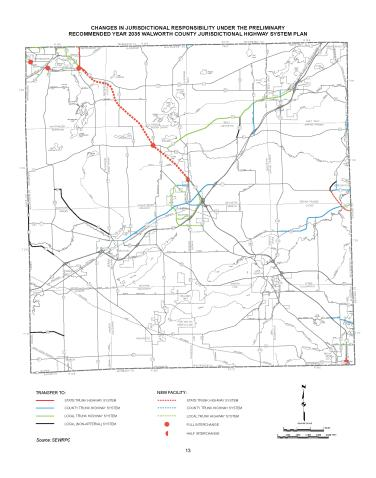
- All segments of arterial street and highway in Walworth County were classified into one of three categories: state trunk, county trunk, and local trunk.
- The classification of the arterial streets and highways involved four major steps:
  - The classification of each arterial facility in terms of trip service criteria (trip length).
  - The classification of each arterial facility in terms of land use criteria.
  - The classification of each arterial facility in terms of traffic volume.
  - The combining and refinement of these three criteria and the application of the remaining criteria, including traffic mobility, system continuity, and facility spacing.











### Appendix B

WRITTEN COMMENTS RECEIVED BY THE COMMISSION STAFF REGARDING THE PRELIMINARY RECOMMENDED YEAR 2035 WALWORTH COUNTY JURISDICTIONAL HIGHWAY SYSTEM PLAN

#### Appendix B-1

#### WRITTEN COMMENTS RECEIVED FROM ELECTED OFFICIALS

#### TOWN OF DELAVAN

Walworth County, Wisconsin 5621 Town Hall Road, Delavan, Wisconsin 53115 (262) 728-3471 FAX (262) 728-3473 Email clerk@townofdelavan.com Hours: M – F, 8:30 AM – 4:30 PM

DOROTHY BURWELL, Town Chair HERB SESSNER, Supervisor BARB MILITELLO, Supervisor RYAN SIMONS, Supervisor RICHARD BONSALL, Supervisor

DIXIE BERNSTEEN, Clerk LAURA DUCHEMIN, Treasurer JOHN OLSON, Administrator

April 16, 2010

Mr. Kenneth R. Yunker, Executive Director Southeastern Wis. Regional Planning Commission W239N1812 Rockwood Drive P O Box 1607 Waukesha, Wisconsin 53187-1607



Dear Mr. Yunker:

Re: WCJHS 2035 plan

Enclosed please find several petitions expressing opposition to the proposed four lane Highway 50 through the Delavan Inlet area. We would appreciate your including these petitions and this letter in the public comment portion of your report.

Many residents do not feel there is a need for the additional lanes but our main concern is that we have spent millions of federal, state and local tax dollars rehabilitating the lake and are now spending a great deal of money to maintain this lake. Data from the United States Geological Survey indicate that chloride level has risen since 1960 from 13 mg/L to 54.6 mg/L in 2009. To double the lanes would certain create additional chloride levels in the lake.

If Highway 50 is to be widened because of traffic count, the location should be away from Delavan Lake. We have been lead to believe that it is far more cost effective to build a new highway all at once rather than in sections, so we do not understand why the DOT would want to build Highway 50 in sections.

Very truly yours,
Danothy C. Burwill
Dorothy C. Burwell
Town Chair

#### HIGHWAY 50 EXPANSION PETITION

The undersigned object to the present proposal in the Walworth County Highway System 2035 proposed plan. The lack of available land will require disruption to businesses and residential units. Recent studies have raised concerns about the affect of salt/ehloride on lakes, streams and rivers. Taxpayers have spent a considerable amount of money to maintain Delavan Lake and we must protect the lake. Please consider a different route for a four lane highway expansion of Highway 61.

| NAME           | ADDRESS   | DATE   |
|----------------|---|--|
| Elsen Weine    | ucl 35945+ Hwy50  | 4/3/10   |
|                |   | 4/6/10   |
| Christing Gors | 2592N. Show Dr.   | 4/6/10   |
| PESchitt       | 115 MARINO AVE  | 4/6/10   |
| Tun Delan      | 154 Andrew Are Darin  | 4-7-10   |
| Julie Zomer    | 232W FREMONT St. Derier                                       | 4-7-10   |
|                | id NISA 6 Crs. Rd. WALW                                       |  |
| 7.884 Y        | y 2118 Hillerest Dr. Dele                                     |  |
| Jan 1          | lutw 1725 So Show   | Dr. Oelsvon Wi   |
| THE MOST       | Duns Pagardy<br>DWELL W3229 Lake For<br>_ 2380 Bog Rd Delavas | DARIW WE 53  |
| Kothryn Pa     | well warza Lake For   | estin when y   |
| marie nelson   | _ 2280 Bog Rd Delavas   | - General 53147  |
| Saubrabhiti    | vey 174 marino Delaus   | on WI 53/15  |
| Josie Sulliu   | ian 4333 N. Montiello Chy                                     | ev 4/9/10  |
| 1-Olles        | 2129 Lion R1, De  | Jan 4/10/10  |
| Liwited        |   | Justy 4/10/10  |
| gones John     |   | the state of the s |
| Carolyn Fly    |   | V  |

#### HIGHWAY 50 EXPANSION PETITION

The undersigned object to the present proposal in the Walworth County Highway System 2035 proposed plan. The lack of available land will require disruption to businesses and residential units. Recent studies have raised concerns about the affect of salf-vloined on lakes, streams and rivers. Taxpayers have spent a considerable amount of money to maintain Delavan Lake and we must protect the lake. Please consider a different route for a four lane highway expansion of Highway 50.

| NAME             | ADDRESS          |             | DATE      |
|------------------|------------------|-------------|-----------|
| Tomlamb          | W 6881 S Shore   |             | 4-6-10    |
| CHRISTINE FEENEY | 5106 Hwy 50      | Α           | 4/6/10    |
| Sen Uppling      | NZ862 Walde      | dh.         | 46/10     |
| Bichard Rox      | 1426 Bld 26      | LN          | 46-10     |
| I CARSTOREN      | N3340 Marze Ro   | 1 Lateberer | 4-6-10    |
| A LENON          | 2803 WELLS 8     | ELAVAN      | 4-6-10    |
| S. Richardson    | SSSI Edepwalir C | + bebran    | 4-7-10    |
| 1                | Quoi Nason St    |             | 4/7/10    |
| 3 000 0 3        | 417 5 SHOTE      |             | 1/7/10    |
| Restare?         | 371 Frost        | WB L        | 110       |
| Unanil attende   | 5065 HU.         | SC          |           |
| The Clays        | 2804 JONES ST.   | DELAVAN     | 4.6.10    |
| TACH             | 3429 S.S. DRI    | 16 -        | 4/07/2010 |
|                  | 5437 Huy 50      |             | 4/07/2010 |
| Ina Blackman     | 703 Richards 84  |             | 4/7/2010  |
| En me way        | 5559 Edge Wa     | ter ct      | 4/7/2015  |
| Shacus Ketrand   | 1422 Soul        | L Khing     | 4/9/10    |
| Jally Arac       | - 1605 JACKSON   | 1 fK        | 4-7-10    |
| ~ 0              |                  |             |           |

#### HIGHWAY 50 EXPANSION PETITION

The undersigned object to the present proposal in the Walworth County Highway System 2035 proposed plan. The lack of available land will require disruption to businesses and residential units. Recent studies have raised concerns about the affect of salf-vlohride on lakes, streams and rivers. Taxpayers have spent a considerable amount of money to maintain Delavan Lake and we must protect the lake. Please consider a different route for a four lane highway expansion of Highway 50.

| NAME<br>Joth BEIGET | ADDRESS 4985 Huy 50 Refron wi | DATE  Z// \$ / Job |
|---------------------|-------------------------------|--------------------|
| Benthays            |                               | 4/03/10            |
| ERENEMO             | 546 PARK AVE DELAVAN          | 4.5.10             |
| Shannon Rambdo      | 1 3317 PrairieD Delavan u     | VI 415/10          |
| Mle Bril            | > 441915011 LPPC              | the 4/s/10         |
| (DIVIA OHO          | age 286 mabie St Delavi       |                    |
| aniho               | Bliker 2816 mabiest           |                    |
| The state of        | 4985 Hay 50 Dela              | un 4/5/10          |
| BRANTOON DRA        | THER WYOIT # 1 Greatwood      |                    |
| Dollyn Thoma        | S 2803 TILDEN Del             | avan 4/5/16        |
| Lather Marche       | 3244 chicago lib De           | lavan 4/5/0        |
| Cipe AN             | www.4/02 oranges              |                    |
| amandy Parety       | 700 bailey Rd                 |                    |
| Jud Wat             | 1308 fivire le                | NON 4-5-10         |
| both lese           | 25 2910 Typer                 | Delavar            |
| Thun Thely          | 2607 mason St.                | Delavan            |
| Michelle Than       | ras Ck. Geneva                | 4/4/10             |
| Me Handry           | DEVANA                        | 4/6-10             |
| Jon                 |                               | 56                 |

#### HIGHWAY 50 EXPANSION PETITION

The undersigned object to the present proposal in the Walworth County Highway System 2035 proposed plan. The lack of available land will require disruption to businesses and residential units. Recent studies have raised concerns about the affect of salt/chloride on lakes, streams and rivers. Taxpayers have spent a considerable amount of money to maintain Delavan Lake and we must protect the lake. Please consider a different route for a four lane highway expansion of Highway 50.

| NAME            | ADDRESS                        | DATE         |
|-----------------|--------------------------------|--------------|
| Suze Williams   | Hy 67                          | 4-4-10       |
| Adol Soluth     | S. Sh. Dr.                     | 4/4/10       |
| Alabanta Givo   |                                | 4410         |
| MARK            | DECAUAY                        | 4/4/10       |
| BU WESTEROILS   | Delman                         | 4-4-10       |
| Pyre Rawces     | 3469 Prairie Dr.               | 4/4/10       |
| La Bett         | Delavar                        | 4-4-10       |
| mon             | Williams Bay                   | 4-4-16       |
| ( & mily Due    | esdu 1941 city in!             | 4-4-10       |
| Jen III         | 706 bailey                     | 4/4/1        |
| Will June       | SEDI MAME                      | 4/4/10       |
| adjungent       | 5560 STATERA 50                | 4/5/10       |
| Stullo          | 1209 Orang S&                  | 4/5/10       |
| Sinti           | 421 Fair Oaks Dr. Williams Bay | 4/5/10       |
| Whothe Schooler |                                | 4/510        |
| SUMME.          | Delaibu, W                     | 15315 4-5-10 |
| Roton Hone      |                                | 1 (-1        |
| John Eleson     | 542 VALENCIA DELAU             | AN 4-5-10    |
| 0               |                                |              |

#### HIGHWAY 50 EXPANSION PETITION

The undersigned object to the present proposal in the Walworth County Highway System 2035 proposed plan. The lack of available land will require disruption to businesses and residential units. Recent studies have raised concerns about the affect of salt/chloride on lakes, streams and rivers. Taxpayers have spent a considerable amount of money to maintain Delavan Lake and we must protect the lake. Please consider a different route for a four lane highway expansion of Highway 50.

|   | NAME /          | ADDRESS                        | 0          | DATE   |
|---|-----------------|--------------------------------|------------|--------|
|   | Carol Johns     | ADDRESS<br>h 703 Rokuls 1      | Waran, wi  | 4-4-10 |
|   | Dergut          | 3508 Hwy 5                     | io Coloman | 4-4-10 |
|   | Jasn K          | 5567 Edgewater                 | A Delavan  | 4/4/10 |
| ( | Jeto Backen     | 5567 Edgewater<br>1756 Genesee | Lak Gen    | 4-4-10 |
|   |                 | Delavan                        |            | 4/4/10 |
|   | //VCA           | dokun Huy                      | so /       | 1/4/10 |
|   |                 | V N3470 Petro                  |            | 4-4-10 |
|   | laron Valox Kee | Ellen                          | ed.        | 4-4-10 |
| - | Kosin Py        | en Delavanzu                   | Sougher    | 44/10  |
|   | - V             |                                |            | 1      |
|   | fun my          | LAKE GENE                      | UA         | GILLIA |
|   | Willem Jay      | Delevan                        |            | 4/4/10 |
|   | Jage Sh         | a granil                       | W          | 4/4/10 |
|   | Berjanin        | Hawkey Delaw                   | 91         | 4.4.10 |
|   | East Cut By     | p Delava                       | n          | 4.4.10 |
|   |                 | valski DELA                    | ren        | 4-4-1  |
|   |                 | was Darr                       |            | 4-4-1  |
|   |                 | Delavar                        |            | 4-4-15 |
|   | 14              |                                |            |        |

#### HIGHWAY 50 EXPANSION PETITION

The undersigned object to the present proposal in the Walworth County Highway System 2035 proposed plan. The lack of available land will require disruption to businesses and residential units. Recent studies have raised concerns about the affect of salt/chloride on lakes, streams and rivers. Taxpayers have spent a considerable amount of money to maintain Delavan Lake and we must protect the lake. Please consider a different route for a four lane highway expansion of Highway 50.

| NAME           | ADDRESS                      | DATE     |
|----------------|------------------------------|----------|
| Jave U. Snieus | The 2550 Tilden Aur          | 3/7/10   |
| Dean Poger     | elle-                        | 3-7-10   |
| 9 Kells        |                              | 3-7-10   |
| Reclinidy      | ahr                          | 4-7-10   |
| Tittany 1      | NESTOTOPES.                  | 4-7-10   |
| Somme.         | 1 Il Decen                   | 4-7-12   |
| Salas Led      |                              | y+3 10   |
| helder         | ll-                          | 4-8      |
| Dan            | Chaple                       | 4-6      |
| Variting (     | en hus                       | 40       |
| Berch          | ules                         | 4-8      |
| Carrie L C     | hapman Delavan WI            | 4-8      |
| Conno Dufn     | 314 Delavan Dr. Delavan      | 4/8/10   |
| Judathillian   | non 1427 Blodgett            | 4/8/10   |
| luan Fra ad    | #                            | 4-8-10   |
|                | Z 2425 Plante Vs<br>Delavour | 4-9-10   |
| Folly          | Street Delaran, WI           | 4-8-2010 |
| Tedag of       | Tolomberg Delavan            | 4-8-2010 |
| 0              |                              |          |

#### HIGHWAY 50 EXPANSION PETITION

The undersigned object to the present proposal in the Walworth County Highway System 2035 proposed plan. The lack of available land will require disruption to businesses and residential units. Recent studies have raised concerns about the affect of salt/chloride on lakes, streams and rivers. Taxpayers have spent a considerable amount of money to maintain Delavan Lake and we must protect the lake. Please consider a different route for a four lane highway expansion of Highway 50.

| NAME         | ADDRESS             | DATE   |            |
|--------------|---------------------|--|------------|
| Valerie Row  | land 2579 Hwy       | SO E. Delavar WI   | 4-6-10     |
| GLENN R.     | HULTS N3288 JU      | INIPERRO. LAKE GENE  | VA 456-10  |
| michael w    | Reese 703 pan       | MIPERRO. LAKEGENE<br>RAVE, DELGUAR<br>WANDE DELGUAR<br>LVC. DOLWAY 53115 | 2153115    |
| Haren L      | irth 466 Dela       | want Delava  | w53115     |
|              |                     |  |            |
| Lloyd Honnin | 5-614 ST R          | 011 Elkhorn Mu,  | 253121     |
| Unid Deda O  |                     | WH GEN 53147   |            |
| my yan       | West PHILO          | L RIDGE ELKHORN  | _ 4/6/10   |
| John Ad      | restly 120 DEVENI   | Hozal Ridge E/KA<br>POFF ELKHOFN   | 2000 46/10 |
| Last Acobson | N7497 CONNTR        | Y CLUB DR. ELKHOR 4  | 1-6-10     |
| Xary J. H.   | anna 527 DELAVA     | WDR. DELAVAY   | 4-6-16     |
| Royald A Su  | mare 1620 WOODLAW ? | DELAVAU WI 4-6-10  | 2          |
| Some Garka   | mi 8/3 SHADY AVE    | DELAYAN Wi 4-6-10  |            |
| I most       | 2345. TERE          | ACE DELAVANU,"   | 1-6-10     |
| M. Ky 63     | N. 3270 Navcisso    | 15 Rd. Lake Geneva   | 4-6-10     |
|              |                     | tavan(VI 4/6/10  |            |
| Kind Kho     | all DX 1 Breezy S   | + Delaverpoi 4/6/10  |            |

#### HIGHWAY 50 EXPANSION PETITION

The undersigned object to the present proposal in the Walworth County Highway System 2035 proposed plan. The lack of available land will require disruption to businesses and residential units. Recent studies have raised concerns about the affect of salt/chloride on lakes, streams and rivers. Taxpayers have spent a considerable amount of money to maintain Delavan Lake and we must protect the lake. Please consider a different route for a four lane highway expansion of Highway 50.

| NAME        | ADDRESS             | DATE                      |   |
|-------------|---------------------|---------------------------|---|
| Henry Pate  | 141-5.7ths          | str, Delluvan 7/17/10     |   |
| Bathy Rues  |                     | Dr. Delavan 4-7-10        |   |
| lodo sona   |                     | Dr. Delavan 47-10         |   |
| Charles Br  |                     | LOTHI LAKE GENEVA 4/7/16. | / |
| Saralle     |                     | St. Detwan 4/7/10         |   |
|             |                     | d pr Beloit 4/7/10        |   |
|             |                     | 7 D. Jan NI 4/7/10        |   |
| Holand Luc  | when 509 Briens     | of At Delgran 21 4/1/10   |   |
| U An        | - N5423 Bend \$     | J. Elhen 4/7/10           |   |
| Jeff Zwelel | 5614 STATE AD 11 EL | KHORY 4-7-10              |   |
|             |                     | Elavan wi 4.710           |   |
| MIKE McCael | my 315 BELEZY E     | DETAUM, W1 4-7-10         |   |
|             | d 312 First St      |                           |   |
| Josh Parts  | 4855454 CKSV        | willians say W 4/7/10     |   |
|             | Les 147 N wahorths  |                           |   |
|             |                     | EIXHANUI 4-7-10           |   |
| Scott Rot   | eds 313 schroeder   | - Ave Delcovan 4710       |   |
| Payette J   | ausen 2707 Camer    | on St Delaven 4-7-1       | 0 |

#### HIGHWAY 50 EXPANSION PETITION

The undersigned object to the present proposal in the Walworth County Highway System 2035 proposed plan. The lack of available land will require disruption to businesses and residential units. Recent studies have raised concerns about the affect of salt/chloride on lakes, streams and rivers. Taxpayers have spent a considerable amount of money to maintain Delavan Lake and we must protect the lake. Please consider a different route for a four lane highway expansion of Highway 50.

| NAME           | ADDRESS                            |                 | DATE          |
|----------------|------------------------------------|-----------------|---------------|
| Trevor Kula    |                                    |                 | 4-7-10        |
| Audres         |                                    |                 |               |
| the of hary    | 322 First st.                      | Alavan          | 4-7-10        |
| de Sa          | Sho WHENCH                         | + Dr. Del       | 4-4~ U-7-10   |
| 100            | 1712 SSHON                         | .000.00 DOC 350 |               |
| Manfrell       | W4335 Laurel                       |                 |               |
| 0              | 413 S. WISCORM ST.                 |                 |               |
|                | N4619 CountyP                      |                 |               |
| Anthony Herrer | NIIIO WISCONSING                   | bear City       | WI 4/8/10     |
| MattSmith      | 708 Willis Ave                     | Delorm          | WI 4/8/10     |
| JAMES KEith    | ty W5938 BiBBling                  | sinks Elks      | HON WI 4/8/10 |
| antonio m Ke   | llan creaty \$217                  | wet She         | me hor        |
| Elea to        | Wike 913-8057                      | ow may          | Eller 4/810   |
| Session Ro     | UP 526 BYREZ                       | 487             | 4-8-10        |
| Joil O'Co      | Ill 1213 N.G                       | 14ZE BO. 1      | DP - 4-9-10.  |
| XX             | Syo Fauthort                       | W               | 4.8.10        |
| Observe Kh     | anjuan Glenda                      | Je H I          | 1. 4-8-10     |
| Judy Max       | anjuar Glenda<br>Sel 417 first st. | - DeAve         | m 4-8-10      |
| 1 0 110        | 0                                  |                 |               |

#### HIGHWAY 50 EXPANSION PETITION

The undersigned object to the present proposal in the Walworth County Highway System 2035 proposed plan. The lack of available land will require disruption to businesses and residential units. Recent studies have raised concerns about the affect of salt/chloride on lakes, streams and rivers. Taxpayers have spent a considerable amount of money to maintain Delavan Lake and we must protect the lake. Please consider a different route for a four lane highway expansion of Highway 50.

| NAME            | ADDRESS            | DATE                |
|-----------------|--------------------|---------------------|
|                 | 6529 Stake Rs 1    |                     |
| Larry Mels      |                    | Del Aven 48-10      |
| Steve Peters    |                    | h Shere Dr. 48-10   |
|                 | 2 4972 Yar         | - Nell Rd 4/8/10    |
| Todd Emerson    | 515 Herman         | St 4/9/10           |
|                 | 236 Schrorder      |                     |
|                 | DT WALMORTH,       |                     |
| Sun Carello     | Delover            | 4-8-10              |
| Retugio 46      | Deloven            | 4-8-10              |
| Madehie Linkel. | 3409 328 au Bur    | light 4.8.10.       |
| Johnst          | 474 N. Wund 8      | Delavem 4-8-10      |
| Jany Doslore    | 2817 MABIE 57      | Delavery 4-8-10     |
| TorWillia       | P.O.Box 191 Delang | NWW. 4-3.16         |
| Rachel Lan      | 918 Edward St      | Delavan 4-8-10      |
| Juli July       | 5575 Edgewater     | C+ Delavan 9.8-10   |
| Clu Kaly        | 157 Mile Renter    | e as 45-10          |
| 1500            | 1502 Conant S      | t. Lateberer 4-8-10 |
| John & Calle    | N2478 DERIS ST     | DELADAN, VI 18-2019 |

#### HIGHWAY 50 EXPANSION PETITION

The undersigned object to the present proposal in the Walworth County Highway System 2035 proposed plan. The lack of available land will require disruption to businesses and residential units. Recent studies have raised concerns about the affect of salt/chloride on lakes, streams and rivers. Taxpayers have spent a considerable amount of money to maintain Delavan Lake and we must protect the lake. Please consider a different route for a four lane highway expansion of Highway 50.

| NAME                | ADDRESS                  | DATE          |
|---------------------|--------------------------|---------------|
| Robort Miller       | ADDRESS<br>501 Breezy 5t | 4-8-10        |
| BOB POREAN          | 819 SENSUA M             | 4/8/12        |
| Blanca Nieto        | 2310 Prairie View Dr.    |               |
| RAMIRO DEAND        | e 2400 Ebeneva STU       | Xxxvan-4-8-10 |
| Im Kines .          | Boll Negley Ave. Delaver | 4/8/10        |
| Nort Well           | 323 schweder ave         |               |
| JASON SHALLCROSS    | NJ365 BRUAD ST DELAVAN   |               |
| Bucky Conduct       | N2991 Elm hidge hol      |               |
| Brian Shackett      | 1918N, Shore Drive Pelo  | wery 4-8-10   |
| Pierre Turpel       | 222 Boldwin              | 4/-8/10       |
| D Sowell            | 447 Smythe William by    | 4/8/10        |
| Michael Suped       | 407 Fisle                | 4/8/10        |
| Shannon Wota        | 401 Negley               | 4/8/10        |
|                     | le 522 DelAVANDR.        | 4/8/10        |
| George me Capristii | 306 Breezy ST            | 64/08/10      |
| Nicole Stebnitz     | 826 Shady Ave            | 4/8/10        |
| Tem bry             | W5834 Hozel Ridge RD     | 4/8-10        |
| Jan Winder          | 217 Williams SY.         | 4/8-10        |
| //                  |                          |               |

#### HIGHWAY 50 EXPANSION PETITION

The undersigned object to the present proposal in the Walworth County Highway System 2035 proposed plan. The lack of available land will require disruption to businesses and residential units. Recent studies have raised concerns about the affect of salt/chloride on lakes, streams and rivers. Taxpayers have spent a considerable amount of money to maintain Delavan Lake and we must protect the lake. Please consider a different route for a four lane highway expansion of Highway 50.

| NAME       | ADDRESS                  | DATE             |
|------------|--------------------------|------------------|
| Tinakruger | 536 Autum Dr.            | Walworth U-16-10 |
|            |                          |                  |
|            | 110 - 27, 2 - 2 - 2 - 10 |                  |
|            |                          |                  |
|            |                          |                  |
|            |                          |                  |
|            |                          |                  |
|            |                          |                  |
|            |                          |                  |
|            |                          |                  |
|            |                          |                  |

#### HIGHWAY 50 EXPANSION PETITION

The undersigned object to the present proposal in the Walworth County Highway System 2035 proposed plan. The lack of available land will require disruption to businesses and residential units. Recent studies have raised concerns about the affect of salt/chloride on lakes, streams and rivers. Taxpayers have spent a considerable amount of money to maintain Delavan Lake and we must protect the lake. Please consider a different route for a four lane highway expansion of Highway 50.

| NAME            | ADDRESS                   | DATE          |
|-----------------|---------------------------|---------------|
| JOHN MYRDACZ    | 3532 HWY SO DECAUSE       | 4-3-10        |
|                 | 1500 Honroe Delavan       | 4-3-10        |
| DMitchell       | 604/nletshore Dela        | van4.3.10_    |
| Nikita 1108     | 5 Grants+ Spen            | serwI 7-1-10  |
| 0 60            | IL 313 N. Wright ST. De   |               |
| Tom Wilson      | 72 Pupinw, uEIE           |               |
| Ramy Moody      | MVN39 C SCC 208 P. DEUNIN | J. WI. 4-9-10 |
| Rich Spring 3   | 3045E Genera ElKhoriz a   | 11 4-9-10     |
| To aina Heleson | 1338. Genera St Del       | gien 4.10.10  |
|                 |                           |               |
|                 |                           |               |
|                 |                           |               |
|                 |                           |               |
|                 |                           |               |
|                 |                           |               |
|                 |                           |               |
|                 |                           |               |
|                 |                           | -             |

#### HIGHWAY 50 EXPANSION PETITION

The undersigned object to the present proposal in the Walworth County Highway System 2035 proposed plan. The lack of available land will require disruption to businesses and residential units. Recent studies have raised concerns about the affect of salt/bloride on lakes, streams and rivers. Taxpayers have spent a considerable amount of money to maintain Delavan Lake and we must protect the lake. Please consider a different route for a four lane highway expansion of Highway 50.

| NAME          | ADDRESS  | DATE                  |         |
|---------------|--|-----------------------|---------|
| Son Wekent    | 2721 S. Shows De. Dolar  | 10/10/10              |         |
| dester flower | O 537 VALONCIA DA. DE  | knay WT 4/10/10.      |         |
| Starding      | 508 Tom O'Shawter Dr.  | Fontana W/ 4-12-10    |         |
|               | aBoxten By LX  |                       | 4-13-10 |
| Mark West     | 427 S.5th Ave Walworth   | , WI 53184 4/13/10    |         |
| han Peget     | 427 S.5th Ave Waluorth   | Deliver W/ 53/15      | 41210   |
|               | 3566 West Shire C  |                       |         |
|               | and 5630 kelament In   |                       |         |
| Man Arn Molle | 1 - buildyon 395 alk   | wood lane Lake Geneva | W       |
| Sandy Whelen  | N3982 County C Dar   | ien, W/ 53/14 4/13/10 | 5314/   |
| Stephane S    | John 2812 King St. Dela  | wan, WI 53/15 4/13/10 |         |
|               | is 330 Oak Ridge Cit.  |                       |         |
|               | NTITA Countryside L  |                       |         |
| Cynthia Eldr  | idge 5406 Maple Rd.  | East livy, WI 4/13/   | 10      |
| Andy CWhi.    | they 124 marine  | Ave Delavon 4/1,4/    | 10      |
| JIM FORD      | 230 N Fourth, D  | elavan 4/14/10        |         |
| Law ligarell  | T 674 Paul Rue   | Allaeu 5315 4/14/10   | 7       |
| Came O'Ven    | 2129 Lina 12.5   | Dalane ( 3 53/15      | 4/14/0  |
| Debont-Will   | - 129 Lin 125<br>- 106 Below St<br>and N3342 Que Rd L<br>mola 526 Schroden | DARIEN WI 53114 4     | 1/15/10 |
| Jean Dets     | and N3342 aluce Ka L   | 000 Delace - 121      | 1/15/10 |
| Judy ara      | nda 524 serrader   | 1 N. P. 11 4).        | 53115   |
| 1 Jelea H     | AUL JS THATA   | Withen By W: 53191    |         |

#### HIGHWAY 50 EXPANSION PETITION

The undersigned object to the present proposal in the Walworth County Highway System 2035 proposed plan. The lack of available land will require disruption to businesses and residential units. Recent studies have raised concerns about the affect of salt/chloride on lakes, streams and rivers. Taxpayers have spent a considerable amount of money to maintain Delavan Lake and we must protect the lake. Please consider a different route for a four lane highway expansion of Highway 50.

ADDRESS

NAME

| LANG MALSCH       | 417 First St       | 4/13/10  |
|-------------------|--------------------|----------|
|                   | 4021 CANDINIA LAUK | 1/15/10  |
| Joyce Derchsel    | A "                | "        |
| GERRI GREEN       | 4218 ASH ST        | 4/13/10  |
| BARBARA SIELLIVAN | 2432 N. SHORE DR   | 4/13/10  |
| Yerbert m. Secrue | 2941 Sav Mondard   | 04/13/10 |
| Spullersteen      | 2613 Cameron St    | 4-16-10  |
|                   |                    |          |
|                   |                    |          |
|                   |                    |          |
|                   |                    |          |
|                   |                    |          |
|                   |                    |          |
|                   |                    |          |
|                   |                    |          |
|                   |                    |          |
|                   |                    |          |
|                   |                    |          |
|                   |                    |          |
|                   |                    |          |
|                   |                    |          |

### TOWN OF DELAVAN

Walworth County, Wisconsin 5621 Town Hall Road, Delavan, Wisconsin 53115 (262) 728-3471 FAX (262) 728-3473 Email clerk@townofdelavan.com Hours: M − F, 8:30 AM − 4:30 PM



DIXIE BERNSTEEN, Clerk LAURA DUCHEMIN, Treas JOHN OLSON, Administrato

April 16, 2010

DOROTHY BURWELL, Town Chair FRANK JONES, Supervisor BARB MILITELLO, Supervisor HERB SESSNER, Supervisor RYAN SIMONS, Supervisor

Mr. Kenneth R. Yunker NIT. KEIRICH K. TUMBE Executive Director Southeastern Wisconsin Regional Planning Commission P.O. Box 1607 Waukesha, WI 53187

Dear Mr. Yunker,

The purpose of this letter is to voice concern on behalf of the Town of Delavan Lake Committee in regards to the proposed expansion of Highway 50 through the Delavan Inlet area.

The main areas of concern are the effect of an increase in the salt usage an expanded roadway will require and the potential increase in water temperature that an expanded roadway will create.

Over the last 50 years, the chloride levels in Delavan Lake have been increasing. The chloride level has risen from 13 mg/L in 1960 to 59 mg/L in 2008 according to the United States Geological Service Water Science Center. Increasing the amount of pavement from a two lane bridge to a four lane bridge over the Delavan Inlet will most likely cause the chloride levels to increase further which will cause damage to the lake ecosystem.

Similarly, the increased amount of pavement on the bridge near the Delavan Inlet will cause an increase in water temperature which will also have a negative effect on the lake habitat.

We, the Lake Committee of the Town of Delavan, urge the Southeastern Wisconsin Regional Planning Commission to rethink the options for routing traffic around Delavan Lake so that we do not jeopardize Delavan Lake and its sensitive ecosystem.

Ryan Simons Chairman Town of Delavan Lake Committee







Public Works Departs

Sandy Kulik Business Office Manager Peggy Watson urchasing Manager

Southeastern Wisconsin Regional Planning Commission Attn: Ken Junker, Executive Director P O Box 1607 Waukesha, WI 53187-1607

Dear Mr. Junker:

After the March 25, 2010 public informational meeting we received several concerns regarding the lack of notice to both the public and various municipal officials; and the fact that the maps emphasized State Trunk Highway 12 improvements and State Highway 50 improvements were not being discussed.

Both Nancy Russell, County Board Chair and Dorothy Burwell, Chair for Town of Delavan, would like confirmation that public comments would be taken at the next scheduled Jurisdictional Highway Committee meeting. Concerns have been voiced regarding when the next Jurisdictional Highway Committee is scheduled to ensure that members of the committee will have suitable notice.

If you have any questions, please feel free to contact me at 262-741-

Sincerely,

Shane B. Crawford, Deputy County Administrator Walworth County Public Works Department

SBC:vlp

WRITTEN COMMENTS RECEIVED FROM PRIVATE CITIZENS AND ORGANIZATIONS DURING THE PRELIMINARY RECOMMENDED YEAR 2035 JURISDICTIONAL HIGHWAY SYSTEM PLAN FORMAL COMMENT PERIOD: MARCH 18, 2010, THROUGH APRIL 17, 2010

### Appendix B-2A

## WRITTEN COMMENTS RECEIVED VIA LETTER AND FORM DISTRIBUTED AT PUBLIC INFORMATIONAL MEETING AND HEARING

| #150644 v1 - Walve Co JHSD Written Comment Form  | # 150644 v1 - Walw Co JHSP Written Comment Form  WRITTEN COMMENT   |
|--|--|
| WRITTEN COMMENT  | DUDY IC MEDITING ATTA DING   |
| PUBLIC MEETING/HEARING SEWRYC  THE PRELIMINARY RECOMMENDED YEAR 2035 WALWORTH COUNTY   | THE PRELIMINARY RECOMMENDED YEAR 2035 WALWORTH COUNTY  |
| JURISDICTIONAL HIGHWAY SYSTEM PLAN   | JURISDICTIONAL HIGHWAY SYSTEM PLAN   |
| Thursday, March 25, 2010<br>Auditorium   | Thursday, March 25, 2010<br>Auditorium<br>Elkhorn Area High School   |
| Elkhorn Area High School<br>Elkhorn, Wisconsin   | Elkhorn, Wisconsin   |
| Name: Catherine McQueen, Fritz Kreiss  | Name: Gordon + Alyce Smith   |
| Affiliation: Resident  | Affiliation: Resident on U.S. Hug 12 + 67,   |
| Mailing Address: 5072 Hwy  | Mailing Address: N79 22 U.S. Hwy 12  |
| Delavan, WI  | <u>[-1Khorn, Wt 33121</u>  |
| Share been in touch with  Bith Bloom of DoT and I undustand the decision as to what is going to heapen to om section a Huy So heeps getting allayed. I believe I am asking on belayed. I believe I am asking on belayed on receivers as well as outsiers to please let us know your decision as soon as you finally make it or that we can all make plans legarding one property yoline a one the decision on property yoline a one the decision who made, we can more along believe in limbs like this is unbearable. Please amail or call with any estimate & time before a decision Add sheets as needed and leave at the registration table or give to a SEWRPC stat member or send following the meeting to the Southeastern Wisconsin Regional Planning commission.  Add sheets as needed and leave at the registration table or give to a SEWRPC stat member or send following the meeting to the Southeastern Wisconsin Regional Planning commission  Waskels, Wisconsin Signonal Planning commi | Comment:  We do not feel that Table I Comparison of the U.S. I2 Alternatives Petween USH I2 and StW High way by P in this news letter is sacorrect New numbers, 1586 residentical units and 73 husiness on existing USIZ Would be impacted.  We want the red line on map I to be the voted plan. Extend Hwy1Z from 1967 plan.  Add sheets as needed and leave at the registration table or give to a SEWRPC staff member or send following the meeting to the Southeastern Wisconsin Regional Planning Commission.  Southeastern Wisconsin Regional Planning Commission W239 N1812 Rockwood Drive Phone: 26-244-721 Fas: 26-254-71103 E-mail: walvylssp@scerpc.org Website: www.sevrpc.org/walvylisp |
| ### ### ### ### #### #################   | ### S150644 v1 - Walw Co JHSP Written Comment Form  WRITTEN COMMENT  PUBLIC MEETING/HEARING  SEWRPC  THE PRELIMINARY RECOMMENDED YEAR 2035 WALWORTH COUNTY   |
| JURISDICTIONAL HIGHWAY SYSTEM PLAN   | JURISDICTIONAL HIGHWAY SYSTEM PLAN   |
| Thursday, March 25, 2010<br>Auditorium   | Thursday, March 25, 2010<br>Auditorium<br>Elkhorn Area High School   |
| Elkhorn Area High School<br>Elkhorn, Wisconsin   | Elkhorn, Wisconsin   |
| Name: Ktulbught-Andersa  | Name: GARY WELSH   |
| Affiliation: Ye Olde Manor House   | Affiliation:   |
| Mailing Address: W762205 Hm/2  | Mailing Address: W7232 COUNTY ROAD'A _ELKHORN, WI S3121  |
| - 31/c/18th, 101 331 21  |  |
| Comment:  Recommend that the extension plans remain as they are most the extension plans remain as they are most the extension.  Extension I) I have greating about the numbers presented in table as a laborate is sale to toke a court of business of human that horsely be affected if the route widered the extent through the several times more than visited adicated on Table I. Many Nearly 400 big thams have through that lead must use they I as egyesst in spress.   | SOMETHING NEEDS TO BE DONE IMMEDIATELY AT THE INTERSECTION OF COUNTY A AND VISITZ THIS IS QUITE POSSIBLY THE WORST INTERSECTION IN WALMORTH COUNTY!  |
| 2) There are numerous potratum, abeliane, 15 to the little that would need to be moved  3) The proximity to handle lake at the proximity to handle lake at the potration of the little that would be a surface of the later than 1 s. g. a.  | Add sheets as needed and leave at the registration table or give to a SEWRPC staff member or send following the meeting to the Southeastern Wisconsin Regional Planning Commission.  Southeastern Wisconsin Regional Planning Commission W239 N1812 Rockwood Drive P.O. Box 1607  Waukesha, Wisconsin 53187-1607  Phone: 262-547-6721 Fax: 262-547-103 E-mail: walwipispe@swype.org Websife: www.sewrpc.org/walwjhsp   |

B-6

#### KETTLE MORAINE LAND TRUST, Ltd.

Gerald T. Petersen, President N7622 Pleasant Point Circle Elkhorn, WI 53121 (262) 742-2367 FAX (262) 742-4235 E-MAIL jerry@kmlandtrust.org



March 26, 2010

Mr. Kenneth R. Yunker, Executive Director Southeastern Wisconsin Regional Planning Commission W239N1812 Rockwood Drive P.O. Box 1607 Waukesha, WI 53187-1607

Re: Highway 12 Upgrade Options

Dear Mr. Yunker:

I'm writing to express my disappointment in the failure of your team to accurately and completely report the facts around this issue. I also don't understand why the Southeastern Wisconsin Regional Planning Commission (SEWRPC) needs to start a new Walworth County transportation planning cycle after just finishing the 2035 Smart Growth Plan with a detailed Transportation Section. Why, after all that planning effort, can't we just run with it for a while? It's about time the State started acquiring right-of-way, not just requesting perpetual studies. The hearings last fall specifically focused on the content of the County's Smart Growth Plan Transportation Section, and were immediately followed by a vote by each our governmental units to firmly establish the County's wishes and plans.

I was the last oral commenter at the Elkhorn High School hearing you hosted last night. I was also at the hearings last fall at the County auditorium in Highway NN, and at the hearing held by the Walworth County Sherriff's department at their Safety Facility on Highway NN. In all of these hearings, several errors in the tabular comparison of the two Highway 12 options were cited. Perhaps the most flagrant is the claim that only 11 residential units are disrupted via the widening option compared to 40 if the "red line" route is followed. Mr. Callaway, one of our Supervisors in the Town of LaGrange, again pointed this (and several other errors in the SEWRPC Newsletter option comparison table) out last night. What I don't understand is how you can come back to our community six months later with a new "Newsletter" that hasn't corrected any of these errors!

I have been a fan of SEWRPC for decades. I encouraged our Town to use your team 20 years ago to help us build our first Long Range Plan. Jeff Thornton has been a wonderful partner in several environmental programs here in the County. Please don't allow your image to be badly tarnished by failing to accurately, and honestly, communicate with your constituents.

#150644 v1 - Walw Co JHSP Written Com



#### PUBLIC MEETING/HEARING

### THE PRELIMINARY RECOMMENDED YEAR 2035 WALWORTH COUNTY JURISDICTIONAL HIGHWAY SYSTEM PLAN

Thursday, March 25, 2010 Auditorium
Elkhorn Area High School
Elkhorn, Wisconsin

James - Eileen Dempsey Form-land owner Affiliation: Mailing Address: W5705 dy Rd. A ElKhorn Wi 53121

Red line 2035 put in year Red live put-on-map land held 72 Horstoge (Not Fair

mys --- If or when the red line 20 stros 11: W strong startes beautifres 21 51 IT Take ? or will the changes over the last 40 years revoits. The Huy a little one or The other? We need to know if we sell we must dischase This Toute any buyer "yet we were Never given The Toute when we purchased our land in 1965. who would want to pay top dollar for good form land that might have they is chap-it-up. is a good chance we will have To Sall before 2035.

Add sheets as needed and leave at the registration table or give to a SEWRPC staff member or send following the meeting to the Southeastern Wisconsin Regional Planning Commission.

Southeastern Wisconsin Regional Planning Commission W239 N1812 Rockwood Drive P.O. Box 1607
Waukesha, Wisconsin 53187-1607
Phone: 262-547-6721 Fax: 262-547-1103
E-mail: walwijsps@sewpec.org
Website: www.sewrpc.org/walwijhsp



March 26, 2010

Comments to the 2035 Walworth County Jurisdictional Highway System Plan 4 V [ (I attended the March 25 meeting in Elkhorn)

Southeastern Wisconsin Regional Planning Commission W239 N182 Rockwood Drive P.O. Box 1607 Waukesha, WI 53187-1607



#### I am not in favor of widening the present US Highway 12 between Elkhorn and Whitewater, WI. I recommend the Red Line Extension of the freeway 12.

Paul Baker N7850 US Hwy 12 Elkhorn, WI 53121

I have lived on US Hwy 12 for the past 54 years and have also worked for the Walworth County Highway Department as a patrolman for over 28 years. I have seen much growth in the volume of traffic on this highway as well as a big increase in the number of people who live in this area. There are over 1500 families living in homes that must use Hwy 12 for their daily activities in the Hwy 12 area from Elkhorn to Whitewater as well as over 70 businesses and all the traffic that is involved. This is a

Whitewater as well as over 70 businesses and all the traffic that is involved. This is a VERY busy highway. I can't imagine people getting on and off this road safely with 4 lanes of traffic traveling 55 miles per hour.

Our farm has been actively farmed since the 1860's and is located on this highway. We farm land across the road and try to plan slower traffic times to take farm machinery out on the road. I can't imagine what it would be like if it were 4 lanes with the additional traffic. We are located in an agricultural area and there are a large number of farmers moving machinery along this road. There is also heavy truck traffic over this

School bus traffic is a big concern. Many times there are over 20 vehicles backed up behind the bus as it must stop so frequently. The children can not walk along the road to a central area because of safety. Some of these roads have over 100 homes with cars coming out to the highway. It would be a scary situation to have 4 lanes of traffic going 55 miles an hour as the buses stop.

Another very costly concern is moving the many utilites that are needed to service

this neighborhood. This part of Highway 12 has buried fiber optic lines, high pressure gas lines, telelphone, cable and electricity that would have to be moved.

In August of 2009, the Walworth County Jurisdictional Highway Committee

voted in favor (14-5) to extend the freeway (The Red Line) from Elkhorn to Whitewater...

Money could be so much better spent on extending the freeway on vacant land
where there would be very limited access. It would be so much safer for all.

N7850 US Hwy 12 Elkhorn, WI 53121

MAR 3 1 2010

#150644 v1 - Walw Co JHSP Written Comment Form

#### WRITTEN COMMENT

### PUBLIC MEETING/HEARING

THE PRELIMINARY RECOMMENDED YEAR 2035 WALWORT H COUNTY OF THE PRELIMINARY SYSTEM PLAN

Thursday, March 25, 2010 Auditorium Elkhorn Area High School Elkhorn, Wisconsin

| Name:            | Nonay Russell                             |
|------------------|---|
| Affiliation:     | Citizen Loke Genera                       |
| Mailing Address: | 1720 Fairview BR<br>Lake Genera, WI 53147 |
|                  |   |

| ,                      |  |
|------------------------|--|
| Comment:<br>Sec attack |  |
|                        |  |
|                        |  |
|                        |  |
|                        |  |
|                        |  |
|                        |  |
|                        |  |
|                        |  |
|                        |  |
|                        |  |
|                        |  |
|                        |  |

Add sheets as needed and leave at the registration table or give to a SEWRPC staff member or send following the meeting to the Southeastern Wisconsin Regional Planning Commission

Southeastern Wisconsin Regional Planning Commission
W239 N1812 Rockwood Drive
P.O. Box 1607
Waukesha, Wisconsin 53187-1607
Phone: 262-547-6721 Fax: 262-547-1103
E-mail: wadwihga@swyrp.org
Website: www.sewrpc.org/walwjhsp

Written Comment, Public Meeting/Hearing The preliminary Recommended year 2035 Walworth County Jurisdictional Highway System Plan

Date: March 30, 2010

Name:

Nancy Russell

Address:

1720 Fairview Dr.

Lake Geneva, WI 53147

#### Comment:

In reviewing the March, 2010 Southeastern Wisconsin Regional Planning Committee Newsletter on the subject, which I assume is official, I noted that with regard to State Highway 50 in Lake Geneva, Page 2 accurately states 1 shows the recommended functional improvements under the year 2035 Walworth County jurisdictional highway system plan, as approved by the Walworth County Jurisdictional Highway Planning Committee, and includes changes discussed and agreed upon by the Committee ......." Map 1 shows State Highway 50 in Lake Geneva as a 2 Lane. However, on page 6, under Preliminary Recommended Year 2035 Walworth County Jurisdictional Highway System Plan, it states "The preliminary recommended year 2035 Walworth County jurisdictional highway system plan, AS APPROVED BY THE WALWORTH COUNTY JURISDICTIONAL HIGHWAY PLANNING COMMITTEE, is shown or Map 3". Map 3, which is titled Preliminary Year 2035 Walworth County Jurisdictional Highway System Plan, shows State Highway 50 in Lake Geneva as a 4 lane highway. I believe this to be incorrect. There are many references in the minutes of the meetings indicating that the City of Lake Geneva is in opposition (and voted so) to Highway 50 being expanded to 4 lanes and that the Walworth County Jurisdictional Highway Committee voted unanimously that it remain a two traffic lane facility through the City of Lake Geneva (See page 8, item 2. of the July 16, 2009 Second Meeting, Minutes).

For reference and this official record, I have included my testimony which was submitted in writing at the July 16, 2009 meeting.

Masex Kussell Nancy Russell

July 16, 2009

Testimony by Nancy Russell, 1720 Fairview Dr., Lake Geneva, WI 53147 at Walworth County Jurisdictional Highway Planning Committee, concerning:

"Consider Alternatives to Providing Four Traffic Lanes on STH 50 through the City of Lake Geneva to Address Existing and Future Congestion"

My understanding is that this Advisory Committee will discuss and make recommendations which will be documented. First, I'd like to remind the Committee that, as a result of Smart Growth Comprehensive Planning, it was brought to the attention of the City Council and Mayor of Lake Geneva that the 
"Jurisdictional Highway System Plan for Walworth County" documented a four 
lane STH 50 through the city of Lake Geneva. The City Council voted to request removal of same and the Mayor forwarded a letter to that effect to the Walworth County Smart Growth Advisory Committee.

Changes that have or will impact traffic positively on STH 50 in Lake Geneva

STH 120 bypass, especially effecting a reduction in semi-truck traffic

The reconfigured Mill Street intersection with STH 50, along with the large, planned surface parking lot off Sage Street at Eastview School/ Dunn Field (Dodge Street)

The planned Edwards Blyd, north connection with Sheridan Springs Road

Reasons why widening STH 50 any further will result in a worse situation:

Widening 50 will make left turns off Havenwood Drive, Country Club Drive and Lakeview Drive nearly impossible in traffic, and there is no other alternative; there is only one way in and out of these densely populated residential areas. Additionally, Curtis Street, East Street, West Street, Elmwood Avenue and Sky Lane would be impacted severely because, while there are alternative exits, they are extremely inconvenient and would put more traffic in residential areas. To add more stop signs or traffic lights on 50 would make traffic flow worse.

A great many people cross STH 50 to Library Park at marked crosswalks between Cook Street and Elmwood Avenue, where there are currently no stop signs or traffic signals. Crossing four traffic lanes would be a serious safety issue. Pedestrians cross because they park vehicles in residential areas where they don't have to be concerned about parking meters.

Lake Geneva has coped with traffic congestion on summer weekends for at least 30 years, to my knowledge. I don't believe it has gotten any worse, primarily because of actions already taken.

Informational signage on STH-12, along with the Northern Bypass, which I suggest-changing to go south on STH 67 off Palmer Road to intersect with Removed opinion. This alternative would likely be used by those whose destination is Williams Bay, Fontana or Geneva-National which would remove a great deal of flow-through traffic from Lake Geneva. I believe this alternative, along with more informational guide signs on appropriate state highways would be received today (vs. 1991).

The "potential traffic engineering improvements" shown on Map 12a are the worse solution of all and universally disliked by the elected officials and residents of Lake Geneva, particularly the "extension of Geneva Street" which would entail taking down the historic railroad bridge, building a new bridge and losing most of the city hall parking lot. Additionally, converting Sage Street to southbound one-way and removing access to Mill Street from STH 50 is now even more unlikely because Lake Geneva is presently taking soil borings for a surface parking lot off Sage Street with westbound traffic access off STH 50 via Mill Street. Closure of Linda Lane would divert more traffic onto the Sky Lane entrance/exit onto STH 50. Sky Lane is a two lane, curvy road and is located very close to the Lakeview Drive entrance to STH 50 coming from the opposite direction. In my opinion, closing Linda Lane would cause more of a traffic safety issue than it would solve.

Thank you for your consideration, Kussell Nancy Russell

3-30-10 I am against widening US Hwy 12 between Elkhom & whitewater

#### WRITTEN COMMENT PUBLIC MEETING/HEARING

### THE PRELIMINARY RECOMMENDED YEAR 2035 WALWORTH COUNTY JURISDICTIONAL HIGHWAY SYSTEM PLAN

Thursday, March 25, 2010

Elkhorn Area High School Elkhorn, Wisconsin

Michael Baker

ECEIVE MAR 3 1 2010 SEWRPC

Mailing Address: W5015 Robinson Drive Elkhon WI 53121

Affiliation:

Thank lived near US Huy 12 for over 50 years It has become a very lusy highway with a lat of truck traffic. There have been many puple more to this crea. It is not a good day to the idea of 2035 & I would imagine the traffic for up to the year of 2035 & I would imagine the traffic will continue to increase in the area. There are many businesses along the present highway that would have to be disrupted if the road were to be widered. There are utilities, filer aptui, pressurized gas lines, telephone cable & electricity that would have to be moved where this would not be necessary on recent land. as I look at the maps in this study, it appears that a major highway here across the county in bath may, all of the other major highways to f Hely 4344 4444 Add sheets as needed and leave at the registration table or give to a SEWRPC staff member or send following the meeting to the Southeastern Wisconsin Regional Planning Commission. (over)

Southeastern Wisconsin Regional Planning Commission W239 N1812 Rockwood Drive P.O. Box 1607 Waukesha, Wisconsin 53187-1607 Phone: 262-547-6721 Fax: 262-547-1103 E-mail: walwijhs@ewrpc.org Website: www.sewrpc.org/walwijhsp

are freewarp of divided highway with very limited access except for their 20 mile stretch from Elkhorn to Whitewater, There is a plan called the REO LINE that would go through vacant land instead of their hearing populated area where there would have to be many driveways outo their global highway. The RED LINE on the west side of Kandudale Laker could be built as I lener with limited arress and as traffic is heavier, the other I lance could be added. This would provide a highway that is the same as Huy 432 the rea of Aug 12, The present highway Loved remain State Hey 67 & then State Hay 20.

#150644 v1 - Walw Co JHSP Written Comment Form

#### WRITTEN COMMENT

#### PUBLIC MEETING/HEARING

THE PRELIMINARY RECOMMENDED YEAR 2035 WALWORTH COUNTY V E JURISDICTIONAL HIGHWAY SYSTEM PLAN D Thursday, March 25, 2010 APR - 1 2010 Auditorium
Elkhorn Area High School
Elkhorn, Wisconsin SEWRPC

GERALD PELISHEK Name:

PELISHEK CONTRACTIÑO, INC. PRES DARIEN BUSINESS PARKS, DEVELOPER É OWNER.

Mailing Address: P.O. Box 368 DARIEN, WISC, 53114

Comme Jollowing letter dated Mar 30, 2010 is a direct response to the subject hearing above. It should be added to my virted test imony at The remaining material is older but related correspondence or information that has direct Relationship and info of value to examiner and planners.

Add sheets as needed and leave at the registration table or give to a SEWRPC staff member or send following the meeting to the Southeastern Wisconsin Regional Planning Commission.

isconsin Regional Planning Commission Southeastern W W239 N1812 Rockwood Drive P.O. Box 1607 P.O. Box 1607 Waukesha, Wisconsin 53187-1607 Phone: 262-547-6721 Fax: 262-547-1103 E-mail: walwjhsp@sewrpc.org Website: www.sewrpc.org/walwjhsp

March 30, 2010

This packet of  $\pm 3$  pages of material is to be additional to the verbal testimony I gave at the Public Meeting / Hearing March 25, 2010, held at Elkhorn area High School, auditorium, Elkhorn, Wisconsin.

Much of this material is a re - hash of old events. I have made hand written updated commentary in red ink and dated same 3-25-2010 as would be appropriate for the subject

I do not have information on current traffic studies on Walworth County roads and highways. However, as a civil engineer, contractor and developer performing work for the Wisconsin D.O.T. and many others in Southern Wisconsin and Walworth County in particular – following are observations and conclusions of my 50 + years of experience

As a general statement I am of the opinion that Highway 12 may be over emphasized in its rating as a problem Highway with comparison to other Highways. Color coding of the maps displayed at the hearing could be improved and be more revealing by using different colors or methods to differentiate freeways, Interstates, 4 lane, 2 lane, County roads, state roads, etc. and their respective traffic loads. Experienced truckers and travelers and I are agreed that Highway 12 from Genoa City to Elkhorn has equal or less traffic than highway 14 has from the Illinois state line to its connection with I 43 North

The suggestion of improving Highway 89 that was made in 1960 (see letter) for the closing of Foundry Road (Walworth County Highway 15) planning has had continuous and valid support in one way or another since that time, I.E. extending Highway 89 from Whitewater to Sharon Wisconsin. Highway 67 could be improved from the Sharon area to Highway 14. Therefore, the planned bypass of Walworth Village could be eliminated as well as the roundabouts in Darien and Walworth Villages. Most improvements would be in rural areas; therefore a far lesser expense than thru congested areas such as is present north of Elkhorn. Truckers and long range travelers go out of their way to find routes that avoid congestion which in this case would likely lessen the congestion North of Elkhorn on Highway 12. There is a problem on 12 immediately North of Elkhorn to be sure with traffic congestion but beyond Highway 20 to Whitewater the traffic on 12 is substantially less. This scenario certainly does not justify an expensive relocated Highway 12 all the way to Whitewater from Elkhorn

The impression I have and that seemed to be verified by other speakers at the hearing is that Highway 12 has a local – "Lauderdale Lake" traffic problem that will not get cured by the suggested Highway 12 bypass.

It is quite likely that putting some emphasis on Highway 14, 67 and 89 would provide substantial traffic relief to Highway 12. After all, the final destination of "bypass" Highway 12 in Whitewater is only a very short distance from the Highway 89 junction

The simple logic is: Highway 14, 67 and 89 does need improvements – no matter what! A re-route of Highway 12 from Elkhorn to Whitewater not only would be very expensive, it very well may <u>not</u> solve the problems entirely of existing Highway 12 from Elkhorn to Highway 20. It would most likely convey basically, the traffic you see today from Highway 20 to Whitewater which is <u>substantially less</u> than 12 to the South of 20 to

Similar scenarios to this Walworth County traffic situation did take place in the Illinois areas North of Rockford and Chicago and I am aware that local state line engineering firms can provide good additional practical advice from their own experiences

Locally, the closing of Foundry Road, the long time lack of completion of SEWPC's Highway "C" recommendation, the closing of North Road all have been negatives for the well being of the Darien area. The temporary use of Foundry Road as a detour for local industries while Highway 14 and Madison Street recently were under construction proved to be very beneficial and saved tens of thousands of trucking travel miles for our

I would be pleased to share my additional constructive thoughts with anyone at anytime.

Doned Vilistito

The beginning of Huy "E" 3-25-2010

OFFICIAL RECORD VILLAGE BOARD PROCEEDINGS

Village of Darien

CALL TO ORDER: The Regular Meeting of the Planning Commission of the Village Board of Trustees was called to order at 7:30 p.m., Wednesday, May 14, 1980 in the Darien Village Hall.

ROLL CALL: Present: Chairman Harley R. Seuser (1).
Members Newell Huckaby, Donald Reher and Elvin Crispell (3).
Patrick Meehan and J. Roth of SEMPRC
Gerald Pelishek, Joyce Huckaby and Doris Gottschalk.
Absent: Member Michael Obershaw (1).

- PELISHEK PRELIMINARY PLAT: Patrick Meehan of Southeastern Wisconsin Regional Planning Commission presented his review of the preliminary plat of the proposed Pelishek Addition. The report recommended the rejection of the plat because of the direct access of some lots on Highway 14, the 100 foot diameter of the four cul-de-sacs, acute angles on some of the lots and no accommodation of the proposed extension of County Trunk C. Included in the report was two alternative plans for consideration. After a discussion on the report, Gerald Pelishek withdrew the plat and will resubmit at a later date after further investigation of the proposed CTH C. On a motion by Kenneth Danielson and second by Don Reher, the Commission unanimously approved the withdrawl.
- MASTER PLAN: Patrick Meehan suggested that the Commission review the land use in the northwest part of the village before they proceed with the Master Plan.

NEXT MEETING: The next meeting of the Planning Commission has been set at 7:30 p.m., Wednesday, June 11,1980.

There was no further business and the meeting was adjourned.

Submitted: Styride X Kachler Effriede K. Kachler Cherk-Treasurer

SOUTHEASTERN WISCONSIN REGIONAL PLANNING COMMISSION

916 N/1 EAST AVENUE . P.O. BOX 769 . WAUKESHA WISCONSIN 53187 . TELEPHONE (414) 547-6721

June 2, 1980

Mr. Gerald W. Pelishek Pelishek Contracting, Inc. P. O. Box 456 Darien, Wisconsin 53114

This is to acknowledge receipt of your letter of May 16, 1980, concerning the proposed alignment of an extension of CTH C in Walworth County in the Northeast one-quarter of Section 28, Township 2 North, Range 15 East, Village of Darien. The subject alignment would traverse lands within the preliminary plat of the Pelishek Addition Subdivision in the Village of Darien. You ask that we provide copies of the Commission staff recommendations for the alignment of this county trunk highway extention to Messrs. Harvey Shebesta, District Director, Wisconsin Department of Transportation; Gerald Waelti, Walworth County Highway Commissioner; and Emmerick Wantschik, Walworth County Planner, so that all parties may be aware of the Commission staff recommendations in this regard.

Pursuant to your request, we are by copy of this letter forwarding to the individuals noted above a copy of a Commission staff memorandum on this matter provided to the Village of Darien Plan Commission and dated May 14, 1950. It should noted that alternative platting arrangements advanced in this memorandum represent only two of many possible alternatives. Even these alternatives are not yet fully satisfactory with respect to the control of access along the proposed county trunk highway. It is possible that a design which better meets both your objectives and the public interest involved could be developed.

The Commission staff would be pleased to work with you, the Village officials, and the other parties involved in seeking a successful resolution of this matter.

Discourant is informative difficult.

Discourant is informative difficult.

Authority with planning sincerely, discourant with a families sincerely, discourant with a families to the families of the successful resolution resolution of the successful resolution resolution resolution resolu

3-25-2010 Called Michan Julyi

Member of the Lakeside Group

**VANDEWALLE & ASSOCIATES** 

Planning Design & Development Consultants

July worked for Handwoll

Joy worked for Handwoll

Just 100 Just 100 Junia,

Just 100 Just 100 Junia,

Just 100 Just 100

April 22, 1999

Mr. Gerry Pelishek Pelishek's Jewelers 250 Allen Clinton, WI 53525

Dear Gerry:

Joy just gave me the enclosed transportation plan map from the Comprehensive Plan for Darien. I was aware that the Village and County are planning on having CTH C relocated to intersect with Highway 14 approximately where Lisa's drive is. However, I was not aware that the Village is planning on extending that road as a Village street bisecting your property on the east side of Highway 14. This, obviously, impacts the one large user concept and marketing that you are proceeding with on this property,

It appears that dialogue between you and the Village needs to commence so that proper development is achieved to both your and the Village's common goals.

If you have any questions, please do not hesitate to call.

Sincerely,

VANDEWALLE & ASSOCIATES

Susan Hook Susan Hoeft

Joy Stieglitz Connie, Village Clerk

611 North Broadway Milwaukee, Wisconsin 53202 Phone: 414 421-2001

April 3,2006

Mr. Kenneth R. Yunker P.E. Mr. Gary Korb Regional Planning
S.E. Wisconsin Regional Planning Commission P.O. Box 1607 Waukesha, WI. 53187-1607 Fax 262-547-1103

Gentlemen;

On 3-23-06, an annual informal informational event was held at "Danes" in the Village of Darien, Wisconsin. The audience of local business people was informed of the various aspects of the upcoming Darien Highway 14 major drainage project scheduled for 2007 construction.

Of concern to the audience was the disruption of normal traffic during construction and the accumulated thousands of expensive extra miles(perhaps unnecessary) that would be imposed on local businesses during the construction.

A general consensus of opinion among those attending was that if the project could be performed in  $\underline{two}$  stages – the potential traffic concerns would be minimal.

In order to accomplish this however, coordination between the governmental entities involved needs to be achieved, namely the village and township of Darien, Walworth County, The Wisconsin D.O.T. and SEWRPC.

County Highway "C" in Sharon and Darien Townships has been an aggravating issue for at least 25 years. Long range planning to connect northern and southern segments of Hwy "C" thru the gap in the Village of Darien has existed all this time.

As a local developer, it has been a costly and confusing issue. During the 1980's our planned subdivision was rejected – because we had not made any consideration for Hwy "C"! (We had not been informed.) Later, I was compelled to grant a 100 ft. wide road corridor (now Badger Parkway) instead of a conventional 66 foot wide roadway and with extra heavy base thickness because of planned future highway "C". Then that route was changed and entirely new routes were advised – which is cause for more confusion and

That is where we stand today – no solution or action for a way too long standing problem and the possibility of more unnecessary costs and inconvenience to the public.

Altently - the D.O.T.

Droject worked out very 3-25-2010

communications detween

the D.O.T. ankowing upput.

The facts are - if the highway "C" connection is accomplished in a <u>timely</u> manner, our local industries and populace need not be burdened with the expense of thousands of unnecessary travel miles transporting local products because of a <u>single</u> stage highway construction project. That is cause alone for urgency, to say nothing of the long range conveniences to the general public. "C" is an important transportation link to the Interstate highways. It can beneficially relieve over congestion of traffic at the highway 14 and X intersection in Darien. It will provide better access to hospitals and other public services. It would be a key factor for future development planning.

SEWRPC in their latest "Review and Updates of Regional Land Use and Transportation System Plans for the Southeast Wisconsin" newsletter # 4 of March 2006 continues to address the "C" situation.

Is it only a happy coincidence that SEWRPC had previously scheduled a public informational meeting and hearing for April 12,2006 at Elkhorn Gateway Tech College beginning at 4:30 P.M. The convenience of this hearing is an outstanding opportunity to address the highway "C" problem. The effectiveness of SEWRPC on this long standing issue can be brought forth.

Robert Wenzel, Darien Village President and Cecil Logterman, Darien Township Chairman were at "Danes". They are fully aware of the discussions that followed.

I ask that you review this situation. I would hope and request that you instigate and coordinate an effective effort to inform pertinent authoritative and public officials fully of the Highway "C" issues.

Time is of the essence – but there are many opportunities to take advantage of to accelerate this long standing problem into a reasonable cost saving clear solution.

Be assured of my cooperation in any reasonable way to assist

Cc Robert Wenzel, Darien Village Pres.
Cecil Logterman, Darien Town Chairman
Robert Carlson, Sharon Village Pres.
Edward VanderVeen, Sharon Town Chairman
Senator Neil Kedzie
Gary Sassman, W. I. D.O.T.
Richard Kuhnke Sr. Walworth Cty Board
Allen Morrison Walworth Cty Board
David Bretl Walworth Cty Administrator
Shane Crawford Walworth Cty Public Works

Truly Yours, Gerald Pelishek P.O. Box 368 Darien, WI. 53114 262-882-4554 fax 262-882-4367

April 2, 2007

S.E.W.R.P.C. 916 NO East Ave. PO Box 769 Waukesha, WI. 53187 I fet to bring thing again - its over 30 years old.

Subject: Darien WI. Walworth County "Bypass" informational meeting.

#### Gentlemen

The subject matter has been a continuous issue of concern since at least May 14, 1980, at which time a subdivision development plan in Darien was rejected because the routing of Highway C was not taken into consideration (minutes of 5/14/80 Darien meeting

enciosed)
There after, over a period of many years, some development did occur in Darien but was hindered by lack of positive planning and progress. "Badger Parkway", which was constructed in Darien, was ordered to be built at a higher more costly load bearing standard and beyond normal width to comply with SEWPC's recommendations for the "Highway C bypass". Additional Hwy "C" construction was not completed however—because of lack of coordination of other governmental entities. Namely Walsworth County, Darien Village and Darien Township.

During the 1960's when the planning was being performed for Wisconsin Highway 15 (now Interstate 43) and the termination of Foundry road as a north south local traffic corridor was being considered, the <u>Darien Town Chairman suggested that Highway 89 be</u> extended thru Darien and Southerly to Sharon, WI.

This request – never acted on, was again reviewed at a joint informational meeting held at the Darien Village Hall on March 16, 2007.

Attendees of the meeting were five officials of Sharon and Sharon Township, two officials of Darien Township, officials of Darien Village, one member of the Walworth County Highway Department, a member of the Walworth County Economic Development Alliance, two members of the Wisconsin D.O.T. Wisconsin Senator Neil Kedzie, Wisconsin Assemblyman Tom Lothian and myself.

A general discussion followed: Except for funding, there was no outstanding reason set forth that would be contrary to the concept of extending Highway 89 thru Darien to Sharon. The Rail crossing expense was noted.

Reasoning in favor of accelerating the construction of the Darrien bypass (Highway 89 or County Highway C) was the imminent construction of the states largest ethanol facility in Sharon and the already tremendous amount of truck traffic causing problems at the

3-25-2010

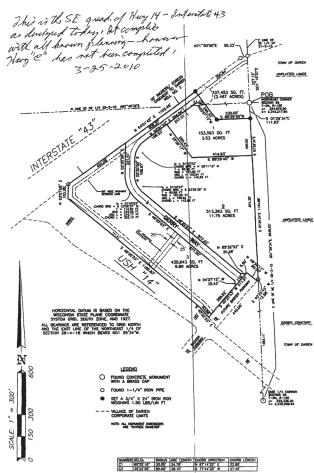
inefficient traffic intersection of Highway X and 14 in Darien. Maps #108 from SEWRPC's most recent publication entitled "Regional transportation System Plan for Southeastern Wisconsin 2035" was passed around for all to view. (Copy enclosed). SEWRPC, it was noted, has recommended this same solution for many prior years.

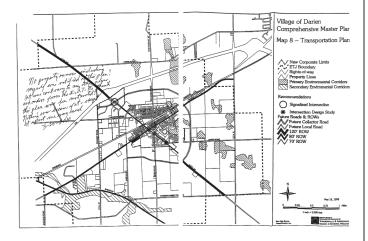
Attendees at the meeting were advised that any real solution begins with you at SEWRPC and opinions and comments should be forwarded to you to commence action. D.O.T. officials at the meeting indicated that an up to date special traffic study, for the problem Highway X and 14 intersection would commence soon.

Respectfully

Gerald Pelishek Darien,WI.

Cc Village of Darien Clerk
Township of Darien Clerk
Village of Sharon Clerk
Township of Sharon Clerk
Township of Sharon Clerk
Walworth County Economic Development Alliance
Walworth County Highway Department
Wisconsin D.O.T.
Senator Neil Kedzie
State Representative Thomas Lothian





### Company crosses the line

Illinois manufacturer has expansion plans in Wisconsin

By Gusen Yoursy Gazotto Stuff

cated on Highway 14 and Interstate 43 on the village's . The company will also use the bond to expand the facility and buy new equipment during the next three

DARIEN

DARIEN

The protect's foral coat task definition over the state of the stat

atton of \$24.5 million of industrial Revenue Bond-Authority for eight trustimes expansion projects in state.

State appearance between the constant property of the property of the constant property of the constant pro-tead of the co



Tum to LINE/2C

#### Line/Company grows

#### Lauderdale Lakes Improvement Association Donald L Henderson - President

GGEIVE APR - 5 2010 SHRPC

Elkhom, WI 53121 262 742 4970 H 262.617.4206 C Don-Emily@sbcglobal.net

March 30, 2010

Kenneth R Yunker, Executive Director Southeastern Wisconsin Regional Planning Commission P.O. Box 1607 Waukesha, WI 53187-1607

Dear Mr. Yunker,

I am writing to you regarding the March 25, 2010 public hearing held at the Elkhorn High School. I was unable to attend the meeting because I was out of state. Still as the President of the LLIA that has diligently worked to preserve and improve Lauderdale Lakes for over 100 years, I believe it is important to contact you with some observations.

- 1. The notice of the meeting was published, but buried in the public notices of the Elkhorn Independent Newspaper just a few days before the meeting. I hope that SEWRPC will have the courtesy and time to notify the local Government organizations of upcoming public hearings one month in advance of all future meetings. The Lauderdale Lakes homeowners are part of the Lauderdale Lakes Lake Management District and The Town of LaGrange. Neither were directly notified about the recent
- 2. The timing of the meeting was poor from many property owners perspective. It took place during the spring break for some of the area schools, and in a month when many are taking a quick vacation. It would be much preferable to have this type hearing in May when many more could attend.
- 3. I attempted to find the meeting agenda on the SEWRPC website. This was very difficult. As an organization serving the public through local and State Government contracts, I ask that you revise your website to make it more user friendly for the local taxpayer to use. We are effectively paying for your services, and it would be good to be able to see what impacts us on your

#### website.

- 4. I learned from two different Town of LaGrange residents attending the meeting that about 50 people attended the meeting. Traffic on Highway 12 was discussed, and their was a reaffirmation that the "RED LINE" is the preferred route for a future expressway/freeway. However SEWRPC staff seemed to over look the data that had been presented by Town of LaGrange concerned property owner representatives in the fall of 2009. This data clearly showed many more home and businesses effected than SEWRPC listed.
- 5. The Lauderdale Lakes Improvement Association members are very concerned that SEWRPC does not incorporate the input of data that was presented in the fall. Lauderdale Lakes will be negatively impacted and effected by any four lane road construction along the existing Highway 12 route past our Lakes. We would appreciate SEWRPC recognizing and documenting our concerns, and our opposition to the proposed four lane highway.

The Lauderdale Lakes are pristine waters that we want to preserve and share with future generations The LLIA members look forward to your response and how SEWRPC will work more closely with us, The Town of LaGrange, Lauderdale Lakes Lake Management District, and Walworth County in the coming months and years.

Sincerely, Nowell Finduser Donald L Henderson

Cc Scott Mason, LLLMD Chairman Frank Taylor, Town of LaGrange Chairman
Jeff Bluhm, Lutherdale Ministries Exec. Director Gerald Petersen, President, KMLT

#### Lauderdale Lakes Lake **Management District**

N7498 Country Club Drive, Elkhorn, WI 53121 262.642.1690 262.642.9788 fax



April 5, 2010

Kenneth R Yunker, Executive Director Southeastern Wisconsin Regional Planning Commission P.O. Box 1607

Waukesha, WI 53187-1607

#### Dear Mr. Yunker

I am writing to you regarding the March 25, 2010 public hearing held at the Elkhorn High School. As Chairman of the Lauderdale Lakes Lake Management District, a special unit of government under Chapter 33, Wisconsin State Statutes, we have diligently worked to preserve and improve Lauderdale Lakes. Our Lake District represents over 2,500 residents in Walworth County and we are concerned about the jurisdictional highway planning process.

Meeting notices are published, but buried in the public notices of the Elkhorn Independent Newspaper just a few days before the meeting. I respectfully request that SEWRPC will have the courtesy and time to notify the Lauderdale Lake Management District as well as other local units of government and lake organizations of upcoming public hearings at least 15 days in advance of all future meetings. The Lauderdale Lakes residents and property owners are part of the Lauderdale Lakes Lake Management District and The Town of LaGrange or Sugar Creek. Neither were directly notified about the recent meeting.

I attempted to find the meeting agenda on your website. This was very difficult. As an organization serving the public through local and State Government contracts, I ask that you revise your website to make it more user friendly for the local taxpayer to use. We are effectively paying for your services, and it would be good to have better access to information on your website.

At the meeting traffic on Highway 12 was discussed, and their was a reaffirmation that the "RED LINE" is the preferred route for a future expressway/freeway. However SEWRPC staff seemed to over look the data that had been presented by Town of LaGrange concerned property owners in the fall of 2009. This data clearly showed many more homes and businesses effected than SEWRPC now states.

The Lauderdale Lakes Lake Management District is very concerned that SEWRPC has not included the input of data that was presented in the fall of 2009. Lauderdale Lakes will be negatively impacted and affected by any four lane road construction along the existing Highway 12 route past our Lakes. We request that SEWRPC recognize and document our concerns, and opposition to the proposed four lane

Page 2 April 5, 2010

Enclosed is a resolution adopted at a duly convened meeting of the Lake Management District opposing a four lane highway on the current footprint of US Highway 12. The Lake District encourages the Commission to stick with the originally planned "Red Line Route".

The Lauderdale Lakes are high quality waters that we want to preserve for future generations. The Lake Management District looks forward to your response and how SEWRPC will work more closely with us, The Town of LaGrange, other lake organizations, and Walworth County in the coming months and years.

Sincerely

Scott J Mason, Chairman Lauderdale Lakes Lake Management District

enclosures

#### RESOLUTION NO. 2009-01

#### LAUDERDALE LAKES LAKE MANAGEMENT DISTRICT WALWORTH COUNTY

WHEREAS: Lauderdale Lakes and other Southeastern Wisconsin lakes and open lands in Walworth County are an important resource used by the public for recreation and enjoyment of natural beauty providing environmental corridors and habitat; and

WHEREAS: The protection of critical lands are paramount in the protection of water quality, open space and

WHEREAS: Many of the remaining natural assets of south eastern Wisconsin are being threatened by an accelerated rate of land development; and

WHEREAS: We recognize the need for a responsible and holistic approach to managing the development of remaining open space and

WHEREAS: The proposed plan to expand the current Highway 12 into a four lane highway will adversely impact public safety, local businesses, property value, important wetlands and environmental corridors;

#### IT IS THEREFORE, RESOLVED THAT:

The Lauderdale Lakes Lake Management District represents over 2500 property owners and strongly encourages Walworth County, the Wisconsin Department of Transportation and any other jurisdictional entities to not expand US Highway 12 between Elkhorn and Whitewater, Wisconsin into a four (4) lane highway on the existing route in Walworth County.

#### BE IT FURTHER RESOLVED THAT:

We encourage all jurisdictional entities to actively pursue the continuation of four (4) lane highway 12 along the "Red Line Route" beginning at the terminus of the current four lane in Elkhorn, Wisconsin and continuing in a northwesterly direction to Whitewater, Wisconsin west of County Highway H.

Adopted this 10'th day of October, 2009

By a vote of: 5 in favor 0 against 0 abstain

Mp

Scott J. Mason, Chairman Lauderdale Lakes Lake Management District

Lauderdale Lakes Lake Management District

10/20/2009 Page 1 of 2

Name: Affiliation

#150644 v1 - Walw Co JHSP Written Comment Form

#### WRITTEN COMMENT

PUBLIC MEETING/HEARING

THE PRELIMINARY RECOMMENDED YEAR 2035 WALWORTH COUNTY JURISDICTIONAL HIGHWAY SYSTEM PLAN

> Thursday, March 25, 2010 Auditorium
> Elkhorn Area High School
> Elkhorn, Wisconsin

APR -8 2010 SEWRPE

Dowly Family

auto5 Mailing Address N6044 Faster R.C. EKLOW, W.53121

think widering that 12 past they A would be the best way to go as there are steady two laves of traffer there. It going aut her direction al those businesses would affectadard many world close daw

Add sheets as needed and leave at the registration table or give to a SEWRPC staff member or send following the meeting to the Southeastern Wisconsin Regional Planning Commission.

Southeastern Wisconsin Regional Planning Commission W239 N1812 Rockwood Drive P.O. Box 1607

Waukesha, Wisconsin 53187-1607

Phone: 262-547-6721 Fax: 262-547-1103

E-mail: walwibs@swypc.org

Website: www.sewrpc.org/walwjhsp

#### WRITTEN COMMENT

#### PUBLIC MEETING/HEARING

### THE PRELIMINARY RECOMMENDED YEAR 2035 WALWORTH COUNTY JURISDICTIONAL HIGHWAY SYSTEM PLAN

Thursday, March 25, 2010 Auditorium Elkhorn Area High School Elkhorn, Wisconsin

JEFF BLUHM LUTHERDALE Affiliation: Mailing Address: N 1885 U5 Huy/Z ELKHORD WE 53/21

Comment: I am IN FAVOR of extending US Highway 12 (the Red Line Route) to a two traffic lane road from its terminus north of Elkhorn - bypassing Lauderdale Lakes -- to connect with the existing two traffic lane bypass south of Whitewater I OPPOSE the alternative of widening the existing route of US Highway 12 from two to four traffic lanes between the terminus of US Highway 12 north of Elkhorn to just north of Highway A.

Add sheets as needed and leave at the registration table or give to a SEWRPC staff member or send following the meeting to the Southeastern Wisconsin Regional Planning Commission.

Southeastern Wisconsin Regional Planning Commission W239 N1812 Rockwood Drive P.O. Box 1607 Waukesha, Wisconsin 53187-1607 Phone: 262-347-6721 Fax: 262-547-1103 E-mail: walwihsp@sewrpc.org Website: www.sewrpc.org/walwjhsp

01/27/2010 09:03 18882484551

Affiliation:

LUTHERDALE MINISTRY

PAGE 02

#150644 v1 - Walw Co JHSP Written Comment Form

#### WRITTEN COMMENT

#### PUBLIC MEETING/HEARING

### THE PRELIMINARY RECOMMENDED YEAR 2035 WALWORTH COUNTY JURISDICTIONAL HIGHWAY SYSTEM PLAN

Thursday, March 25, 2010 Auditorium Elkhorn Area High School Elkhorn, Wisconsin

MICHAEL HARRISON

LUTHER DALE Mailing Address: W6551 NORTH LAKE SHORE DR.

ELKHORN, WI 53121

Comment I am IN FAVOR of extending US Highway 12 (the Red Line Route) to a two traffic lane road from its terminus north of Elkhorn - bypassing Lauderdale Lakes -- to connect with the existing two traffic lane bypass south of Whitewater. I OPPOSE the alternative of widening the existing route of US Highway 12 from two to four traffic lanes between the terminus of US Highway 12 north of Elkhorn to just north of Highway A.

Add sheets as needed and leave at the registration table or give to a SEWRPC staff member or send following the meeting to the Southeastern Wisconsin Regional Planning Commission.

Southeastern Wisconsin Regional Plenning Commission
W239 N1812 Rockwood Drive
P.O., Box 1607
Waukesha, Wisconsin 53187-1607
Phone: 262-547-7211 Fax: 262-347-1103
E-mail: walwings@eymc.org
Website: www.sewrpc.org/walwjfisp

#150644 v1 - Walw Co JHSP Written Comment Form

#### WRITTEN COMMENT

#### PUBLIC MEETING/HEARING

### THE PRELIMINARY RECOMMENDED YEAR 2035 WALWORTH COUNTY JURISDICTIONAL HIGHWAY SYSTEM PLAN

Thursday, March 25, 2010 Auditorium Elkhorn Area High School Elkhorn, Wisconsin

| Affiliation: Lutherdale |   |
|-------------------------|---|
| Mailing Address:        | N5197 Jason Rd<br>Ekkhorn, WI 53121   |
| Comment:                |   |
| I am IN                 | FAVOR of extending US Highway 12 (the Red Line Route) to a two traffic  |
| lane road               | from its terminus north of Elkhorn – bypassing Lauderdale Lakes – to  |
| connect                 | with the existing two traffic lane bypass south of Whitewater.  |
|                         |   |
| I OPPOS                 | SE the alternative of widening the existing route of US Highway 12 from   |
|                         | SE the alternative of widening the existing route of US Highway 12 from<br>ur traffic lanes between the terminus of US Highway 12 north of Elkhorn to |
| two to fo               |   |
| two to fo               | ur traffic lanes between the terminus of US Highway 12 north of Elkhorn to  |
| two to fo               | ur traffic lanes between the terminus of US Highway 12 north of Elkhorn to  |

Add sheets as needed and leave at the registration table or give to a SEWRPC staff member or send following the meeting to the Southeastern Wisconsin Regional Planning Commission.

Southeastern Wisconsin Regional Planning Commission W239 N1812 Rockwood Drive W239 N1812 Rockwood Drive
P.O. Box 1607
Waukesha, Wisconsin 53187-1607
Phone: 262-547-6721 Fax: 262-547-1103
E-mail: walwijss@aewtpc.org
Website: www.sewtpc.org/walwijfsp

01/27/2010 09:03 18882484551

LUTHERDALE MINISTRY

PAGE 04

#150644 v1 - Walw Co JHSP Written Comment Form

#### WRITTEN COMMENT

### PUBLIC MEETING/HEARING THE PRELIMINARY RECOMMENDED YEAR 2035 WALWORTH COUNTY JURISDICTIONAL HIGHWAY SYSTEM PLAN

Thursday, March 25, 2010 Auditorium Elkhorn Area High School Elkhorn, Wisconsin Casey Robde Name Lutherdale Bible Camp Affiliation: 207 & Court St. Mailing Address: EKhan W1 53121

| lane road from its terminus north of Elkhorn – bypassing Lauderdale Lakes – to connect with the existing two traffic lane bypass south of Whitewater.  I OPPOSE the alternative of widening the existing route of US Highway 12 from two to four traffic lanes between the terminus of US Highway 12 north of Elkhorn to just north of Highway A. | I am IN FAVOR of extending US Highway 12 (the Red Line Route) to a two traffi      |
|---|--|
| I OPPOSE the alternative of widening the existing route of US Highway 12 from two to four traffic lanes between the terminus of US Highway 12 north of Elkhorn t  | lane road from its terminus north of Elkhorn - bypassing Lauderdale Lakes to       |
| two to four traffic lanes between the terminus of US Highway 12 north of Elkhorn t  | connect with the existing two traffic lane bypass south of Whitewater.             |
|   | I OPPOSE the alternative of widening the existing route of US Highway 12 from      |
| just north of Highway A.  | two to four traffic lanes between the terminus of US Highway 12 north of Elkhorn t |
|   | just north of Highway A.   |

Add sheets as needed and leave at the registration table or give to a SEWRPC staff member or send following the meeting to the Southeastern Wisconsin Regional Planning Commission.

Southeastern Wisconsin Regional Planning Commission
W239 N1812 Rockwood Drive
P.O. Box 1607
Waukesha, Wisconsin 53187-1607
Phone: 262-547-6721 Fex: 262-547-1103
E-mail: walwinbs@ewmpc.org
Website: www.sewmpc.org/walwjfssp

Comment:

#150644 v1 - Walw Co JHSP Written Comment Form

#### WRITTEN COMMENT

#### PUBLIC MEETING/HEARING

### THE PRELIMINARY RECOMMENDED YEAR 2035 WALWORTH COUNTY JURISDICTIONAL HIGHWAY SYSTEM PLAN Thursday, March 25, 2010

Auditorium

Elkhorn Area High School
Elkhorn, Wisconsin Marilyn Lester Gladhurst Lotzz

Affiliation: Mailing Address: 4)5470 CR. RS Olkhan WI 53/2/ 262-742-4796

Comment am IN FAVOR of extending US Highway 12 (the Red Line Route) to a two traffic lane road from its terminus north of Elkhorn - bypassing Lauderdale Lakes -- to connect with the existing two traffic lane bypass south of Whitewater. I OPPOSE the alternative of widening the existing route of US Highway 12 from two to four traffic lanes between the terminus of US Highway 12 north of Elkhorn to just north of Highway A.

Comment. Bost immediate solution extend Rodline Route to A (New H Rd) now + Add sheets as needed and leave at the registration table or give to a SEWRPC staff member or send following the meeting to the Southeastern Wisconsin Regional Planning Commission.

This gets havy sor traffic off north 12/67 and

Southeastern Wisconsin Regional Pleanting Commission
W239 N1812 Rockwood Drive
PO. Box 1697
Waukesha, Wisconsin 53187-1607
Waukesha, Wisconsin 53187-1607
Phone: 262-547-6721 Fax: 262-547-1103
E-mail: walwinks@deeprox.com
Waterneywww.scwng.org/brokwingo/
Walkesha, Wisconsin 53187-1607
Walkesha, Wisconsin 53187

01/27/2010 09:03 18882484551

LUTHERDALE MINISTRY

PAGE 06

#150644 v1 - Walw Co JHSP Written Cor

#### WRITTEN COMMENT

#### PUBLIC MEETING/HEARING

THE PRELIMINARY RECOMMENDED YEAR 2035 WALWORTH COUNTY JURISDICTIONAL HIGHWAY SYSTEM PLAN

Thursday, March 25, 2010 Auditorium Elkhorn Area High School Elkhorn, Wisconsin Kathy Dittner

Name: Lutherdale Bible Camp

Mailing Address: N7891 US HWY12 Elkhorn W1 53121

I am IN FAVOR of extending US Highway 12 (the Red Line Route) to a two traffic lane road from its terminus north of Elkhorn – bypassing Lauderdale Lakes -- to connect with the existing two traffic lane bypass south of Whitewater. I OPPOSE the alternative of widening the existing route of US Highway 12 from

two to four traffic lanes between the terminus of US Highway 12 north of Elkhorn to just north of Highway A.

Add sheets as needed and leave at the registration table or give to a SEWRPC staff member or send following the meeting to the Southeastern Wisconsin Regional Planning Commission.

Southeastern Wisconsin Regional Planning Commission W239 N1812 Rockwood Drive P.O. Box 1607 Waukesha, Wisconsin 53187-1607 Phone: 262-547-6721 Fast: 262-547-1103 B. R. Tangil unbulsche Misconson or E-mail: walwihsp@sewrpc.org
Website: www.sewrpc.org/walwjhsp

#150644 v1 - Walw Co JHSP Written Comment Form

#### WRITTEN COMMENT

#### PUBLIC MEETING/HEARING

### THE PRELIMINARY RECOMMENDED YEAR 2035 WALWORTH COUNTY JURISDICTIONAL HIGHWAY SYSTEM PLAN

Thursday, March 25, 2010 Auditorium Elkhorn Area High School Elkhorn, Wisconsin

CHARLES SHIRLLY LUTHERSALE BIDLE CAMP Affiliation: Mailing Address: N 7891 US Hwy 12 FIKHORN, WI 53121

| - | I am IN FAVOR of extending US Highway 12 (the Red Line Route) to a two traffic | - |
|---|--|---|
| _ | lane road from its terminus north of Elkhorn bypassing Lauderdale Lakes to     | _ |
|   | connect with the existing two traffic lane bypass south of Whitewater.         | - |
| _ |  | _ |

I OPPOSE the alternative of widening the existing route of US Highway 12 from two to four traffic lanes between the terminus of US Highway 12 north of Elkhorn to just north of Highway A.

Add sheets as needed and leave at the registration table or give to a SEWRPC staff member or send following the meeting to the Southeastern Wisconsin Regional Planning Commission.

Southeastern Wisconsin Regional Planning Commission W239 N1812 Rockwood Drive P.O. Box 1607 Waukesha, Wisconsin 53187-1607 Phone: 262-547-6721 Fax: 262-547-1103 E-mail: walwihsp@sewrpc.org Website: www.sewrpc.org/walwjhsp

W 52 48 Publa But All (5312) South Eastern Planing Commission W 239 N 1812 Rackwar AN 90 Bet 1607 Waukepa, W, 53187-1697 Physic 262-547-6721 tax 262-547-1103 Lew Ser's agence The widering of U.S. Huy Sa.

To much distriction of businesses
forms, Lames, contary's a like perpentifforms & where Whitevery

Service & Whitevery

That I list D APR - 9 2010 RPC

#### WRITTEN COMMENT

#### PUBLIC MEETING/HEARING

### THE PRELIMINARY RECOMMENDED YEAR 2035 WALWORTH COUNTY JURISDICTIONAL HIGHWAY SYSTEM PLAN

Thursday, March 25, 2010 Auditorium Elkhorn Area High School Elkhorn, Wisconsin



| Name:            | Robert and Barbara Arnol              |
|------------------|---------------------------------------|
| Affiliation:     |                                       |
| Mailing Address: | N6202 Foster Road<br>Elkhorn WI 53121 |
|                  |                                       |

Comment:

We live on Foster Road, about three miles north of Elkhorn, wisconsin and frequently have to cross USH 12 on CTH ES and also CTH A. Both intersections are difficult and dangerous to cross because of heavy traffic on USH 12.

We feel that reconstruction and widening of the existing route of USH 12, between the terminus of the USH 12 freeway in the City of Elkhorn and a point north of CIHA to four traffic lanes, is definitely needed in the short term. Highway safety concerns and the fact that the existing highway is now in a state of disrepair, makes this all the more urgent.

Add sheets as needed and leave at the registration table or give to a SEWRPC staff member or send following the meeting to the Southeastern Wisconsin Regional Planning Commission.

Southeastern Wisconsin Regional Planning Commission
W239 N1812 Rockwood Drive
P.O. Box 1607
Waukesha, Wisconsin 53187-1607
Phone: 262-547-6721 Fax: 262-547-1103
E-mail: walwijhsgösewype.org
Website: www.sewrpc.org/walwijhsp

#150644 v1 - Walw Co JHSP Written Comment Forn

#### WRITTEN COMMENT

#### PUBLIC MEETING/HEARING

THE PRELIMINARY RECOMMENDED YEAR 2035 WALWORTH COUNTY JURISDICTIONAL HIGHWAY SYSTEM PLAN

RISDICTIONAL HIGHWAY SYSTEM PLAN

Thursday, March 25, 2010

Auditorium

Elkhorn Area High School

Elkhorn, Wisconsin

USTILL EXPLARATOT

DICERNED PROPERTY OWNER



Affiliation:

Mailing Address:

CONCERNED FROM. NG059 FOSTER RO PO BOX 528 ELKHORN WI 5312

Comment:

AS A BUSINESS AND PROPERTY OWNER OF ELKHORN,

T AM ENCOURAGING THE SUGGESTION TO WIDEN
EXISTING 12/67 FROM ITS INTERSECTION IN
ELKHURN, CONTINUING TO COUNTY A, TO BE FOUR
LANES. TRAVELUE THIS ROUTE DAILY, T AM
FAMILIAR WITH SOME OF THE CONJESTION THAT
CONSISTS. I HAVE ALSO NOTICED THAT AFTER
LANGROALE LAKES THERE IS VIRTUALLY NO
CONJESTION. BY WIDENING 12/67 ONLY TO CTY A
SEEMS TO BE THE PERFECT SOLUTION

Add sheets as needed and leave at the registration table or give to a SEWRPC staff member or send following the meeting to the Southeastern Wisconsin Regional Planning Commission.

Southeastern Wisconsin Regional Planning Commission
W239 N1812 Rockwood Drive
P.O. Box 1607
Waukesha, Wisconsin 53187-1607
Phone: 262-547-6721 Fax: 262-547-1103
Famali: walwibga@swypc.org
Website: www.sewrpc.org/walwjhsp

#150644 v1 - Walw Co JHSP Written Comment Form

Comment

#### WRITTEN COMMENT

#### PUBLIC MEETING/HEARING

### THE PRELIMINARY RECOMMENDED YEAR 2035 WALWORTH COUNTY JURISDICTIONAL HIGHWAY SYSTEM PLAN

Thursday, March 25, 2010 Auditorium Elkhorn Area High School Elkhorn, Wisconsin APR 14 2010

| ruine.           | - Vaccine trent     |   |
|------------------|---------------------|---|
| Affiliation:     |                     | L |
| Mailing Address: | N7990 Co. Rd. O     |   |
|                  | Whitewater WI 53190 |   |
|                  |                     |   |

| go with   | the newer plan of widening  | the  |
|-----------|---|------|
| existing  | beliet that the state show<br>the newer plan of widening<br>USHIZ route. It displaces fer | wer  |
| homes a   | I does not impact the envir   | onma |
| the way   | he flanned extension would.   |      |
| Final Cos | would also be 1855.   |      |
|           |   |      |
|           |   |      |
|           |   |      |
|           |   |      |
|           |   |      |
|           |   |      |
|           |   |      |
|           |   |      |

Add sheets as needed and leave at the registration table or give to a SEWRPC staff member or send following the meeting to the Southeastern Wisconsin Regional Planning Commission.

Southeastern Wisconsin Regional Planning Commission W239 N1812 Rockwood Drive P.O. Box 1607
Waukesha, Wisconsin 53187-1607
Phone: 262-547-6721 Fax: 262-547-1103
E-mail: walwjhsp@sewrpc.org
Website: www.sewrpc.org/walwjhsp

04/15/2010 16:44 2626422

Name:

Mailing Addre

URIEL PHARMACY

PAGE 01/09

#150644 v1 - Walw Co JHSP Written Comment Form

#### WRITTEN COMMENT

#### PUBLIC MEETING/HEARING

THE PRELIMINARY RECOMMENDED YEAR 2035 WALWORTH COUNTY
JURISDICTIONAL HIGHWAY SYSTEM PLAN

Thursday, March 25, 2010
Anditorium
Elikhorn Are High School
Elikhorn, Wisconsin
Elikhorn, Wisconsin
Artist Chey
NSW Count RAN
East Teo y au

| ent | <u>.</u>  |
|-----|---|
|     | am IN FAVOR of extending US Highway 12 (the Red Line Route) to a two traffic        |
| 1   | lane road from its terminus north of Elkhom - bypassing Lauderdale Lakes to         |
| •   | connect with the existing two traffic lane bypass south of Whitewater.              |
| 1   | OPPOSE the alternative of widening the existing route of US Highway 12 from         |
| 1   | two to four traffic lanes between the terminus of US Highway 12 north of Elkhorn to |
| i   | just north of Highway A.  |

Add sheets as needed and leave at the registration table or give to a SEWRPC staff member or send following the meeting to the Southeastern Wisconsin Regional Planning Commission.

Southeastern Wisconsin Regional Planning Commission
W239 N1817 Rockwood Drive
P.O. Box 1607
Wankesha, Wisconsin 53187-1607
Phone: 262-547-7721 Fex: 262-547-1103
E-mail: yellvijbgfdeswyrc.org
Website: www.sewrpc.org/walwjhsp

04/15/2010 15:44 2626422

#150644 v1 - Walw Co JHSP Written Comment Fore

#### WRITTEN COMMENT

#### PUBLIC MEETING/HEARING

THE PRELIMINARY RECOMMENDED YEAR 2035 WALWORTH COUNTY JURISDICTIONAL HIGHWAY SYSTEM PLAN

Thursday, March 25, 2010 Auditorium Auditorium Elkhorn Area High School Elkhorn, Wisconsin

Agatha Elmes.

| Mailing  | Address: <u>3120 Welland</u> Way <u>East Troy, WI Salzo</u>  |
|----------|--|
| Comme    | ent:   |
| <u> </u> | I am IN FAVOR of extending US Highway 12 (the Red Line Route) to a two traffic lane road from its terminus north of Elkhorn – bypassing Lauderdale Lakes – to connect with the existing two traffic lane bypass south of Whitewater.  I OPPOSE the alternative of widening the existing route of US Highway 12 from two to four traffic lanes between the terminus of US Highway 12 north of Elkhorn to just north of Highway A. |
|          |  |

Add sheets as needed and leave at the registration table or give to a SEWRPC staff member or send following the meeting to the Southeastern Wisconsin Regional Planning Commission.

stern Wisconsin Regional Planning Commission W239 N1812 Rockwood Drive P.O. Box 1607 P.O. Box 1607 Waukesha, Wisconsin 53187-1607 Phone: 262-547-6721 Fax: 262-547-1103 E-mail: walwihsp@sewrpc.org Website: www.sewrpc.org/walwihen

04/15/2010 16:44 2626422

#150644 v1 - Walw Co JHSP Written Commont Form

#### WRITTEN COMMENT

PUBLIC MEETING/HEARING

THE PRELIMINARY RECOMMENDED YEAR 2035 WALWORTH COUNTY JURISDICTIONAL HIGHWAY SYSTEM PLAN

Thursday, March 25, 2010 Auditorium Auditorium
Elkhorn Area High School
Elkhorn, Wisconsin

Andrea L Clemens

Affiliation:

Mailing Address: W2809 Rivemoth Rd East Troy, WI

Comment

I am IN FAVOR of extending US Highway 12 (the Red Line Route) to a two traffic

lane road from its terminus north of Elkhorn - bypassing Lauderdale Lakes -- to

connect with the existing two traffic lane bypass south of Whitewater.

I OPPOSE the alternative of widening the existing route of US Highway 12 from

two to four traffic lanes between the terminus of US Highway 12 north of Elkhorn to

just north of Highway A.

Attornally oppose intering us Hwy 12, to Harts. What would the bos medsels, houses, largayette cemetry etc. do it he road expandion cut into their property? Not to mention the noise Add sheets as needed and ledve at the registration hable or give to a SEWAPC staff member or send following the meeting to the Southeastern Wisconsin Regional Planning Commission.

Lactor bactor!

Southeastern Wisconsin Regional Planning Commission W239 N1812 Rockwood Drive P.O. Box 1607 P.O. Box 1607
Waukesha, Wisconsin 53187-1607
Phone: 262-547-6721 Fax: 262-547-1103
E-mail: walwihsp@sewrpc.org
Website: www.sewrpc.org/walwihsp

04/15/2010 15:44 2526422

#150644 v1 - Walw Co JHSP Written Con

WRITTEN COMMENT

PUBLIC MEETING/HEARING

THE FRELIMINARY RECOMMENDED YEAR 2035 WALWORTH COUNTY JURISDICTIONAL HIGHWAY SYSTEM PLAN

Thursday, March 25, 2010 Auditorium

Elkhorn Area High School
Elkhorn, Wisconsin

Charlie F Clemens Mailing Address: W 2809 Friemoth Rd East Troy, WI 53130

Comment:

Affiliation:

I am IN FAVOR of extending US Highway 12 (the Red Line Route) to a two traffic lane road from its terminus north of Elkhorn - bypassing Lauderdale Lakes - to

connect with the existing two traffic lane bypass south of Whitewater. I OPPOSE the alternative of widening the existing route of US Highway 12 from two to four traffic lanes between the terminus of US Highway 12 north of Elkhorn to

just north of Highway A.

Add sheets as needed and leave at the registration table or give to a SEWRPC staff member or send following the meeting to the Southeastern Wisconsin Regional Planning Commission.

Southeastern Wisconsin Regional Planning Commission
W239 N1812 Rockwood Drive
P.O. Box 160
Waukesha, Wisconsin 53187-1507
Phone: 262-547-6721 Part; 262-547-1103
E-mail: welvisling@de-winc.org
Website: www.sewrpc.org/walwjfsp

#150644 vi ~ Water Co JHSP Written Comment F

#### WRITTEN COMMENT

PUBLIC MEETING/HEARING

THE PRELIMINARY RECOMMENDED YEAR 2035 WALWORTH COUNTY JURISDICTIONAL HIGHWAY SYSTEM PLAN

Thursday, March 25, 2010 Elkhorn Area High School Elkhorn, Wisconsin

Graham Chant

Affiliation:

Mailing Address: N/623 GENEVA AVE Lake Geneva, WI 53147

Comment:

I am IN FAVOR of extending US Highway 12 (the Red Line Route) to a two traffic lane road from its terminus north of Elkhorn - bypassing Lauderdale Lakes - to

connect with the existing two traffic lane bypass south of Whitewater. 1 OPPOSE the alternative of widening the existing route of US Highway 12 from to to four traffic lanes between the terminus of US Highway 12 north of Elkhorn to

just north of Highway A.

add sheets as needed and leave at the registration table or give to a SEWRPC staff member or send following the meeting to the Southeastern Wisconsin Regional Planning Commission.

Southeastern Wisconsin Regional Planning Con W239 N1812 Rockwood Drive P.O. Box 1607 P.O. BOX 100/
Waukesha, Wisconsin 53187-1607
Phone: 262-547-6721 Fax: 262-547-1103
E-mail: walwihsp@sewrpc.org
Website: www.sewrpc.org/walwihsp

#### WRITTEN COMMENT

#### PUBLIC MEETING/HEARING

### THE PRELIMINARY RECOMMENDED YEAR 2035 WALWORTH COUNTY JURISDICTIONAL HIGHWAY SYSTEM PLAN

Thursday, March 25, 2010
Auditorium
Elkhorn Area High School
Elkhorn, Wisconsin

| Name:            | Lynne Juls        |
|------------------|-------------------|
| Affiliation:     |                   |
| Mailing Address: | NEYDO WOOLHOR DY  |
|                  | ElChorn, WIL53121 |
|                  |                   |

| lane road from its terminus north of Elkhorn - bypassing Lauderdale Lakes - to connect with the existing two traffic lane bypass south of Whitewater.  I OPPOSE the alternative of widening the existing route of US Highway 12 from      | - | I am IN FAVOR of extending US Highway 12 (the Red Line Route) to a two traffic      |
|---|---|---|
| connect with the existing two traffic lane bypass south of Whitewater.  I OPPOSE the alternative of widening the existing route of US Highway 12 from two to four traffic lanes between the terminus of US Highway 12 north of Elkhorn to | - |   |
| I <b>OPPOSE</b> the alternative of widening the existing route of US Highway 12 from two to four traffic lanes between the terminus of US Highway 12 north of Elkhom to   | - |   |
| two to four traffic lanes between the terminus of US Highway 12 north of Elkhom to  |   | connect with the existing two traffic lane bypass south of whitewater.              |
|   |   | I OPPOSE the alternative of widening the existing route of US Highway 12 from       |
| just north of Highway A.  |   | two to four traffic lanes between the terminus of US Highway 12 north of Elkhorn to |
|   | - | just north of Highway A.  |

Add sheets as needed and leave at the registration table or give to a SEWRPC staff member or send following the meeting to the Southeastern Wisconsin Regional Planning Commission.

Southeastern Wisconsin Regional Planning Commission W239 N1812 Rockwood Drive P.O. Jen x1607

Wankesha, Wisconsin 53187-1607

Phone: 262-547-6721 Fex: 262-547-1103

E-mail: walwijsn5geswmc.org
Website: www.sewrpc.org/walwijnsp

URIEL PHARMACY PAG

#150614 v1 - Walw Co JHSP Written Comment Form

04/15/2010 16:44 2626422

#### WRITTEN COMMENT

#### PUBLIC MEETING/HEARING

### THE PRELIMINARY RECOMMENDED YEAR 2035 WALWORTH COUNTY JURISDICTIONAL HIGHWAY SYSTEM PLAN

Thursday, March 25, 2010 Auditorium Elkhorn Area High School Elkhorn, Wisconsin

| Name;            | Amy Block                                   |
|------------------|---|
| Affiliation:     | C. (-1)                                     |
| Mailing Address: | 1851 Division H (F1)<br>East Troy, WI 53/20 |

11

Comment

I am IN FAVOR of extending US Highway 12 (the Red Line Route) to a two traffic lane road from its terminus north of Elkhorn – bypassing Lauderdale Lakes – to connect with the existing two traffic lane bypass south of Whitewater.

I OPPOSE the alternative of widening the existing route of US Highway 12 from two to four traffic lanes between the terminus of US Highway 12 north of Elkhorn to just north of Highway A.

Add sheets as needed and leave at the registration table or give to a SEWRPC staff member or send following the meeting to the Southeastern Wiscontin Regional Planning Commission.

outheastern Wisconsin Regional Planning Commission
W239 N1812 Rockwood Drive
PO. Box 1607
Wautesta, Wisconsin 53187-1607
Phote: 262-547-6721 Par: 262-547-1103
B-mail: "wijwijsng/äeymcong
Website: www.sewrpo.org/walwjhsp

#150644 vl - Walw Co JHSP Written Commont Form

#### WRITTEN COMMENT

#### PUBLIC MEETING/HEARING

### THE PRELIMINARY RECOMMENDED YEAR 2035 WALWORTH COUNTY JURISDICTIONAL HIGHWAY SYSTEM PLAN

Thursday, March 25, 2010
Auditorium
Elkhorn Area Righ Sohool
Bikhorn, Wisconsin
MACK MCKIDDEN

| Affiliation:  |   |
|---|---|
| Mailing Address: N8464 Sterman Rd East Troy, WI 53130   |   |
| Comment:  |   |
| I am IN FAVOR of extending US Highway 12 (the Red Line Route) to a two traffic  |   |
| connect with the existing two traffic lane bypass south of Whitewater.  | _ |
| I OPPOSE the alternative of widening the existing route of US Highway 12 from two to four traffic lanes between the terminus of US Highway 12 north of Elkhorn to | 1 |
| just north of Highway A.  | _ |
|   | _ |

Add shoets as needed and leave at the registration table or give to a SEWRPC staff member or send following the meeting to the Southeastern Wisconsin Regional Planning Commission.

Southeastern Wilconsin Regionia Plenning Commission
W29 N1812 Rocknood Drive
P.O. Box 1607
Waukesha, Wisconsin 53187-1607
Photo: 262-547-6721 Fee: 262-547-1103
E-misit: waitwing@gewyre.org
Website: www.sewpt.org/waitylisp

04/15/2010 16:44 2626422

URIEL PHARMACY

PAGE 09/09

#150644 v1 - Walw Co JHSP Written Comment Form

#### WRITTEN COMMENT

#### PUBLIC MEETING/HEARING

### THE PRELIMINARY RECOMMENDED YEAR 2035 WALWORTH COUNTY JURISDICTIONAL HIGHWAY SYSTEM PLAN

Thursday, March 25, 2010 Auditorium Elkhorn Area High School Elkhorn, Wisconsin

| Name;            | Anne Chart       |
|------------------|------------------|
| Affiliation:     |                  |
| Mailing Address: | NILIB Geneva Ave |
|                  | Lake Geneva, WI  |
|                  | 53147            |
| Commonts         |                  |

|   | I am IN FAVOR of extending US Highway 12 (the Red Line Route) to a two traffic      | _ |
|---|---|---|
|   | lane road from its terminus north of Elkhorn – bypassing Lauderdale Lakes – to      | _ |
|   | connect with the existing two traffic lane bypass south of Whitewater.              | _ |
| X | I OPPOSE the alternative of widening the existing route of US Highway 12 from       | _ |
|   | two to four traffic lanes between the terminus of US Highway 12 north of Elkhorn to | _ |
|   | just north of Highway A.  | - |
|   |   |   |
|   |   |   |
|   |   | _ |

Add sheets as needed and leave at the registration table or give to a SEWRPC staff member or send following the meeting to the Southeastern Wisconsin Regional Planning Commission.

Southeastern Wisconsin Regional Planning Commission W239 N1812 Rockwood Drive P.O., Box 1607
Waukesha, Wisconsin 53187-1607
Phone: 262-547-6721 Fex: 262-547-1105
E-mail: walwijsgewenc.org
Website: www.sewrpc.org/walwijfsp

SEVEPC

From: Margaret L. Pulera, M.D. W9539 McFarlane Road Darien, Wisconsin 53114-1208 Please enter my comments and articles into the public record.

as a member of the Advisory Committee of the Hwy 14-11 Corridor Study, 2 oppose any new 4 lane highway going from Reterstate 43 (by Darion) to the south side of Jansville (most of the proposed new good is in Rock Country).

Reasons: 1 Lost of best farmland in the world,

@ Traffic studies used to justify a new highway by Wis. 207 are outdood (from 2003).

Please see enclosed three articles. Thank you, Margaret L. Quera

Saturday, October 6, 2007 • 5B

#### Gazette

Wis. Farmland down 30.000 acres annually: Report

X055 07 9 million

0076 in 95yro. We cannot Sustain

MADISON
Wisconsin is losing 30,000 acres.
Wisconsin is losing 30,000 acres.
of farmland per year, but the state's
agricultural diversity has insulated
it against farming downtrends, according to a report this week.
The study by the Wisconsin
Academy of Sciences, Arts and Letters found Wisconsin had nearly study
in the state of the state

ters found Wisconsin had nearly 24 million agricultural acres in 1950. By 2005 that number had dropped 15 million of 15 million. The control of 15 million of 1

Among them:

Create a statewide grant program to purchase 25-year easements on land, or so-called purchases of development rights, that would prevent development.

Establish agricultural enterprise areas with farming clusters where development would be prohibited for fixed periods of time. When the property of the property and program and forestry ambassadors to educate people about land preservation.

forestry ambassadors to educate people about Inal preservation.

■ Convene a summit to develop ways to improve health care for farmers, which is to be considered to the control of the c

ing the report, saying it will increase awareness of rural issues. The report now goes to Rod Milsestuen, secretary of the state Department of Agriculture, Trade awareness of the Agriculture, Trade lawmakers, Lyon said.

DATCP spokeswoman Donna Hawmakers, Lyon said one at the agency had seen the report to comment on it. The report, however, includes an essay by Nilsestuen in which he reminisces about his Norwegian essay by Nilsestuen in which he reminisces about his Norwegian essay by Nilsestuen in which he reminisces about his Norwegian Laments the state's farmland losses. Lyon said the committee that crafted the report hopes to solicit money from farming and conservation groups.

News

### Scientist: Land doesn't get better than on Rock Prairie

ANNEWILLE (AP)—
A glacier that more of soul in Waldation.

meter of Soil Science at United State of Soil Science at United State S mat may ee a on ego-curric, but I certainly as short of the company of the company of the company of the com-bination of climate and everything we have on the Rock Pariarie is very, vory unique. "All the good unif har-"Mattison is not alone in using "perfect" to describe "gow crops, so the ground-using "perfect" to describe "gow crops, so the ground-

"All the good stuff hap-pens in Rock County." Madison is not alone in using "perfect" to describe the prairie's growing

The you look over the promise, it does not seen that the potential that we will be the promise that the promise that we will be the promise that we will be the promise that we will be the promise that so its in Occonomower in a rate laws was as the Pabel Farms. The soil was be audited praints soil, Madham and the promise that we will be the promise to the promise that we will be the promise that we will be promise that the promise that we will be come the promise that the promise that we will be promise that the promise that we will be promise that the promise that we will be promise that the p

## **Traffic** deaths decrease

Fewer fatalities also

reported statewide By Ted Sullivan

JANESVILLE

Officials aren't ready to declare victory, but they have rea-son to celebrate: Traffic deaths



and driving under the influence."

Rock County had 18 traffic deaths in 2009, below the five-year average of 26, according to Wisconsin Department Or Transportation data.

Statewide, traffic deaths declined in 2009 to 545, the low-set total since 1944, according to the transportation department.

to the transportation department.

Officials can't pinpoint the reason for the decline, but they said drivers are becoming safer.

Last year, the state saw few-re alcohol-related fatalities, fewer pedestrian fatalities and a new primary seat belt law, officials said.

Improved weather, more

Improved weather more

Turn to TRAFFIC on Page 9A

# The Janesville in county (Rock County) Friday, January 8, 2010 • Our 165th Year

## **Traffic/**Decline in fatalities began back in 2007: Officials

Continued from IA
law enforcement mobilization patrols and safer carsalso contributed to fewer deaths, officials said.

"All those little things add up to saving a life or two, and were making progress," Groelle said.

Taffic deaths started to decline in late 2007.
Officials attributed the trend to high gas prices and economic troubles causing people to drive less, said Dennis Hughes, the chief of safety programs for the state's Bureau of Thansportation Safety.

Last year, that theory was designed to the proper death of the control of the proper death of the control of the composition of the control of the contro

#### WRITTEN COMMENT

#### PUBLIC MEETING/HEARING

### THE PRELIMINARY RECOMMENDED YEAR 2035 WALWORTH COUNTY JURISDICTIONAL HIGHWAY SYSTEM PLAN

Thursday, March 25, 2010 Auditorium Elkhorn Area High School

ayu. 15-10

DONALD D SYKALA

LAUSONNER Mailing Address: N7389 CTY RD H ELKHORN, WI 53/21

Name:

| - | I am IN FAVOR of extending US Highway 12 (the Red Line Route) to a two traffic      |
|---|---|
|   | lane road from its terminus north of Elkhorn - bypassing Lauderdale Lakes to        |
|   | connect with the existing two traffic lane bypass south of Whitewater.              |
|   | OPPOSE the alternative of widening the existing route of US Highway 12 from         |
|   | two to four traffic lanes between the terminus of US Highway 12 north of Elkhorn to |
|   | just north of Highway A.  Dorr All D. Sylhade Jeganett C. Serlada                   |
|   | Sugareth l. Dulala  |

Add sheets as needed and leave at the registration table or give to a SEWRPC staff member or send following the meeting to the Southeastern Wisconsin Regional Planning Commission.

Southeastern Wisconsin Regional Planning Commission W239 N1812 Rockwood Drive P.O. Box 1607 Wattkesha, Wisconsin 53187-1607 Phone: 262-547-5721 Fax: 262-547-1103 E-mail: walwjhsp@sewrpc.org Website: www.sewrpc.org/walwjhsp

APR/16/2010/FRI 03:53 PM WITTCO FOOD SERVICE

FAX No. 414 354 2821

#150644 v1 - Walsy Co JHSP Written Comment Form

#### WRITTEN COMMENT

#### PUBLIC MEETING/HEARING

### THE PRELIMINARY RECOMMENDED YEAR 2035 WALWORTH COUNTY JURISDICTIONAL HIGHWAY SYSTEM PLAN Thursday, March 25, 2010

Auditorium
Blikhorn Area High School
Blikhorn, Wisconsin

Devid C. De Angel \$ LLIA Director of Besident Affiliation:

Mailing Address: <u>U5603 Forest RO</u>
<u>Elkhuru W.F</u> 53/2/

Comment:

I am IN FAVOR of extending US Highway 12 (the Red Line Route) to a two traffic lane road from its terminus north of Elkhorn - bypassing Lauderdale Lakes -- to connect with the existing two traffic lane bypass south of Whitewater. I **OPPOSE** the alternative of widening the existing route of US Highway 12 from two to four traffic lanes between the terminus of US Highway 12 north of Elkhorn to just north of Highway A.

I do not in form of widening the EXSTING TOOL (RT 12)

Add sheets as needed and leave at the registration table or give to a SBWRPC staff member or send following the meeting to the Southeastern Wisconsin Regional Planning Commission.

Southeastern Wisconsin Regional Planning Commission W239 N1812 Rockwood Drive P.O. Box, 1607 Westesha, Wisconsin 52187-1607 Westesha, Wisconsin 52187-1607 Phone: 262-547-6721 Fee 262-547-1103 E-mail: walnylins@sewpc.org

#### WRITTEN COMMENT

#### PUBLIC MEETING/HEARING

### THE PRELIMINARY RECOMMENDED YEAR 2035 WALWORTH COUNTY JURISDICTIONAL HIGHWAY SYSTEM PLAN

Thursday, March 25, 2010 Auditorium Elkhorn Area High School Elkhorn, Wisconsin

Debra Ferrari

Lauderdale lakes homeowner Affiliation:

W5395 Strybarklane EKNOM, WI S3121 Mailing Address:

| Comm | ent: |
|------|------|
|------|------|

| connect with the existing two traffic lane bypass south of Whitewater.           |
|--|
| I OPPOSE the alternative of widening the existing route of US Highway 12 from    |
| two to four traffic lanes between the terminus of US Highway 12 north of Elkhorn |
| just north of Highway A.   |
|  |

Add sheets as needed and leave at the registration table or give to a SEWRPC staff member or send following the meeting to the Southeastern Wisconsin Regional Planning Commission.

Southeastern Wisconsin Regional Planning Commission W239 N1812 Rockwood Drive P.O. Box 1607 Waukesha, Wisconsin 53187-1607 Phone: 262-547-5721 Fax: 262-547-1103 E-mail: walwjhsp@sewrpc.org
Website: www.sewrpc.org/walwjhsp

FRI, APR, 16, 2010 07:05 AM Wal Co Central Rec

FAX No. 1 262 741 4492

P. 001/001

#### WRITTEN COMMENT PUBLIC MEETING/HEARING

#### THE PRELIMINARY RECOMMENDED YEAR 2035 WALWORTH COUNTY JURISDICTIONAL HIGHWAY SYSTEM PLAN

Thursday, March 25, 2010 Auditorium Elkhorn Area High School Elkhorn, Wisconsin

JAY MARITZ Affiliation: Mailing Address: W4993 DUNBAR DR ELYHORN WI 53/2/

Comment:

| lane road from its terminus north of Elkhorn - bypassing Lauderdale Lakes to       |
|--|
| connect with the existing two traffic lane bypass south of Whitewater.             |
| I OPPOSE the alternative of widening the existing route of US Highway 12 from      |
| two to four traffic lanes between the terminus of US Highway 12 north of Elkhorn t |
| just north of Highway A.   |

Add sheets as needed and leave at the registration table or give to a SEWRPC staff member or send following the meeting to the Southeastern Wisconsin Regional Planning Commission.

Sbutheastern Wisconsin Regional Planning Commission
W239 N1812 Rockwood Drive
R. D. Box 1607
Waukeshe, Wisconsin 53187-1607
Phone: 262-547-7721 Fax: 262-547-1103
E-mail: walwisps@sewme.org
Website: www.sewrpo.org/walwjńsp

#### WRITTEN COMMENT

#### PUBLIC MEETING/HEARING

### THE PRELIMINARY RECOMMENDED YEAR 2035 WALWORTH COUNTY JURISDICTIONAL HIGHWAY SYSTEM PLAN

Thursday, March 25, 2010 Auditorium Elkhorn Area High School Elkhorn, Wisconsin

Affiliation

Cheryl Woodky

Mailing Address: 200/210001101 Rd FOST TROU WI 53120

I am IN FAVOR of extending US Highway 12 (the Red Line Route) to a two traffic lane road from its terminus north of Elkhorn - bypassing Lauderdale Lakes -- to connect with the existing two traffic lane bypass south of Whitewater. I OPPOSE the alternative of widening the existing route of US Highway 12 from two to four traffic lanes between the terminus of US Highway 12 north of Elkhorn to just north of Highway A.

Add sheets as needed and leave at the registration table or give to a SEWRPC staff member or send following the meeting to the Southeastern Wisconsin Regional Planning Commission.

Southeastern Wisconstin Regional Planning Commission
W239 N1812 Rockwood Drive
P.O. Box 1607
Waukesha, Wisconsin 33187-1607
Phone: 262-547-6721 Fex: 262-547-1103
B-mail: walwihgn@swymc.org
Website: www.sawrpc.org/walwjhsp

APR-16-2010 12:09 MOGILI

815 568 6860 P.01/01

#150644 v1 - Walw Co JHSP Written C

#### WRITTEN COMMENT

#### PUBLIC MEETING/HEARING

### THE PRELIMINARY RECOMMENDED YEAR 2835 WALWORTH COUNTY JURISDICTIONAL HIGHWAY SYSTEM PLAN

Thursday, March 25, 2010 Auditorium Elkhorn Area High School Elkhorn, Wisconsin

Steven Fegen

Affiliation:

Home OWNER-Lauderdale Lakes

Mailing Address: 504 N. Harvard Ave Arlington Heights, IL 60005

Comment:

I am IN FAVOR of extending US Highway 12 (the Red Line Route) to a two traffic lane road from its terminus north of Elkhorn - bypassing Lauderdale Lakes -- to sect with the existing two traffic lane bypass south of Whitewater. I OPPOSE the alternative of widening the existing route of US Highway 12 from ... two to four traffic lanes between the terminus of US Highway 12 north of Elkhorn to just north of Highway A.

Add sheets as needed and leave at the registration table or give to a SEWRPC staff member or send for the meeting to the Southeastern Wiscowsin Regional Planning Commission.

ern Wisconsin Regional Planning Comm W239 N1812 Rockwood Drive P.O. Box 1607 Waukesha, Wisconsin 53187-1607 one: 262-547-6721 Pas: 262-547-1103 E-mail: walthisto@sewep.com Website: www.sewrpc.org/walwjinsp

04/16/2010 11:13 6308710570

#150644 v1 - Walw Co JHSP Written Comment Form

#### WRITTEN COMMENT

#### PUBLIC MEETING/HEARING

THE PRELIMINARY RECOMMENDED YEAR 2035 WALWORTH COUNTY JURISDICTIONAL HIGHWAY SYSTEM PLAN

Thursday, March 25, 2010 Auditorium Elkhom Area High School Elkhom, Wisconsin

Jane Larsen

owner

Mailing Address: N7904 West share Drive

EKharn, Wi 53121 VOTE NO TO Widen Route 12

instead, please spend the money on the Red Line Route

Jane M Laisen

Add sheets as needed and leave at the registration table or give to a SEWRPC staff member or send following the meeting to the Southeastern Wisconsin Regional Planning Commission.

W259 N1812 Rockwood Drive P.O. Box 1607 Waukesha, Wisconsin 53187-1607 Phone: 262-547-6721 Pax: 262-547-1103 B-mall: watwihsp@sewrpc.org Website: www.sewrpc.org/walwihsp

Apr 16 2010 1:16PM AUTUMN HOMES

815 230 2908

p. 1

#### WRITTEN COMMENT

#### PUBLIC MEETING/HEARING

THE PRELIMINARY RECOMMENDED YEAR 2035 WALWORTH COUNTY JURISDICTIONAL HIGHWAY SYSTEM PLAN

Thursday, March 25, 2010 Auditorium Elkhorn Area High School Elkhorn, Wisconsin Bill & Marla Zenger

Mailing Address: <u>W5279 Laurderdall</u> Dr. EIKhorn WI 53121

We are in Favor of extending Us they is - the Red Line Route-from Elkhorn to Whitewater Which Would by pass Landerdale Lakes

We OPPOSE the alternative of widening the existing route of Huly 12 from two to four lanes between the terminus of US Huly 12 north of Elkhorn to just north of Itighway A

Add sheets as needed and leave at the registration table or give to a SSWRPC staff member of send following the meeting to the Southeastern Wiscorsia Regional Planning Commission.

Southeastern Wisconsin Regional Planning Commission W239 N1812 Rockwood Drive P.O. Box 1670 Waskesha, Wisconsin 53187-1607 Waskesha, Wisconsin 53187-1607 Phone: 262-547-701 Fast 202-547-1103 E-mail system/sing/discovers.org Website: www.curep.org/wisty/insp

#### WRITTEN COMMENT

#### PUBLIC MEETING/HEARING

### THE PRELIMINARY RECOMMENDED YEAR 2035 WALWORTH COUNTY JURISDICTIONAL HIGHWAY SYSTEM PLAN

Thursday, March 25, 2010 Auditorium Elkhorn Area High School Elkhorn, Wisconsin

| Name: TIM LOFTUS  |
|---|
| Affiliation: ResideNf   |
| Mailing Address: PO Box 823   |
| Elkhorn WI.  53124  |
| •   |
| I feel that the STATE of WI. is   |
| NOT listening These two meetings  |
| were pools Attended because there   |
| was limited public Notice. Please of  |
| the right thing and extend Huy 17   |
| direct to WhitewATER DO NOT Wider   |
| Hay 12/67. That's just plain WIDNS  |
| The too many homes the resear   |
| It would become a terrible safety   |
| I save I can + believe that we  |
| are Still talking about this - WOSA +   |
| the organd plan daisped + developed in  |
| the 1460's 7 Enough alread + 11   |
|   |
| Add sheets as needed and leave at the registration table or give to a SEWRPC staff member or send following the meeting to the Southeastern Wisconsin Regional Planning Commission. |
| Southeastern Wisconsin Regional Planning Commission   |
| Southeastern Wisconsin Regional Planning Commission W239 N1812 Rockwood Drive P.O. Box 1607   |
| Waukesha, Wisconsin 53187-1607  |
| Phone: 262-547-6721 Fax: 262-547-1103   |

#150644 v1 - Walw Co JHSP Written Comment For

APR 1 6 2010

WRITTEN COMMENT

#### PUBLIC MEETING/HEARING

### THE PRELIMINARY RECOMMENDED YEAR 2035 WALWORTH COUNTY JURISDICTIONAL HIGHWAY SYSTEM PLAN

E-mail: walwjhsp@sewrpc.org Website: www.sewrpc.org/walwjhsp

Thursday, March 25, 2010 Auditorium Elkhorn Area High School Elkhorn, Wisconsin BEHRENS

Mailing Address: W4947 OAKWOON Dr EAST TROY, WI 53120

Comment:

Affiliation

I am IN FAVOR of extending US Highway 12 (the Red Line Route) to a two traffic lane road from its terminus north of Elkhorn - bypassing Lauderdale Lakes -- to connect with the existing two traffic lane bypass south of Whitewater. I OPPOSE the alternative of widening the existing route of US Highway 12 from two to four traffic lanes between the terminus of US Highway 12 north of Elkhorn to just north of Highway A.

Add sheets as needed and leave at the registration table or give to a SEWRPC staff member or send following the meeting to the Southeastern Wisconsin Regional Planning Commission.

Southeastern Wisconsin Regional Planning Commission eastern Wisconsin Regional Planning Comn
W239 N1812 Rockwood Drive
P.O. Box 1607
Waukesha, Wisconsin 53187-1607
Waukesha, Wisconsin 53187-1617
Phone: 262-547-1721
E-mail: walwijhsp@swmpc.org
Website: www.sewrpc.org/walwijhsp

#150644 v1 - Walw Co JHSP Written Comment Form

SENT BY: ;

#### WRITTEN COMMENT

#### PUBLIC MEETING/HEARING

### THE PRELIMINARY RECOMMENDED YEAR 2035 WALWORTH COUNTY JURISDICTIONAL HIGHWAY SYSTEM PLAN

Thursday, March 25, 2010 Auditorium Elkhorn Area High School Elkhorn, Wisconsin ECEIVE DYKDALO APR 1 6 2010 Affiliation: RPC Mailing Address: WS702 NORTH DR ECKHORN WI 53/21 Comment: 1 am IN FAVOR of extending US Highway 12 (the Red Line Route) to a two traffic lane road from its terminus north of Elkhorn - bypassing Lauderdale Lakes -- to connect with the existing two traffic lane bypass south of Whitewater. I OPPOSE the alternative of widening the existing route of US Highway 12 from two to four traffic lanes between the terminus of US Highway 12 north of Elkhorn to just north of Highway A. from a long range planning hes always + still most Schill , , , cat the registration table or give to a SEWRPC staff member or send following the.

eastern Wisconsin Regional Planning Comn W239 N1812 Rockwood Drive P.O. Box 1607 Wautesha, Wisconsin 53187-[607 Phone: 262-547-6721 Fax: 262-547-1103 E-mail: walvijhsp@ewmc.org Website: www.sewrpc.org/walwjhsp

APR-16-2010 16:26

WELLS FARGO ADVISORS

P.01/01

#150644 v1 - Walw Co JHSP Written Comment Form

#### WRITTEN COMMENT

#### PUBLIC MEETING/HEARING

### THE PRELIMINARY RECOMMENDED YEAR 2035 WALWORTH COUNTY JURISDICTIONAL HIGHWAY SYSTEM PLAN

Thursday, March 25, 2010 Auditorium Elkhorn Area High School Elkhorn, Wisconsin PAY Proporty amon

Mailing Address: 17/76 LAKE HELD AND SUKHORN, M 53121

| C | 0 | mı | nc | nt: |
|---|---|----|----|-----|
|   |   |    |    |     |
|   |   |    |    |     |

| 1 | am IN FAVOR of extending US Highway 12 (the Red Line Route) to a two traffic        |
|---|---|
| 1 | ane road from its terminus north of Elkhorn - bypassing Lauderdale Lakes to         |
|   | connect with the existing two traffic lane bypass south of Whitewater.              |
| ) | OPPOSE the alternative of widening the existing route of US Highway 12 from         |
| t | two to four traffic Janes between the terminus of US Highway 12 north of Elkhorn to |
| j | just north of Highway A.  |
|   |   |

Add sheets as needed and leave at the registration table or give to a SEWRPC staff member or send following the meeting to the Southeastern Wisconsin Regional Planning Commission.

sstern Wisconsin Regional Planning Com W239 N1812 Rockwood Drive P.O. Box 1607 Waukeshs, Wisconsin 53187-1607 Phone: 262-547-6721 Fax: 262-547-1103 B-nail: "wulyinsp@ewproc.org Website: www.sewrpo.org/walwjhsp

#### WRITTEN COMMENT

#### PUBLIC MEETING/HEARING

### THE PRELIMINARY RECOMMENDED YEAR 2035 WALWORTH COUNTY JURISDICTIONAL HIGHWAY SYSTEM PLAN Thursday, March 25, 2010

Auditorium
Elkhorn Area High School
Elkhorn, Wisconsin

ALUIN R. KLANCHIIC Honesowner in Area Affiliation W5258 Plantation RD. Elkhonu WI 53/2/

| lane road from its terminus north of Elkhorn – hypassing Lauderdale Lakes – to connect with the existing two traffic lane bypass south of Whitewater.  I OPPOSE the alternative of widening the existing route of US Highway 12 from two to four traffic lanes between the terminus of US Highway 12 north of Elkhorn to just north of Highway A. |   | I am IN FAVOR of extending US Highway 12 (the Red Line Route) to a two traffic      |
|---|---|---|
| I OPPOSE the alternative of widening the existing route of US Highway 12 from two to four traffic lanes between the terminas of US Highway 12 north of Elkhorn to   | _ | lane road from its terminus north of Elkhorn - hypassing Lauderdale Lakes to        |
| two to four traffic lanes between the terminus of US Highway 12 north of Elkhorn to   |   | connect with the existing two traffic lane bypass south of Whitewater.              |
|   | _ | I OPPOSE the alternative of widening the existing route of US Highway 12 from       |
| just north of Highway A.  |   | two to four traffic lanes between the terminus of US Highway 12 north of Elkhorn to |
|   | _ | just north of Highway A.  |

Add sheets as needed and leave at the registration table or give to a SBWRPC staff member or send following the meeting to the Southeastern Wiscousia Regional Planning Commission.

Southeasten: Wisconsin Ragional Planning Comm W239 N1812 Rockwood Drive F.O. Box 1607 Wautesha, Wisconsin 53187-1607 Phone: 262-547-6721 Fex: 262-547-1103 B-mail: <u>walwijsso@eswrpc.org</u> Website: www.sewpc.org/walwjitsp

Hpr 16 10 05:44p Ray P. Seit

#### WRITTEN COMMENT

#### PUBLIC MEETING/HEARING

### THE PRELIMINARY RECOMMENDED YEAR 2035 WALWORTH COUNTY JURISDICTIONAL HIGHWAY SYSTEM PLAN

Thursday, March 25, 2010 Auditorium
Elkhorn Area High School
Elkhorn, Wisconsin David Amann

Home owner Affiliation:

Mailing Address: N 6842 Gilbert 5+

Flkhorn, Wi. 53121

| I am IN FAVOR of extend      | ding US H  | lighway 12   | the Red Line  | Route) to a two tra |
|------------------------------|------------|--------------|---------------|---------------------|
| lane road from its terminu   | s north of | Elkhorn b    | ypassing Lau  | derdale Lakes t     |
| connect with the existing t  | wo traffic | lane bypass  | south of Whit | ewater.             |
| I OPPOSE the alternative     | of wideni  | ng the exist | ng route of U | Highway 12 from     |
| two to four traffic lanes be | tween the  | terminus of  | US Highway    | 12 north of Elkhor  |
| just north of Highway A.     |            |              |               |                     |
| one                          | 1 E.       | Am           | rnn           |                     |

Add sheets as needed and leave at the registration table or give to a SEWRPC staff member or send following the meeting to the Southeastern Wisconsin Regional Planning Commission.

Southeastern Wisconsin Regional Planning Commission
W239 N1812 Rockwood Drive
P.O. Box 1607
Waukesha, Wisconsin 53187-1607
Phone: 262-547-6721 Fax: 262-547-1103
E.mail: wakwishp@kswmpc.org
Website: www.sewrpc.org/walwijhsp

Apr 16 10 09:37p Reid Patterson

#150644 v1 - Walw Co JHSP Written Comment Form

#### WRITTEN COMMENT

#### PUBLIC MEETING/HEARING

### THE PRELIMINARY RECOMMENDED YEAR 2035 WALWORTH COUNTY JURISDICTIONAL HIGHWAY SYSTEM PLAN

Thursday, March 25, 2010
Auditorium
Elikhorn Area High School
Elikhorn, Wisconsin
Reid & Mary Patterson
Homeowner Affiliation: Mailing Address: W5210 Plantation Rd. Elkhorn, WI 53121

| I  | am IN FAVOR of extending US Highway 12 (the Red Line Route) to a two traf-      |
|----|---|
| la | nne road from its terminus north of Elkhorn – bypassing Lauderdale Lakes to     |
| cc | onnect with the existing two traffic lane bypass south of Whitewater.           |
| I  | OPPOSE the alternative of widening the existing route of US Highway 12 from     |
| tv | wo to four traffic lanes between the terminus of US Highway 12 north of Elkhorn |
| ju | ast north of Highway A.   |
| _  |   |
| _  |   |
| -  |   |

Add sheets as needed and leave at the registration table or give to a SEWRPC staff member or send following the meeting to the Southeastern Wisconsin Regional Planning Commission.

Southeastern Wisconsin Rogional Planning Commission W239 N1812 Rockwood Drive P.O. Box 1607
Waukesha, Wisconsin 53187-1607
Phone: 262-547-6721 Fax: 262-547-1103
E-mail: walwhigs.66ewrpc.org
Website: www.sewrpc.org/walwjitsp

Apr 17 10 08:37a Ray P. Seit

p. 1

p. 1

#### WRITTEN COMMENT

#### PUBLIC MEETING/HEARING

### THE PRELIMINARY RECOMMENDED YEAR 2035 WALWORTH COUNTY JURISDICTIONAL HIGHWAY SYSTEM PLAN

Thursday, March 25, 2010 Auditorium Elkhorn Area High School Elkhorn, Wisconsin

Ray Seitz Ray Let Resident Affiliation: Mailing Address: W4984 Dunbar Drice

Elkhorn, WI 53121

| mment:  I am IN FAVOR of extending US Highway 12 (the Red Line Route) to a two traffic                                    | _   |
|---|-----|
| lane road from its terminus north of Elkhorn – bypassing Lauderdale Lakes – to  | _   |
| connect with the existing two traffic lane bypass south of Whitewater.  |     |
| I OPPOSE the alternative of widening the existing route of US Highway 12 from   |     |
| two to four traffic lanes between the terminus of US Highway 12 north of Elkhorn to just north of Highway A. Rus Lef, Rus | _   |
| Please do the right thing and stick with the  | (e  |
| ed line route to extend Huy 12. This plan i   | J m |

Add sheets as needed and leave at the registration table or give to a SEWRPC staff member or send following the meeting to the Southeastern Wisconsin Regional Planning Commission.

Southeastern Wisconsin Regional Planning Commission W239 N1812 Rockwood Drive P.O. Box 1607
Waukesha, Wisconsin 53187-1607
Phone: 262-547-6721 Fax: 262-547-1103
E-mail: walwijnsgleswype,org
Website: www.sewrpc.org/walwijnsp

Affiliation

Comment

Mailing Address:

Ray P. Seit

#### PUBLIC MEETING/HEARING

### THE PRELIMINARY RECOMMENDED YEAR 2035 WALWORTH COUNTY JURISDICTIONAL HIGHWAY SYSTEM PLAN

Thursday, March 25, 2010 Auditorium Eikhorn Area High School Eikhorn, Wisconsin

| Name: + Darrel Crossy   |    |
|---|----|
| Affiliation:  |    |
| Mailing Address: W 5160 County Read A   |    |
| Elkhorn WI. 5312/   |    |
| Comment:  |    |
| I am IN FAVOR of extending US Highway 12 (the Red Line Route) to a two traffic  | _  |
| lane road from its terminus north of Elkhorn - bypassing Lauderdale Lakes - to  | _  |
| connect with the existing two traffic lane bypass south of Whitewater.  |    |
| I OPPOSE the alternative of widening the existing route of US Highway 12 from   |    |
| two to four traffic lanes between the terminus of US Highway 12 north of Elkhorn to   | -  |
| just anoth of Highway A.  |    |
| I also oppose the proposal of installing a Roundabout   | _  |
| at U.S. 12 and County Road A. The bypass route was  | -  |
| established for a reason. The State has already<br>Spect extensive funds on this Dypass route. USE IT   | Ţl |
| Add sheets as seeded and leave at the registration table or give to a SBWRPC staff member or send following the meeting to the Southeastern Wisconsin Regional Planning Commission. |    |

aetern Wisconsin Regional Planning Commission W239 N 1812 Rockwood Drive P.O. Box 1607 Waukesha, Wisconsin 53187-1607 Phone: 202-547-6721 Pax: 262-547-1103 E-mail: waybhsp@@sevp.cog Website: www.sewrpc.org/walwjlisp

04/1//2010 10:08 Apr 16 10 05:41p

Ray P. Seit

CROSBY TRUCKING

PAGE 02

2010-04-17 13:41

Diane Schuchard

just north of Highway A.

#150644 v1 - Walw Co JHSP Written Com

### WRITTEN COMMENT

#### PUBLIC MEETING/HEARING

Add sheets as needed and leave at the registration table or give to a SEWRPC staff member or send following the meeting to the Southeastern Wisconsin Regional Planning Commission.

Southeastern Wisconsin Regional Planning Commission
W239 N1812 Rockwood Drive
P.O. Box 1607
Wauksaha, Wisconsin 53187-1607
Phone: 262-547-6721 Fax: 262-547-1103
P.D. Continuation of the E-mail: walwjhsp@sewrpc.org Website: www.sewrpc.org/walwjhsp

WRITTEN COMMENT

PUBLIC MEETING/HEARING THE PRELIMINARY RECOMMENDED YEAR 2035 WALWORTH COUNTY JURISDICTIONAL HIGHWAY SYSTEM PLAN

> Thursday, March 25, 2010 Auditorium Elkhorn Area High School Elkhorn, Wisconsin

I am IN FAVOR of extending US Highway 12 (the Red Line Route) to a two traffic lane road from its terminus north of Elkhorn - bypassing Lauderdale Lakes -- to connect with the existing two traffic lane bypass south of Whitewater I OPPOSE the alternative of widening the existing route of US Highway 12 from o to four traffic lanes between the terminus of US Highway 12 north of Elkhorn to

Pamela J. Rawles

W5461 acorn Way

Elkhorn

### THE PRELIMINARY RECOMMENDED YEAR 2035 WALWORTH COUNTY JURISDICTIONAL HIGHWAY SYSTEM PLAN

Thursday, March 25, 2010 Auditorium Elkhorn Area High School Elkhorn, Wisconsin

Diane & John Schuehardt

Affiliation:

resident - La Grange Township

Mailing Address: N7628 County Road H ELKHORN, WI 53/21

V I am IN FAVOR of extending US Highway 12 (the Red Line Route) to a two traffic lane road from its terminus north of Elkhorn - bypassing Lauderdale Lakes -- to

connect with the existing two traffic lane bypass south of Whitewater.

I OPPOSE the alternative of widening the existing route of US Highway 12 from

two to four traffic lanes between the terminus of US Highway 12 north of Elkhorn to

Deane of Schuckertet

just north of Highway A.

Add sheets as needed and leave at the registration table or give to a SEWRPC staff member or send following the meeting to the Southeastern Wisconsin Regional Planning Commission.

Southeastern Wisconsin Regional Planning Commission W239 N1812 Rockwood Drive P.O. Box 1607
Waukesha, Wisconsin \$3187.1607
Phone: 262-547-6721 Fex: 262-547-1103
E-mail: walwipfsgewerpc.org
Website: www.sewrpc.org/walwjhsp

WRITTEN COMMENT

PUBLIC MEETING/HEARING

THE PRELIMINARY RECOMMENDED YEAR 2035 WALWORTH COUNTY JURISDICTIONAL HIGHWAY SYSTEM PLAN

Thursday, March 25, 2010 Auditorium Eikhorn Area High School Elkhorn, Wisconsin

Kim Crosby

A ffiliation

W5160 County Road A Elkhorn, W1 53/21 Mailing Address:

I am IN FAVOR of extending US Highway 12 (the Red Line Route) to a two traffic lane road from its terminus north of Bikhorn - bypassing Lauderdale Lakes -- to connect with the existing two traffic lane bypass south of Whitewater.

I OPPOSE the alternative of widening the existing route of US Highway 12 from two to four traffic lanes between the terminus of US Highway 12 porth of Elkhorn to just north of Highway A.

Add sheets as needed and leave at the registration table or give to a SEWRPC staff member or send following the meeting to the Southeastern Wisconsin Regional Planning Commission.

Southeastern Wisconsin Regional Planning Commission W239 N1812 Rockwood Drive P.O. Box 1607
Waukesha, Wisconsin 53187-1607
Phone: 262-547-6721 Fax: 262-547-1103
E-mail: walwijhs@ewync.org
Wobsite: www.sewrpc.org/walwijhsp

Apr 17 10 03:20p

Frederick & Pamela Rawles

p.1

#150544 v1 - Walse Co JHSP Written Comment For

## WRITTEN COMMENT PUBLIC MEETING/HEARING

Jarel 7-10

## THE PRELIMINARY RECOMMENDED YEAR 2035 WALWORTH COUNTY JURISDICTIONAL HIGHWAY SYSTEM PLAN

Thursday, March 25, 2010
Auditorium
Elkhorn Aven High School
Elkhorn Wisconsin
Name: Acture Acture
Affiliation:
Mailing Address: W54/a/ Acorn Way

| ne road from its terminus north of Elkhorn — bypassing Lauderdale Lakes — to<br>nnect with the existing two traffic lane bypass south of Whitewater.<br>DPPOSE the alternative of widening the existing route of US Highway 12 from<br>to to four traffic lanes between the terminus of US Highway 12 north of Elkhorn<br>at north of Highway A. | I an | n IN FAVOR of extending US Highway 12 (the Red Line Route) to a two traf     |
|--|------|--|
| OPPOSE the alternative of widening the existing route of US Highway 12 from to four traffic lanes between the terminus of US Highway 12 north of Elkhorn   | lane | road from its terminus north of Elkhorn – bypassing Lauderdale Lakes to      |
| to four traffic lanes between the terminus of US Highway 12 north of Elkhorn   | con  | nect with the existing two traffic lane bypass south of Whitewater.          |
| to to four traffic lanes between the terminus of US Highway 12 north of Elkhorn st north of Highway A.   | 10   | PPOSE the alternative of widening the existing route of US Highway 12 from   |
| st north of Highway A.   | two  | to four traffic lanes between the terminus of US Highway 12 north of Elkhorn |
|  | just | north of Highway A.  |

Add sheets as needed and leave at the registration table or give to a SEWRPC staff member or send following the meeting to the Southeastern Wisconsin Regional Planning Commission.

Southeastern Wisconsin Regional Planning Commission W239 N1812 Rockwood Drive P.O. Box 1607
Waukesha, Wisconsin 53187-1607
Phone: 262-547-6721 Faz 262-547-1103
E-mail: walwijse@swyne.org
Website: www.sewrpe.org/walwijhsp

#150644 v1 - Walw Co JHSP Written Comment Form

# APR 19 2010

### PUBLIC MEETING/HEARING

THE PRELIMINARY RECOMMENDED YEAR 2035 WALWORTH COUNTY
JURISDICTIONAL HIGHWAY SYSTEM PLAN

WRITTEN COMMENT

|                  |         | Thursday, March 25, 2010<br>Auditorium<br>Elkhorn Area High School<br>Elkhorn, Wisconsin |
|------------------|---------|--|
| Name:            | 576V6   | SMITH  |
| Affiliation:     |         |  |
| Mailing Address: | N 8198  | Hwy 12   |
|                  | ELYHORN | WI 53/21   |

| Comment: |  |   |
|----------|--|---|
| 1        | I am IN FAVOR of extending US Highway 12 (the Red Line Route) to a two traffic       | _ |
| 7        | lane road from its terminus north of Elkhorn – bypassing Lauderdale Lakes to         | _ |
|          | connect with the existing two traffic lane bypass south of Whitewater.               | _ |
| 7        | I <b>OPPOSE</b> the alternative of widening the existing route of US Highway 12 from | _ |
|          | two to four traffic lanes between the terminus of US Highway 12 north of Elkhorn to  | _ |
|          | just north of Highway A.   | _ |
| f        | I WILL LOSE MY HOUSE WITH A FOUR LANG ROAD   | _ |
|          |  |   |

Add sheets as needed and leave at the registration table or give to a SEWRPC staff member or send following the meeting to the Southeastern Wisconsin Regional Planning Commission.

Southeastern Wisconsin Regional Planning Commission W239 N1812 Rockwood Drive P.O. Box 1607
P.O. Box 1607
Waukesha, Wisconsin 53187-1607
Phone: 262-547-6721 Fax: 262-547-1103
E-mail: walvihysofigsewrpc.org
Website: www.sewrpc.org/walwijhsp

#### Appendix B-2B

#### WRITTEN COMMENTS RECEIVED VIA ELECTRONIC MAIL AND THROUGH THE STUDY WEBSITE

#### Hoel, Ryan W.

From: Sent: website@sewrpc.org Monday, March 22, 2010 3:36 PM

Walworth County Jurisdictional Highway System Plan comment form Subject:

Requestbriefing: FirstName1: Janet LastName1: Abell Email:

Organization1:

MailingAddress1: P O Box 743 Elkhorn Citv1: State1: Zipcode1:

I truly think there needs to be a new study on how many businesses, homes, and people will need to uprooted on the existing Highway 12 to 4-lane expansion plan. The study you are comments:

going by doesn't even come close to the correct numbers.

#### Hoel, Ryan W.

website@sewrpc.org Tuesday, March 23, 2010 9:45 AM

walwjhsp Walworth County Jurisdictional Highway System Plan comment form

Requestbriefing: 0 FirstName1: Cynthia LastName1: Balestrieri

Email:

Organization1: Red Line Route Supporters

MailingAddress1: PO Box 860 City1: Elkhorn State1: WI 53121-0860 Zipcode1:

phone: comments:

My husband and I will be out of town and unable to make the meeting on Thursday, March 25. We are vehemently opposed to the four-lane idea through Lauderdale Lakes. Best regards, Kenneth and Cynthia Balestrieri N7542 Cardinal Drive Elkhorn, WI

#### Hoel, Ryan W

Peter Van Kampen [vankampen.peter8@gmail.com] Tuesdav, March 23, 2010 11:15 AM From Sent:

walwinsp Sylvia Baker; Cindy Balestrieri Attn Ken Yunker Letter to Yunker.doc Subject: Attachments:

Dear sir please read the attached before the March 25 mtg

Thank you

neter

Kenneth R Yunker, Executive Director SEWRPC

Email: walwjhsp@sewrpc

I am Peter Van Kampen a resident of LaGrange living just off Hwy 12. I have been working with the active group during this past year in promoting the RED LINE ROUTE

At the last meeting in November we were told there would be a December meeting with a town hall forum and given details on how that meeting would be managed, then nothing until now. When plans are made then changed without notice to the public, the public is inclined to believe that things a happening without the knowledge of the public. A one line item on the "Meetings Page" could have let us know the current status.

I have read the March 2010 Newsletter and would like to comment since I am not able to attend the meeting on March 25.

1. Again SEWRPC is stating that "one of the function improvement issues.... was the improvement

- and widening of the existing route of USH 12 between Elkhorn and Whitewater". Our question is what does it take to get that issue stopped once and for all. The thousands people most affected by widening USH 12 are by a huge majority dead set against it. The vast majority of the long haul truckers if they could be identified and asked would be dead set against it. And 100% of the people who in the future find themselves in accidents on this alternative to the RED LINE ROUTE are against it. So why is it still and issue?
- Spending money to widen even part of the existing USH 12 could be the same money spent on getting started on the RED LINE ROUTE. To spend money on the existing simply creates more leverage to spend more on this alternative instead of the RED LINE ROUTE. No new money should be spent on USH 12 other than to maintain it. Spend the new money on the RED LINE ROUTE.
- Why does the Newsletter continue to show a cost comparison (Table 1) of the widening USH 12 and the RED LINE ROUTE when none of the environmental studies have been done and the associated costs added into the study? It is not apples to apples until all the components are included. Our Group would like to see the detail of this study and have a face to face discussion with those who provided it to see firsthand how it was assembled. We are prepared to meet at your convenience.
- What is the cost to the people involved and to the State with 50% more crashes as stated in the Newsletter. That is an historical average. In this situation, given the huge difference in population along the two routes; a reasonable person could conclude that the percentage of crashes along a widened USH 12 would be much higher than average.

In summary I am somewhat dismayed at the situation we see before us. We are talking about two alternatives. One that the overwhelming majority of the people affected are against. One that will cause a minimum of 50% more crashes. One that clearly will disrupt thousands of people's lives on a daily basis. Yet SEWPRC and some persons in Walworth County continue to treat this USH 12 widening as a serious alternative. Just who is it keeping this other alternative alive. The discussion at this point should be how to spend the money available to move the RED LINE ROUTE forward

The sooner we do the sooner there will be a new highway taking much of the heavy traffic off USH 12 and negating the need to spend money on it. Looking back on the history of the RED LINE ROUTE plan one can clearly see it has suffered from one problem, indecisiveness. In the 1960's farmers were told of losing their property to a new highway. Ever since then people of Sugar Creek and LaGrange have been in limbo on just what is going to happen here. It's time to make a decision and get on with the first steps of building the RED LINE ROUTE.

Respectfully.

Peter Van Kamper W5207 Lauderdale Dr cc. Sylvia Baker, Cindy Balestrieri

#### Hoel, Ryan W

website@sewrpc.org Wednesday, March 24, 2010 5:16 PM walwijhsp Walworth County Jurisdictional Highway System Plan comment form To: Subject:

Requestbriefing: FirstName1: Richard LastName1: Email:

Organization1: Pebble Beach Homeowners Assoc

MailingAddress1: 960 Carswell ave Citv1: Elk Grove Village State1: Illinois Zipcode1: 60007

phone:

My comment is in regards to the widening of Hwy Rt 12 between Elkhorn and Whitewater. The devastation to the businesses and landowners along this route would be unbearable. Property owners in the Pebble Beach subdivision would stand to lose thousands of dollars in property value. I am a board member of The above homeowners association. We are here

to protect our open space and environment. The only logical and cost effective way to plan

this roadway and that is to extend the existiing highway

Dan Sable [dansabledan@gmail.com] Thursday, March 25, 2010 2:43 PM From: Sent:

walwjhsp Hwy 12 planning

I don't know if I'll be able to attend the Public Informational meeting and hearing on th Malworth County Jurisdictional highway system plan but am very concerned about the Potent Adjustment of the environmentally sensitive area south east of Whitewater around Bluff

It is my understanding that about 40 years ago there was a stoppage in Highway 12 planning because this sensitive area was brought to the attention of the public.

 ${\rm I}$  hope the planning commission will consider to bypass this unique area. It is indeed a rare environment worth consideration and saving.

Can you keep me informed as to the decision of the commission?

Thank you.

Dan Sable. Professor Emeritus. UW-Whitewater.

#### Hoel, Ryan W.

From: Sent: website@sewrpc.org Saturday, March 27, 2010 8:35 AM

To: Subject:

walwjhsp Walworth County Jurisdictional Highway System Plan comment form

 $\textbf{Requestbriefing:} \quad 0$ FirstName1: Jerry LastName1: Daily Email:

Organization1:

MailingAddress1: N7733 Laura ln Elkhorn City1: State1: WI Zipcode1: 53121 phone:

I am in favor of the new red line extension of Hwy 12. I believe the widening of the existing hwy 12 would hurt the existing structures and increase the potential for accidents. The existing curvy hwy 12 is dangerous enough with the existing traffic, Jerry Daily N7733 comments:

Laura Ln Elkhorn

#### Hoel, Ryan W.

DOROTHY MAAG [d.maag@att.net] Sunday, March 28, 2010 11:06 AM walwjhsp RT 12 From: Sent: To: Subject:

We are against the widening of Rt 12, it is never that busy. Dorothy Maag Lauderdale Shores Condo 31 Fisher drive

Elkhorn Wi

#### Hoel, Ryan W

From: Sent: T Ganfield [tganfield@idcnet.com] Sunday, March 28, 2010 8:05 PM

walwijhsp comments, Walworth County Jurisdictional Highway System Plan

To minimize impacts to the Kettle Moraine State Forest and Bluff Creek State Natural Area from the new US12 Freeway, the plan should also consider an alternative to use the existing alignment through the State Forest by widening the roadway or other methods along the existing alignment to accommodate expected traffic volumes. New crossings through the State Forest will adversely impact the fore and flauna of the area. Buff Creek and Buff Creek Fen are especially sensitive to changes in water quality and quantity. including changes in salt content to surface and ground waters

T Ganfield

#### Hoel, Ryan W.

From: Sent: To: Subject: Lois & Conley Stewart [stewloco@yahoo.com] Monday, March 29, 2010 7:59 AM walwjhsp Widening of Route 12

Dear Planning Commission

I am the Lauderdale Lakes Improvement Association director for Lauderdale Shores Condominium Association

The Condo Association is against the widening of Route 12 and requests that you continue with your original plan for the highway.

Thank you for your kind attention to this matter.

Lois Elaine Stewart PO Box 618 Elkhorn WI 53121-0618

#### Hoel, Ryan W.

From:

Deb ODonnell [daodonnell@gmail.com] Monday, March 29, 2010 8:40 AM walwjhsp Rick ICE Widening Route 12

I am against the plan to widen Route 12. Right now the trucks seem like they are in my back yard when they go past my house at 55+ mile per hour. I am afraid for my dog and my grandchildren in the yard. If there was any accident or sudden change in direction the truck and parts could come flying off into my yard, house and it

Please continue with the plan to widen County A as planned. This would relieve traffic from Route 12 and away from my house.

Deborah ODonnell Pebble Beach Homeowners Association W5210 Meadow Ln

Elkhorn, WI 53121

#### Hoel, Ryan W.

Tom Short [t.short@hypneumat.com] Monday, March 29, 2010 9:41 AM walwijhsp Hwy 12 Expansion plans Tom Short (E-mail).vcf

From: Sent: To: Subject: Attachm

Dear Sir

As a resident of Town of LaGrange for 8 years on a full time basis and part time for over 35 years, I urge the commission to begin the 'Red Line' expansion of Hwy 12 from Elkhorn to Whitewater as soon as possible. I do not agree with the plot widen the current roadway of Hwy 12, as it would continue to increase traffic problems and disrupt established business on that route

Thank you for the opportunity to comment

Regards, Tom Short, President Hypneumat Inc./Commander/Snow 5900 West Franklin Drive Franklin, Wi 53132-9178

#### Hoel, Ryan W.

website@sewrpc.org Monday, March 29, 2010 9:51 AM

walwjhsp Walworth County Jurisdictional Highway System Plan comment form

Requestbriefing: FirstName1: Thomas LastName1: Short Email: Organization1:

MailingAddress1: W4943 Oakwood Drive

Citv1: East Trov State1: Wi Zipcode1: 53120

phone:

I urge the continuation of Hwy 12 along "the red line" as soon as possible. I do not agree

with the plan to widen the current Hwy 12 roadway as it would encourage increased traffic and distrupt established business along the route.

#### Hoel, Ryan W.

website@sewrpc.org Monday, March 29, 2010 9:58 AM From: Sent: To: Subject:

walwjhsp Walworth County Jurisdictional Highway System Plan comment form

Requestbriefing: FirstName1: Christi LastName1: Adams Email: Organization1:

MailingAddress1: 232 W. Bryant Avene

City1: Palatine State1: П. 60067 Zipcode1:

phone:

I do not agree with widening of the existing Route 12. Thru Elkhorn Area and the Lauderdale Lakes. We live and just finished building a new home on Court Lane in the Pebblebeach subdivision. The widening of this road will drastically damage the lake area of lauderdale and pleasant lakes, the golf course the homes and vacation homes in the area.

Not to mention change the whole rural landscape that brings so many to enjoy the area. We are against the widening of the current route 12.

#### Hoel. Rvan W.

Organization1:

website@sewrpc.org Monday, March 29, 2010 3:36 PM From Sent:

walwjhsp Walworth County Jurisdictional Highway System Plan comment form Subject:

Requestbriefing: FirstName1: David LastName1: Hanan Email:

MailingAddress1: W5086 Farm Village Lane

City1: Elkhorn WI State1: Zipcode1: 53121

comments:

Table 1A - Comparison of USH 12 alternative vs. original plan Why are you are still

including the original figures provided by Sugar Creek? Why after the several meetings that were held and more accurate information was provided by an overwhelming majority of the attendees, are the original erroneous figures still being included? Obviously I, as were the majority of the attendees highly oppopsed to the USH 12 plan.

#### Hoel, Ryan W.

From Sent: website@sewrpc.org Tuesday, March 30, 2010 6:27 PM

walwjhsp Walworth County Jurisdictional Highway System Plan comment form Subject:

Requestbriefing: FirstName1: Michael LastName1: Barrett Email:

Organization1:

MailingAddress1: N7671 Westshore drive City1: Elkhorn

State1: WI Zipcode1: 53121

phone:

Stick to the original Walworth County Board of Supervisors on April 19, 1973 plan and comments

extend Route 12 as a by-pass to Whitewater. Widening the existing Route 12 will not solve the traffic problem. It will negatively impact homes, lake environment, businesses, and will

only act as a temporary band-aid.

#### Hoel, Ryan W.

From: Robert E. McIndoe Tuesday, March 30, 2010 7:03 PM Sent: walwjhsp SEWRPC MAILINGS Subject:

Today, while at the Spring Prairie Townhall, I picked up a mailing (Preliminary Recommended Jurisdictional Highway System Plan For Walworth County) addressed to "Mr. Roy Lightfield, Supervisor". This is the second mailing so addressed which has been received in the past couple of weeks.

Roy was replaced as a Spring Prairie Supervisor over a year ago by Bev Gamache. I have been the other Spring Prairie Supervisor for several years.

Robert E. McIndo

#### Hoel, Ryan W.

Hoel, Ryan W. Wednesday, March 31, 2010 8:39 AM From: Sent:

Webliesday, Imarch 1, 2010-00-11.

Wallyhap
FW. Letter From Donald L Henderson, Lauderdale Lakes Improvement Association President
LLIA Letter To SEWRPC 30 MARCH 2010 signed doc Subject:

From: Yunker Kenneth R From: Tulker, Nemeuri N.
Sent: Tuesdy, March 30, 2010 3:59 PM
To: Hoel, Ryan W.; Hiebert, Christopher T.
Subject: FW: Letter From Donald L Henderson, Lauderdale Lakes Improvement Association President

From: Donald Henderson Sent: Tuesday, March 30, 2010 3:41 PM To: Yunker, Kenneth R.

Subject: Letter From Donald L Henderson, Lauderdale Lakes Improvement Association President

Mr. Yunker ... Attached is my letter on behalf of the Lauderdale Lakes Improvement Association regarding the recent SEWRPC meeting in Elkhorn, and requests for your Commission's improvement in communications. I have mailed a hard copy today, but want to be sure you and your staff receive our input at the earliest date so a copy is attached to this E mail. Best Regards Donald L Henderson, President Lauderdale Lakes Improvement Association

#### Lauderdale Lakes Improvement Association Donald L Henderson - President

P.O. Box 542 Elkhorn, WI 53121 262 742 4970 H 262.617.4206 C Don-Emily@sbcglobal.net

April 21, 2010

Kenneth R Yunker, Executive Director Southeastern Wisconsin Regional Planning Commission P.O. Box 1607 Waukesha, WI 53187-1607

Dear Mr. Yunker,

I am writing to you regarding the March 25, 2010 public hearing held at the Elkhorn High School. I was unable to attend the meeting because I was out of state. Still as the President of the LLIA that has diligently worked to preserve and improve Lauderdale Lakes for over 100 years, I believe it is important to contact you with some observations.

- 1. The notice of the meeting was published, but buried in the public notices of the Elkhorn Independent Newspaper just a few days before the meeting. I hope that SEWRPC will have the courtesy and time to notify the local Government organizations of upcoming public hearings one month in advance of all future meetings. The Lauderdale Lakes homeowners are part of the Lauderdale Lakes Lake Management District and The Town of LaGrange. Neither were directly notified about the recent
- 2. The timing of the meeting was poor from many property owners perspective. It took place during the spring break for some of the area schools, and in a month when many are taking a quick vacation. It would be much preferable to have this type hearing in May when many more could attend.

- 3. I attempted to find the meeting agenda on the SEWRPC 3. I attempted to find the meeting agenda on the SEWRP.
  website. This was very difficult. As an organization serving the public through local and State Government contracts, I ask that you revise your website to make it more user friendly for the local taxpayer to use. We are effectively paying for your services, and it would be good to be able to see what impacts us on your website.
- 4. I learned from two different Town of LaGrange residents 4. I learned from two different Town of LaGrange residents attending the meeting that about 50 people attended the meeting. Traffic on Highway 12 was discussed, and their was a reaffirmation that the "RED LINE" is the preferred route for a future expressway/freeway. However SEWRPC Staff Seemed to over look the data that had been presented by Town of LaGrange concerned property owner representatives in the fall of 2009. This data clearly showed many more home and businesses effected than SEWRPC listed.
- 5. The Lauderdale Lakes Improvement Association members are 5. Ine Lauderdade Lakes Improvement Association members are very concerned that SEWRPC does not incorporate the input of data that was presented in the fall. Lauderdale Lakes will be negatively impacted and effected by any four lane road construction along the existing Highway 12 route past our Lakes. We would appreciate SEWRPC recognizing and documenting our concerns, and our opposition to the proposed four lane highway.

The Lauderdale Lakes are pristing waters that we want to preserve and share with future generations The LLIA members look forward to your response and how SEWRPC will work more closely with us, The Town of LaGrange, Lauderdale Lakes Lake Management District, and Walworth County in the coming months and vears.

Sincerely

#### Donald L Henderson

Donald L Henderson

Cc Scott Mason, LLLMD Chairman Frank Taylor, Town of LaGrange Chairman Jeff Bluhm, Lutherdale Ministries Exec. Director Gerald Petersen, President, KMLT

#### Hoel, Ryan W.

website@sewrpc.org Wednesday, March 31, 2010 7:17 PM

walwjhsp Walworth County Jurisdictional Highway System Pian comment form Subject:

Requestbriefing: 0 FirstName1: Joe1 LastName1: Email: Organization1: MailingAddress1: City1: Elkhorn

State1: wı Zipcode1: 53121

comments:

The widening of 12/67 is a plan that will have to be done in the nearest future because of all the truck travel coming and going to the Target and Roundys distribution centers on Oconomowoc. With the the Rail Yards In Rochelle recieving a greater Quantity of

containers Hwy12/67 is the easiest way to access Oconomowoc, because of congestions on both 90 and 94. So as the 94 corridor between Delafield and Watertown grows so will the travel on 12/67. Wth hwy 83 down it will only get worse.

#### Hoel, Ryan W.

From: Sent: To:

Subject Attachments:

Daly, Bob [BDaly@thetapecompany.com]
Thursday, April 01, 2010 6:30 PM
walmins
Expanding Route 12 AGAINSTIIIII
TTC\_Log\_fresignatures.gir\_em2b-email-200b.gif; promediabox.gif, email-discs.jiog\_email-brsupp.jpg\_ribbons-inkjets.jpg; emlail-equip.jpg; email-hard-drives.jpg; sonycert.gif

My name is Robert Daly 1 have a summer home on Lauderdale Lakes and have been there since 2000. Why does 12:67 need to be expanded from Elkhorn to Whitewater??????? There is not that much traffic that travels to Whitewater and the other towns North and West of Elkhorn. If you really are planning for the future the plan and money should be used to extend the Highway that ends at 67. Most of the traffic that uses the 12:67 route are trucks and other vehicles that you extent of the Inglinedy called active active and so their brain clauses the ingrand house as the Markov and other whose the form of the Highway at 67 and have no other chain less that sould be get to Madison. Because they are forced of the and there is no their route from this point except 1267. We have friends that have take homes up there and they have asked for the extension of that Highway for years.

lets be smart and extend that Highway to the expressway in Janesville. With Illinois already planning for an extension of Route S3 which was the original plan for Route 12 between IL, and Wisc. Now IL will extend 53 and Wisc will be left with a highway ending at 67. Even if IL does not extend 53 (which they will) this is still a smarter move and a better use of tax obliers. Tax dollars that need to be spert WISECHI III My house in IL is appraised at a much higher value than our rake house and we PAY MORE IN TAXES IN WISC THAN IL. My kids don't go to the schools in Wisc and their School in IL is top in the stately.

This is a bad plan. If this plan goes through it will be time to sell!!



Pro Media CDe & DVD







Recording Media Certified, 2008

#### Hoel, Ryan W

From: Sent: To: Subject

Seth Ricker
Friday, April 02, 2010 9:33 AM
wallylhsp
Long Range Jurisdictional Highway Plan for Highway 12 in Walworth
Elikhorn and Whitewater

I would like to start off by stating that I do not think the meeting was advertised as well as it could have been. If I would have been aware of the meeting I would have gone just as I went to the one last year.

I am a resident along the current Highway 12/67 alignment just north of Hwy A. Although I agree that something needs to be done to handle the ever increasing traffic volume that affects the current highway, I do not agree that abandoning the existing redline plan and widening the current alignment is the way to go about

There are several reasons to choose the redline freeway extension over the widening of the current alignment First, the number of people impacted by the widening is more than the number impacted by the redline expansion. Second, the space constraints along the current alignment make it next to impossible to achieve proper sight lines, turn lanes, and noise reduction elements for proper design and construction. Compromises on these aspects and others that I did not list will leave a sub-par end product that will most likely not be much better than what is currently being used and will detrimentally impact the adjacent residents more so than the current volumes do today. Additionally, with the traffic volumes and traffic patterns trending in the current direction, it will be a matter of time before the widening will have to be upgraded and more likely replaced by the freeway extension anyways. And in the end you can bet that the freeway will be more costly to construct in 30 years than it will in the next 10. Not only that, but by the numbers quoted from your March 25th meeting, there is a chance that the cost of the Freeway extension will be less than the widening of the current alignment.

In closing, I would like to remind you that it was discussed at the meeting last year to leave the redlines in place and recommend moving forward with an environmental impact study for the freeway extension.

I am absolutely against the widening of the current alignment, and feel the majority of the residents in the affected areas are as well.

Seth Ricker N6957 Northwood Drive

Elkhorn, WI 53121

#### Hoel, Ryan W

Sent: To: Saturday, April 03, 2010 3:20 PM

walwjhsp Walworth County Jurisdictional Highway System Plan Subject:

My name is Chad Barrett I live at W5613 Babcock dr Elkhorn WI. I would like to know if my house is one of the 40 houses that would be taken out by the "Red Line".

Thank You

Chad

#### Hoel, Ryan W.

Susan Fisher Monday, April 05, 2010 3:26 PM walwjhsp Highway 12

To: Subject:

To whom it may concern

I would like to state that I am not in favor of widening the existing Route 12 and encourage those who will be making the decision on this matter to consider all of the established homes and business along the current route that would be negatively impacted or destroyed by widening the highway. I trust that you will gather all of the facts, make sure that the information you have is accurate, and do what is right for the greatest number of persons.

Thank you for listening to the people

Susan Fisher

Pebble Beach Drive

#### Hoel, Ryan W

From: Sent: Cheryl Lancaster Tuesday, April 06, 2010 5:13 PM walwjhsp Red Line Extension of Route 12 Subject:

The Red Line Extension of Route 12 connecting Elkhorn to Whitewater is an excellent and safe solution to accommodating the heavy traffic traveling through Wisconsin. We can only see negatives regarding the widening of the aiready existing Route 12 to 4 lanes.

Connecting Whitewater and Eikhorn through the Red Line Extension will bring more business to both towns and will provide a normal and safe 4 lane highway as experienced with the 4 lane section that already connects Lake Geneva and Eikhorn. On and off ramps or more controlled intersections will provide easy and safe access to the Red Line Extension. If the existing Route 12 were to be widered, we cannot imagine the land, time, and money it would take to make access to a 4 lane highway among housing developments along the route to be made safe. We can only foresee the rise in accidents along such a busy 4 lane highway with the population living along the route trying to access this highway. This area is too highly populated to build a highway through. Many, many houses would have to be demolished to make way for the existing Route 12 to be widened to 4 lanes.

We would highly recommend and support the Red Line Extension of 12

Ken and Cheryl Lancaster Resident of Lauderdale Lakes/Pebblebeach Subdivision 5270 Pebblebeach Drive Elkhorn, WI

#### Hoel, Ryan W

website@sewrpc.org Tuesday, April 06, 2010 5:31 PM

walwjhsp Walworth County Jurisdictional Highway System Plan comment form Subject

Requestbriefing: FirstName1: LastName1: CARUSIELLO

Email: Organization1:

MailingAddress1: 220 ROSEDALE CT BLOOMINGDALE Citv1:

ILState1:

Zipcode1: 60108

phone: comments:

We are against the widening of Rt 12 Elkhorn to Whitewater. We have a home Lauderdale Lakes off of Rt 12 and we believe the widening of this highway will have

devestating effects to the homeowners and business' in the area. We are not in favor! Mike and Donna Carusiello

#### Hoel, Rvan W

From Sent:

website@sewrpc.org Tuesday, April 06, 2010 7:17 PM walwinsp Walworth County Jurisdictional Highway System Plan comment form Subject:

Requestbriefing: FirstName1: Nila LastName1: Siok

Email:

Organization1: Pebble Beach Property Owners Assoc

MailingAddress1: 960 Carswell Ave. Citv1. Elk Grove Village State1: IL

Zipcode1:

phone:

I own a lot in Pebble Beach on Lauderdale Lakes. My mother in law has a house in this

subdivision. Her house would probably be gone. Our subdivision will definitely be impacted if Route 12 is widened. As will so many businesses, homes, farms, etc. along this comments:

60007

#### Hoel, Ryan W

Darrel Markham Friday, April 09, 2010 4:33 PM

walwjhsp USH 12, Walworth County 2035 highway plan Subject:

Hello

I am writing to endorse the idea of extending the 4-lane section of USH 12 through Walworth County. my mind if we are truly trying to improve the transportation system in the County, State, etc. this is th only option.

Improving the existing corridor would be a mistake. The existing corridor can still function as a intergal part of the highway system but would be very difficult and/or impractical to improve into a higher capacity roadway.

An extension of the existing 4-lane section of USH 12 is the only sensible solution to the long term increase in traffic that USH 12 will see in the future. (A side note: please don't build it like the Whitewater bypass with stoplights) What is needed is a freeway style highway that can provide travel in a quick and efficient manner through the county.

Another thought - Please build an extension of the 4-lane section (red line) to a point north of CTH A now and eliminate (presumably) the need to expand the current corridor to 4-lanes to a point north of CTH A.

Thank You, Darrel Markham W3497 County Road A Elkhorn, WI 53121

Hotmail: Powerful Free email with security by Microsoft. Get it now.

#### Hoel, Ryan W.

Mary Kerkman Sunday, April 11, 2010 8:46 PM walwjhsp Proposed changes to Hwy. 12 From:

SEWRPC Staff

I am notifying you that I never received notice of the March 25, 2010 meeting that was held at Elkhorn High School regarding the possible Highway 12 expansion. It was reported that notice was given in the Elkhorn newspaper which I do not receive. I do not live in the Elkhorn area. I also never received a newsletter regarding this meeting. Proper notice would require notices sent to homeowners and business owners in the area that could possibly be effected. If people were properly notified, the discussion at the March 25, 2010 would have been very different because more people would have been in attendance.

It is unreasonable for SEWRPC to think that people are to put their businesses and homes on hold for 25 years until "they make up their mind." The four-lane highway plan alternative should be not be a consideration. It makes much more sense to widen the highway than to destroy so many homes, businesses, prime agricultural land and environmentally sensitive land. Also, too many people would be unable to make informed decisions about their property if the four-lane highway plan is held open ended.

I am sure that the Walworth County Zoning and Planning Commission and SEWRPC are interested in protecting the most amount of valuable property possible in Walworth County. Walworth County property interests should receive the highest priority now that SEWRPC knows how much property would be destroyed by extending Highway 12 over 4 lanes instead of widening the current highway.

Several questions should be answered publicly by SEWRPC regarding the Highway 12 project:

- 1. If this 4-lane highway expansion was a high priority for SEWRPC, why were building permits allowed to be sold for subdivisions and businesses in the effected area?
- 2. Who were the investors that benefited from the building permits being sold in the effected area?
- 3. How will homeowners and business owners be reimbursed if people make improvements to their properties through additions, upgrades and remodeling if SEWRPC decides to put the highway through their property?
- 4. Will property owners have the option of selling their businesses and homes now to the State of Wisconsin because permits were sold in an area designated for highway expansion?
- 5. When will the final decision regarding the Highway 12 widening or expansion be made?

I expect a proper notice to be given to me and all other property owners that own property in the area that may be effected by this Highway 12 project. A proper notice should be mailed to all property owners' addresses no later than two weeks prior to any meetings. Proper notice includes a direct mailing, not just notices in a newspaper that someone may not subscribe to or newsletters mailed to some effected people a few days before a meeting.

Fairness, opportunity to be heard, and transparency should be part of this planned project

Thank you for your kind attention to these matters.

Mail all notices to:

Norman and Mary Kerkman 4501 Cranberry Court Burlington, WI 53105 April 11, 2010

The New Busy think 9 to 5 is a cute idea. Combine multiple calendars with Hotmail. Get busy.

#### Hoel, Ryan W.

LuAnn Paczkowski Monday, April 12, 2010 10:06 AM

From: Sent: To: Subject: walwjhsp Hwy 12 extension

I read the article about Hwy 12, and saw you invited comments. We live on Hwy 20, less than a mile from where 12 goes to Whitewater and 67 continues north. My main concern is about safety. Many people now drive like an idiot; speeding, and passing in no passing zones. I am concerned that with more lanes, this will let those drivers think they can still speed and weave in and out of traffic. Combine those who drive like that, with farm machinery moving slow, and school huses

traffic. Combine those who drive like that, with farm machinery moving slow, and school buses making their stops, and the potential for accidents is great. Also, turning onto Hwy 12 now is sometimes a probleme. Add extra lanes of traffic, and there might need to be stop lights added. Have you tried to turn onto Hwy 12 going south from ES coming from the east? My second concern is about the relocation of businesses, especially the LaGrange fire and rescue. It is now in a central location, and needs to stay there. We needed then once, and can't imagine what could have happened without their help. Third, making the extension will eliminate a lot of heavy truck traffic on 12, and hopefully will increase the time between road repairs. Hwy 12 was under construction just a year ago for repairs. Fourth, the costs are pretty much even right now for either the extension or the 4 lane. But if the 4 lane is planned to go for a 20-30 year length of time, will the price remain similar? Can you say for certain that in 10 years, the cost of road construction will not be more? What about the inconvenience for those people who live along Hwy 12. Do you think we want to drive through 20 years of road construction? Put in the extension! Give the idiot drivers a place to go faster, and lessen the worry for farmers moving slow, and parents waiting for their kids to get off the bus. Lessen the concerns of the businesses and people who live along Hwy 12. Purchase everything all at once, and build the extension now and don't drag it out for 30 years. Thank you.

#### Hoel, Ryan W.

From: Sent:

Monday, April 12, 2010 2:26 PM

walwjhsp Rt. 12---Against

My name is Joanne Anderson at w5311 pebble beach Dr. at Lauderdale Lakes Elkhorn Wi. A Member of the Pebble Beach Property Owners Association. I am completely against widening RT.12. Please continue with the original Plan. JMA.

#### Hoel, Ryan W.

From

Mark Curcio Sr. Thursday, April 15, 2010 1:32 PM

walwjhsp widening of Route 12 Subject

My name is Mark Curcio. My address is W5291 Court Lane in the Pebblebeach Association. I would like to voice my opposition to the proposed widening of route 12. Not only would it create increased traffic but mor importantly put many established residences and businesses in harms way. The shorter route would be threw Sugar Creek, saving aprox. 7-8 miles to Whitewater. Respectfully, Dr. Mark F. Curcio D.D.S.

#### Hoel, Ryan W.

From: Thursday, April 15, 2010 1:52 PM

To: Subject: walwjhsp Hwy 12

To whom it may concern:

I attended the meeting at the Elkhorn High School the other day. I feel the Hwy should go the way it originally was planned, however, going around the houses built. I feel to widen Hwy 12 would be a mistake. It would effect to many homes and businesses. Within 1/4 mile of the Hwy12, Hwy ES intersection there are at least 17 business that are less than 50-100 yards from Hwy 12 now. There are also several homes very close to the hwy along this route and it will very much effect their privacy.

To promote more traffic to this area I feel will increase the fatel accidents too. There are a lot of young drivers that drive this route daily

If you have any other questions, please contact me at 262-749-9404.

Jamie Stilling Prairie Tree Landscape Center

P. 262.742.2299

F. 262.742.3494

www.prairie-tree.com jstilling@prairie-tree.com

### PTS Landscaping, Inc. Confidentiality Notice

This message is being sent by PTS Landscaping, Inc. and it is intended exclusively for the individuals and entities to which it is addressed. This communication, including any attachments, may contain information that is privileged or confidential, including information that is protected under the HIPAA privacy rules or that is legally exempt from disclosure. If you are not the named addressee, you are not authorized to read, print, retain, copy, disseminate or act in reliance of this message or any part of it. If you are an unintended recipient, please notify the sender immediately by email and delete all copies of this message. This message is protected by applicable legal privileges and is confidential. Although PTS Landscaping, Inc. and/or its affiliates attempt to prevent the passage of viruses via e-mail and attachments thereto, PTS Landscaping, Inc. does not guarantee that either are virus-free, and accepts no liability for any damage sustained as a result of any such viruses.

Msg sent via Atmail - http://atmail.com/

### Hoel, Ryan W.

Cindy Balestrieri [Cbal@balestrierigroup.com]
Thursday, April 15, 2010 1:38 PM
walwipsp
Highway 12 - SEWRPC March 25, 2010 Public Hearing Comment
Comment - In Response to SEWRPC March 25 2010 Public Hearing pdf Subject: Attachments:

Importance:

Please enter the attached into the record

Any questions or concerns, please do not hesitate to contact me. Thank you

Cynthia K, Balestrieri

Balestrieri Group

PO Box 860 Elkhorn, WI 53121-0860

Ph: 262-743-2800 - Voicemail option 102 Fax: 262-743-2820

Email: cbal@balestrierigroup.com



#### Comment - In Response to March 25, 2010 Public Hearing

I am IN FAVOR of extending US Highway 12 (the Red Line Route) to a two traffic lane road from its terminus north of Elkhorn - bypassing Lauderdale Lakes -- to connect with the existing two traffic lane bypass south of Whitewater.

I OPPOSE the alternative of widening the existing route of US Highway 12 from two to four traffic lanes between the terminus of US Highway 12 north of Elkhorn to just north of Highway

We, by our signatures below, are petitioning the Walworth County Jurisdictional Highway Planning Committee to contact the Wisconsin Department of Transportation to immediately commence developing preliminary plans for the bypass around the west side of the lakes due to the fact that the studies developed by SEWRPC for US Highway 12 show that the existing two-lane section between the terminus of US 12 freeway in the City of Eikhorn and a point north of CTH A has reached near capacity.

| First     | Last              | Organization                           | Email                              | Phone                   |
|-----------|-------------------|--|------------------------------------|-------------------------|
| Alyce     | SMITH             | Property owner                         | Cedarband farm Delkno              | iet 262-742-3580        |
| DOROTHY   | BURWELL           | TOWN OF DELAVAN                        | burwais@genevaonline.              |                         |
| Dennis'   | LOCKHAMIT         | Bis. ELKHORN                           | g g                                | 262 742 245 (           |
| Carol     | wardle            | prop. owner                            | wardledelknet.net                  |                         |
| Dus       | Hardle            | County Supervicer                      | te on                              | 262-581-6355            |
| anette    | Maurina           | prop. awner                            | dmaurina Ceiknet.                  | 1er 202-903-7677        |
| Elizaleth | Suena             | propower                               | dezuke@                            |                         |
| DON       | 14                | 4                                      | elknet.net                         | 262 742 217             |
| Patrick   | Hoffman           | prop owner                             | TOLHD, @IDC. NET                   | 262 742 2200            |
| · JEFF    | BLUHM             | LUTHERDALE                             | execdis@ lutherdalessa             | 262-742-2352            |
| 1 DOUG    | BEHRENS           | PLAKANT LAKE                           | DKBEHRENS @ GNIVKY;                | TELNET 262-1642-3499    |
| 2 Anita   | Bettinger         | Back yord Bikes<br>General Stock       |                                    | net 262-495-86          |
| 3 MIKE    | Kopitan           |  |                                    |                         |
| 4 RICK    | CALLANAY          | LACRAMEENSEM!                          | TIMHARVEL Qyaha                    | EN, IYEZ<br>262-3742387 |
| 5 PATE    | SPAULDING         | GLYC                                   | YPRTRIAKE & KLKW.                  | ST.NYT 262-742-2443     |
| 6 Ty50~   | PAY               | LADDON-LAKS ZODASES                    | Egson and egron. con               |                         |
| 7 Travis  | Showalter         | Lauderlade Lakes Estates               | tashowalter e vahou co-            | 262-7/6-9520            |
| 8 John    | Anderson          | Ye Olde Manor House<br>Bed + Breckfast | و لاه دو من و الم هروي م سعدًا، در | 04 (242)742-2450        |
| · MEL     | HELMS             | SUSPOREEN C.C.                         | Hnelhelms@ADLC                     | on 262-215-4386         |
| o Weet    | GUIDARELLI        | LAKECOUNTRY WARCET                     | warperet Dlake country             |                         |
| <u> </u>  |                   |  |                                    |                         |
| 2 Nancy   | Spaulding         | LLyc                                   | 4 Peterake @ EIKINE                | t.not 262-742-2443      |
| B Ernie   | Spaulding<br>Pyle | Property Owner Subdivi                 | Dyle Del Knet net                  | 262-742-2449            |
| u Sylvia  | Baker             | propertyowner                          | pshakerph@cikner                   | 262-742-3205            |
| ( \ \     |                   | 1                                      | Ne                                 | ŕ                       |

| 25 | anay | <u>Lalestrieri</u> | busines & Property Owner -<br>Logarty Owner | chala balestriergnup u                  | m 262-742-4223 |
|----|------|--------------------|---|---|----------------|
| 26 | Ton  | Belestu            | broundy Owanie                              | TMB@ ELKNET. NET                        | 262-742 -3663  |
| 27 |      |                    | . ,   |   |                |
| 28 |      |                    |   |   |                |
| 29 |      |                    |   |   |                |
| 30 |      |                    |   |   |                |
| 31 |      |                    |   |   |                |
| 32 |      |                    |   |   |                |
| 33 |      |                    |   |   |                |
| 34 |      |                    |   |   |                |
| 35 |      |                    |   |   |                |
| 36 |      |                    |   |   |                |
| 37 |      |                    |   |   |                |
| 38 |      |                    |   |   |                |
| 39 |      |                    |   |   |                |
| 40 |      |                    |   |   |                |
| 41 |      |                    |   |   |                |
| 42 |      |                    |   |   |                |
| 43 |      |                    |   |   |                |
| 44 |      |                    |   |   |                |
| 45 |      |                    |   |   |                |
| 46 |      |                    |   |   |                |
|    |      |                    |   |   |                |
| 48 |      |                    |   |   |                |
| 49 |      |                    |   | *************************************** |                |

#### Hoel, Ryan W.

From: Sent: To: Subject:

Friday, April 16, 2010 7:41 AM

RED LINE

We need to abandon all thoughts of spending any money on HWY 12 and begin spending money on the RED LINE ROUTE only. Once the heavy traffic is moved off 12 there will be no need to do anything major to it. The vast majority of people affected by HWY 12 are in favor of the RED LINE ROUTE, so why is SEWRPC acting as if they are wanting input when in fact they KNOW what the majority feels about it. IS THERE ANOTHER AGENA we don't know about?????

It is time to stop talking and do something. This has been talked to death and the answer is now and will be the SAME. The majority of people who at risk of injury do not want Hwy 12 widened. We want the RED LINE ROUTE.

Peter Van Kampen W5207 Lauderdale DR 742 2567

#### Hoel, Ryan W.

From: Sent:

Barry Lutz Friday, April 16, 2010 8:23 AM

walwjhsp Red Line Subject:

We do not want to see Hwy. 12 widened and instead spend the money on the Red Line Route.

Barry Lutz

#### Hoel, Ryan W.

From: Sent: To: Bud Vance Friday, April 16, 2010 8:52 AM walwjhsp Route 12 Hwy plan Subject:

Dear Sir

Due to the impact to the property along the present Hwy 12 . I feel the correct action to be taken is to start the construction of the Red Line Route instead of waiting which will inflate the cost even more and by having the red line route it will relieve the traffic on the present route 12 and have overall the least impact to the community

Bud Vance

Past President, Lauderdale Lakes Improvement Association.

#### Hoel, Ryan W.

From:

Friday, April 16, 2010 8:58 AM walwjhsp; pvk@elknet.net Re: Fwd: Highway 12 Red Line Route Promoters

As landowners on Lauderdale Lakes, we strongly oppose the widening of route 12, ad strong support the RED LINE ROUTE. Mindening of rt 12 will further decrease land values, increase congestion and noise, and affect the safety of the lake residents. Lower land values, which have already dropped with the recession, will eventually affect your schools and local communities. PLEASE, SELECT THE RED LINE ROUTE, IT IS THE BEST OPTION FOR ALL CONCERNED IN THE LONG RUN!

---Original Message--

----Original Message--From: pwk elknet.net cyvk@elknet.net>
To: Rexclass@aol.com; Alan Jean Bateman <albateman@aol.com>; Bill Katy Ingle
cwingle3@ameritech.net; Bob Kathleen Lindsten <rclindsten@yahoo.com; Bruce Judy Bauman
cbruce3bauman@aol.com; Chuck Letty Bradley &Ehuckmac@aol.com; Cindy Sheard
clady@elknet.net>; Curt Georgia Bullock cbulltalk@aol.com; Dave Asbach
(dady.ew.asbach@usdoj.gov); Dave Cleveland < Connor <cowsracing@elknet.net>; Des Joan Johnson
cdesijo@elknet.net>; Doug Mand <dwardl@enturytel.net>; Ed Suzette Sorenson
cdesion@elknet.net>; Doug Mand <dwardl@enturytel.net>; Ed Suzette Sorenson
cdesorenson@email.com; Greg and Brenda Wisniewski <corpengivasiniewskicnosultants.com; Jack
Sorenson <lack3910@comcast.net>; Jeff Ann Mathis <jeffmathis@ameritech.net>; Jeff Lindeburg
clind@elknet.net>; Jerry Carol Peterson <garwood/@elknet.net>; Jim Johnson <dwildfw@eol.com>;
Joe Bunny Kavorik <lrairedal@ebcglobal.net>; John Michelle Hamilton <gimd@charter.net>; Judi
Johnson <draircom>; Ken Betsy Ingle <kingle3@gmail.com>; My Van Kampen
<ml@elknet.net>; Michelle <mmhamilton125@gmail.com>; Mike & Cathy Jaeger
<mjæger/@wi.r.com>; Rob & Jodie Mystul <rojo@cfl.rr.com>; Scott Walsh
<mcsalloro303@hotmail.com>; Walker Carolyn Johnson <kjohnson@jlarchitects.com>; Wayne Dober
<mayne@yursgroup.com>

<wayne@yursgroup.com>

Sent: Fri, Apr 16, 2010 7:48 am Subject: Fwd: Highway 12 Red Line Route Promoters

If you oppose widening Hwy 12, take time today to sent an email to:

walwjhsp@sewrpc.org

and simply say you want the RED LINE ROUTE and not widening of HWY 12.

You must do it today, sorry for the late notice, I just received it this morning.

----- Forwarded message

att,immeepergyudenmanorlouse.comsgt, barry tut; Att;acc082@mac.comsgt; Bauman Att;budy/bauman@aol.comsgt;, Bauman Att;Bruce3bauman@aol.comsgt; Behrens <dkbehrens@centurytel.net&gt;, Betty Brose <johnbrose@ellwet.net&gt; Bill & Bonnie Spee <lmb5544@aol.comsgt;, Bill Rogers &lt;bill@evergreengolf.comsgt;,

Brad Schreiber <brad@cvrg.com&gt;, Bradley <bchuckmac@aol.com&gt;, Carolyn Gualdron &lt;care@gualdron.com&gt;, Chad - Fiddlesticks <csteen13@hotmail.com&gt;, Chad Beck &ltjbchuckmac@aol.com>, Carolyn Gualdron <care@gualdron.com&gt;,
Chad - Fiddlesticks &lt;csteenlaghotmail.com&gt;, Chad Beck
&lt;chad.demari@mac.com&gt;, Cindy Balestrieri
&lt;Cbal@balestrierigroup.com&gt;, Clarkson &lt;jmcjac@aol.com&gt;,
Collins &ltjceollins@allstate.com&gt;, Conroski
&lt;ronald470@centurytel.net&gt;, Crossroads
&ltj;jpixroads@elknet.net&gt;, D°. Gee"
&lt;thegees@genevaonline.com&gt;, Dave - LCE &lt;lce@elknet.net&gt;,
Dave and Sue Johansen &lt;sljohansen@ameritech.net&gt;, Dawr Rhyan
&lt;dawnhyan@elknet.net&gt;, Debbie Ferrari
&lt;debbie8725@aol.com&gt;, Dolezal &lt;jmdolezal@aol.com&gt;, Don &
Luanne Severson &lt;seagrape&@aol.com&gt;, Donna and John Mahaffey
&lt;mahaffey5&@hotmail.com&gt;, Doug Hood
&lt;doug\_hood@comcast.net&gt;, Dudek &lt;brkmm@msn.com&gt;, Dudek
&lt;acmejan@aol.com&gt;, Ed & Jo Staedter &lt;joned@elknet.net&gt;, Ed
Sorenson &lt;ehsorenson@gmail.com&gt;, Frnie & Joan Pyle
&lt;pyle@elknet.net&gt;, Floyd Pochowski &lt;lliia@elknet.net&gt;, "H.
Heller" &lt;wdwlead@aol.com&gt;, Hanan &lt;dhanan@earthlink.net&gt;,
Henderson &lt;henderson521d@sbcglobal.net&gt;, Henderson
&lt;Don-Emily&bscglobal.net&gt;, Henry Lopez
&lt;emailm@emrique-lopez.com&gt;, Janis Lutz &lt;lutz4702@aol.com&gt;,
Jeff Bluhm &lt;execdir@lutherdale.org&gt;, Jennifer Karr
&lt;jkay\$febphoenixtextile.com&gt;, Janis Lutz &lt;lutz4702@aol.com&gt;,
Jeff Bluhm &lt;execdir@lutherdale.org&gt;, Jennifer Karr
&lt;jkay\$febphoenixtextile.com&gt;, Jodi Leaby &lt;Jodielaby@elknet.net&gt;, Joan and Patti Mahaffey &lt;Mahaffey0l@hotmail.com&gt;, John and Janet
Summers &lt;John@summershomeservices.com&gt;, Jordon
&lt:Jodnadoloolan.net&gt:, Juli Wuell leff Bluhm <execdinglutherdale.org&gt; Jennifer Karr &lt;jkK7966@yahoo.com&gt; Jodi Leahy &lt;jodileahy@elknet.net&gt;, Joe and Patti Mahaffey &lt;MahaffeyOl@hotmail.com&gt;, John and Janet Summers &lt;John@summershomeservices.com&gt;, Jordon &lt;Jordon&221@sbcglobal.net&gt; Juli Muehl &lt;julimuehl@hotmail.com&gt;, Kay Beck &lt;tjbeck7000@gmail.com&gt;, Kedzie &lt;sen.kedzie@legis.wi.gov&gt;, Kelly & Keith &lt;kjgarecht@yahoo.com&gt;, Kelly & Luke Burmeister &lt;burmke@elkhorn.kl2.wi.us&gt;, Ken and Mary Brauer &lt;kbrauer@elknet.net&gt;, Knuteson &lt;knutek@cni-usa.com&gt;, Lawrence &lt;jlawrence@msn.com&gt;, Lee &lt;lquetzal7@yahoo.com&gt;, Lawrence &lt;jlawrence@msn.com&gt;, Lee &lt;lquetzal7@yahoo.com&gt;, Lawrence &lt;jlawrence@msn.com&gt;, Marilyn A. Lester &lt;LasterMarilyn@aol.com&gt;, Mark Bohnert &lt;markbohnent@yahoo.com&gt;, Mark Bohnert &lt;markbohnent@yahoo.com&gt;, Mary VanKampen &lt;mary.vankampen@gmail.com&gt;, Mase &lt;scmaes@gmail.com&gt;, Mauglauo &lt;imo@mindspring.com&gt;, Mary Bonkert &lt;mary.vankampen@gmail.com&gt;, Monra and Bob Hamilton &lt;itsbob4@elknet.net&gt;, Monra and Bob Hamilton &lt;itsbob4@elknet.net&gt;, Monra and Bob Hamilton &lt;itsbob4@elknet.net&gt;, Prairie Tree &lt;jsadaviesl@aol.com&gt;, Pra. Loomis &lt;puspoicklawojcik@elknet.net&gt;, Prairie Tree &lt;jsadaviesl@aol.com&gt;, Prairie Tree &lt;jsadaviesl@aol.com&gt;, Rick Maria &lt;rickmar@elknet.net&gt;, Rick Brit;raber&elknet.net&gt;, The Cady Family &lt;rishclols@elknet.net&gt;, The Doetsch Family &lt

Red Line Route Supporters

This is a follow-up and reminder in response to the March 25 SEWPRC Public Hearing.

Attached are .pdf's of the written comment forms provided by SEWRPC one blank and one with verbiage already completed.

We urge you to forward your comments in support of the Red Line Route to SEWRPC. SEWPRC is requesting comments by Saturday, April 17. As citizens - we need to be heard.

The email for SEWRPC is walwjhsp@sewrpc.org - you can also fax and/or mail your comment sheets. This information can be found at the bottom of the written comment sheet.

As things progress we will notify you. If you have any questions, comments or concerns, please  ${\sf don't}$  hesitate to contact  ${\sf me}$ .

Thank you.

Cynthia K. Balestrieri Balestrieri Group PO Box 860 Elkhorn, WI 53121-0860 Ph: 262-743-2800 - Voicemail option 102 Fax: 262-743-2820 Email: cbal@balestrierigroup.com

The information contained in this communication may be confidential, is intended only for the use of the recipient(s) named above and may be legally privileged. If the reader of this message is not the intended recipient, you are hereby notified that any dissemination, distribution, or copying of this communication, or any of its contents, is strictly prohibited. If you have received this communication in error, please return it to the sender immediately and delete the original message and any copy of it from your computer system. If you have any questions concerning this message, please contact the sender.

#### Hoel, Ryan W.

From:

Friday, April 16, 2010 9:32 AM

My husband and I are currently in Mexico

We are strongly in favor of the RED LINE ROUTE and do not want highway 12 widened

Barbara Biagi N7501 Country Club Drive

#### Hoel, Ryan W.

From: Sent:

David Sherbula Friday, April 16, 2010 9:37 AM walwjhsp

Cc: Subject:

I would like to state my opposition to the expansion of the existing HWY 12. It makes much more sense to follow the Red Line route as originally envisioned.

The existing road route would never be able to handle future traffic, and any improvements would be detrimental to the residents

David Sherbula N7746 West Shore Dr Elkhorn, WI 53121

#### Hoel, Ryan W.

LouMash Friday, April 16, 2010 9:40 AM walwjhsp (no subject)

NO TO 12 WIDENING

#### Hoel, Ryan W.

Friday, April 16, 2010 10:57 AM

Subject:

We do not want Route 12 widen, spend the money on the Red line road

Janet Lee Rodney Lee

#### Hoel, Ryan W.

Jerry Petersen Friday, April 16, 2010 11:13 AM walwjhsp Highway 12 From: Sent:

Subject:

I do not want the current Highway 12 widened. Spend our tax dollars on the long term solution; THE RED LINE.

N7622 Pleasant Point Circle

Elkhorn, WI 53121

#### Hoel, Ryan W

Sent:

Friday, April 16, 2010 11:52 AM

walwjhsp Route 12 To: Subject:

WE DO NOT WANT TO SEE ROUTE 12 Widened, please spend the money on RED LINE ROUTE.

Jane & Bob Larsen N7904 Westshore Drive Elkhorn, Wi 53121 262-495-3034

Have a areat day!

#### Hoel, Ryan W

From: Sent: To: Joe Krusinski Friday, April 16, 2010 12:18 PM walwjhsp

Cc: Subject: Public Comment on Highway 12

am IN FAVOR of extending US Highway 12 (the Red Line Route) to a two traffic lane road from its terminus north of Elkhorn—bypassing Lauderdale Lakes -to connect with existing two traffic lane bypass south of Whitewate

I OPPOSE the alternative of widening the existing route of US Highway 12 from two to four traffic lanes between the terminus of US Highway 12 north of Elkhorn to just north of Highway A.

I reside at W5317 Lost Nation Road, Elkhorn, WI,

Thank you, Joseph R. Krusinski

Joseph R. Krusinski CEO

Krusinski Construction Company 2107 Swift Drive Oak Brook, IL 60523 (630) 573-7700 (630) 573-7780 (fax) http://www.krusinski.com

Krusinski Construction Company is a founding member of Citadel Group.

Please consider the environment before printing this email.

#### Hoel, Ryan W.

From: Sent: John Hamilton Friday, April 16, 2010 12:21 PM

To: Subject:

I staunchly oppose widening Hwy 12 thru the Lauderdale corridor

The red line route is much preferred

Sent from my iPhone

#### Hoel, Ryan W.

From website@sewrpc.org Friday, April 16, 2010 1:04 PM

Sent: To: Subject:

walwjhsp Walworth County Jurisdictional Highway System Plan comment form

Requestbriefing: FirstName1: Paul LastName1: Krzesinski

Email: Organization1: MailingAddress1: City1: Elkhorn State1: WI Zincode1: 53121

phone: As a resident, productive community member, and employee of a small business in Elkhorn I am opposed to any expansion of HWY 12.

comments:

#### Hoel, Ryan W.

website@sewrpc.org Friday, April 16, 2010 1:03 PM

To: Subject: waiwjnsp Walworth County Jurisdictional Highway System Plan comment form

Requestbriefing: FirstName1: Jeff LastName1: Morris Email:

Organization1:

MailingAddress1: 121 South Summit Street

Wheaton City1: State1: Zipcode1:

phone:

I oppose the alternative of widening the existing route of US Highway 12 from two to four traffic lanes between the terminus of US Highway 12 north of Elkhorn to just north of comments:

Highway A. Please define just nortf of Highway A?

Hoel, Ryan W.

From: Sent: To: Subject: Attachm

Charles H Sharpless Friday, April 16, 2010 1:33 PM walwihsp March 25 SEWPRC Public Hearing - feedback HWY 12 Widdening feedback.pdf

SEWPRC:

Attached is my feedback for W5464 West Shore Drive in Elkhorn, WI 53121.

We do not support any proposal to widen HMY 12 adjacent to the Lauderdale Lakes area! Please follow the long term planning know as the "red line route".

Herb Sharpless

#150644 v1 Walw Co JHSP Written Consment Form

#### WRITTEN COMMENT

#### PUBLIC MEETING/HEARING

#### THE PRELIMINARY RECOMMENDED YEAR 2035 WALWORTH COUNTY JURISDICTIONAL HIGHWAY SYSTEM PLAN

Thursday, March 25, 2010 Auditorium Elkhorn Area High School Elkhorn, Wisconsin

CHARLES H. SHARDCES LLIA + KMLT Affiliation:

Mailing Address: 33 W541 BREWSTER CREEK CIRCLE

WATNE , FL 60184 (WS464 WEST SHORE DRIVE, ELVEHERA)

I am IN FAVOR of extending US Highway 12 (the Red Line Route) to a two traffic lanc road from its terminus north of Elkhorn - bypassing Lauderdale Lakes -- to connect with the existing two traffic lane bypass south of Whitewater 1 OPPOSE the alternative of widening the existing route of US Highway 12 from  $\times$ two to four traffic lanes between the terminus of US Highway 12 north of Elkhorn to

WIDER ROAD WITH ASSOCIATED LIMITED AZECTS WHEN CAUSE SIGNIFICANT HARDSHIP FOR LAKE AREA REJUEND, TOO REDLING ROUTE IS MORE HACKET, LETS DISRUPITING

And sheets as needed and leave at the registration table or give to a SEWRPC staff member or send following the meeting to the Southeastern Wisconsin Regional Planning Commission.

Southeastern Wisconsin Regional Planning Commission W239 N1812 Rockwood Drive P.O. Box 1607 Waukesha, Wisconsin 53187-1607 Phone: 262-547-6721 Fax: 262-547-1103 F-mail: walvihsp@sewrpc.org
Website: www.sewrpc.org/walwihsp

#### Hoel, Ryan W.

From Sent: To: Marla Zenger Friday, April 16, 2010 2:18 PM walwjhsp U.S. Highway Route 12 Subject:

just north of Highway A.

I am in favor of extending US Hwy 12 (the Red Line Route) from Elkhorn to Whitewater which would bypass

I oppose the alternative of widening the existing route of Hwy 12 from two to four lanes between the terminus of Hwy 12 north of Elkhorn to just north of Highway A.

Marla Zenger W5279 Lauderdale Drive Elkhorn, WI 53121

#### Hoel, Ryan W.

From:

Friday, April 16, 2010 3:43 PM Sent: To: Subject: walwjhsp Route 12 Red Line Option

I am in support of keeping Route 12 Red Line Option open.

Lorna Stone W5336 Lauderdale Drive Elkhorn, WI 53121

#### Hoel, Ryan W.

From: Sent: To: Subject:

website@sewrpc.org Friday, April 16, 2010 5:57 PM walwipsp Walworth County Jurisdictional Highway System Plan comment form

Requestbriefing: FirstName1: Christan LastName1: Griego Email:

Organization1:

MailingAddress1: W5460 County Rd. A

Citv1: Elkhorn State1: WI 53121 Zipcode1: phone:

If Hwy 12 is expanded to 4 lane get ready for the accidents to occur. People coming in and

out of their houses already have two lanes to worry about. Making this into a four lane will only cause more traffic to want to travel this route and more accidents, then more traffic lights which will cause more congestion. As a home owner that travels this road daily please do not turn this into a four lane road.

#### Hoel, Ryan W.

From: Sent: jennifer karr Saturday, April 17, 2010 8:29 AM

To: Subject:

walwjhsp Highway 12 extension in Walworth County

I am a Walworth County, Town of LaGrange resident so I have followed the highway 12 discussion for a number of years. Neither traffic nor the economy warrants extensive renovation of highway 12 at this time. Planning for 25 years from now seems almost a fruitless effort because it is almost impossible to accurately predict what the population will be and therefore the demandfor new highways. But, I am definitely in favor of a four lane limited access highway when/if there is any renovation. With the type of vehicles currently driven and speed limits of 55 mph or more, a multi lane divided highway is the only safe choice.

We need to use highway funds for the most important projects, even if they are not "photoop" projects. For example, the zoo freeway bridge in Milwaukee County should have been rebuilt before the 194 to Chicago corridor. We don't want a repeat of that emergency somewhere in Walworth County.

N7966 Westshore Dr Elkhorn, WI 53121 (Town of LaGrange)

#### Hoel, Ryan W.

Rudi Kohnke Saturday, April 17, 2010 9:42 AM walwjhsp Lauderdale910@aol.com Widening of Route 12 From: Sent: To: Cc: Subject:

To Walworth County:
In reference to the proposed future widening of route 12: we were unable to send you form.
My wife and I own 2 properties on Lauderdale Lakes: W5367 Lost Nation and
w5174 Bayshore Drive, both Elkhorn, WI 53121 and oppose widening the existing 2 Lane portion
of 12/67 near Lauderdale Lakes. We understand that you are polling residents. We favor the
redline extension of Route 12 that avoids the Lakes.
Thank you, Rudi and Catherine Kohnke

#### Hoel, Ryan W.

Pete & Lisa Koss Saturday, April 17, 2010 4:11 PM walwjhsp Widening Hwy 12

Southeastern Wisconsin Regional Judicial Committee,

This e-mail is being sent in response to the recent meeting held to discuss the option of widening the existing Hwy 12 to four lanes between Elkhorn and Whitewater. We are very AGAINST this action

If the long term objective as outlined in the 2035 highway system plan is to have a safe 4-lane highway from Elkhorn to Madison with off-ramp access, this proposal does not align with that long-term objective.

The sequence of activities should be a step by step progression toward this long range objective. By constructing 2 of these 4 lanes in the short term, (if financial means do not exist to do the entire project) a certain amount of the volume would be re-directed from the current route, eliminating the need for widening the existing Hwy 12 at all. By widening the existing Hwy 12 first, you are expending money that may not need to be spent in the long term if the long proposed path (since 1973) re-directs a given percent of the traffic volume. Please consider studying these numbers closer before acting on short term influencing factors and special interests.

Peter & Lisa Koss Residents of LaGrange town-ship

#### Hoel, Ryan W.

Thomas Formolo Saturday, April 17, 2010 8:12 PM walwjhsp Do not widen hwy 12 From: Sent: To: Subject:

#### Appendix B-3

#### WRITTEN COMMENTS RECEIVED FROM APRIL 18, 2010, THROUGH MAY 11, 2010, FROM PRIVATE CITIZENS AND ORGANIZATIONS FOLLOWING THE PRELIMINARY RECOMMENDED YEAR 2035 JURISDICTIONAL HIGHWAY SYSTEM PLAN FORMAL COMMENT PERIOD

| #150644 v1 - Walow Co JHSP Written Comment Form  | #150644 v1 - Waltw Co JHSP Written Comment Form   |
|--|---|
| WRITTEN COMMENT  | WRITTEN COMMENT   |
| PUBLIC MEETING/HEARING   | PUBLIC MEETING/HEARING SEWRPC   |
| THE PRELIMINARY RECOMMENDED YEAR 2035 WALWORTH COUNTY JURISDICTIONAL HIGHWAY SYSTEM PLAN   | THE PRELIMINARY RECOMMENDED YEAR 2035 WALWORTH COUNTY JURISDICTIONAL HIGHWAY SYSTEM PLAN  |
| Thursday, March 25, 2010 Auditorium Elkhorn Area High School Elkhorn, Wisconsin  | Thursday, March 25, 2010<br>Auditorium<br>Elkhorn Area High School  |
| Name: N.R. Clarbour  | Elkhorn, Wisconsin  |
| Affiliation:   | Name: Alm & Kay Blek  |
|  | Affiliation: home owner   |
| Mailing Address: N 8012 Spraque Ln Elkhorn, Wi 5312/   | Mailing Address: WS225 Laududal II,  Ellimn Wi  57121   |
| Comment:   | Comment:  |
| I am IN FAVOR of extending US Highway 12 (the Red Line Route) to a two traffic   |   |
| lane road from its terminus north of Elkhorn – bypassing Lauderdale Lakes to   | I am IN FAVOR of extending US Highway 12 (the Red Line Route) to a two traffic  |
| connect with the existing two traffic lane bypass south of Whitewater.   | lane road from its terminus north of Elkhorn – bypassing Lauderdale Lakes to  |
| I OPPOSE the alternative of widening the existing route of US Highway 12 from  | connect with the existing two traffic lane bypass south of Whitewater.  |
| two to four traffic lanes between the terminus of US Highway 12 north of Elkhorn to  | I OPPOSE the alternative of widening the existing route of US Highway 12 from   |
| just north of Highway A.   | two to four traffic lanes between the terminus of US Highway 12 north of Elkhorn to   |
| Just notal of riighway A.  | just north of Highway A.  |
|  | - Ot is husbarous to want to encion   |
|  | Traffic through the Jundudal Wes and  |
| TAR Clarbour   | enousaing lane will also encuare speeds   |
| Add sheets as needed and leave at the registration table or give to a SEWRPC staff member or send following  | and this area aleady is pure to to many accounts  |
| the meeting to the Southeastern Wisconsin Regional Planning Commission.  | There is also the major petition of businesses closuring and Add sheets as needed and leave at the registration table or give to a SEWRPC staff member or send following  |
| Southeastern Wisconsin Regional Planning Commission<br>W239 N1812 Rockwood Drive   | the meeting to the Southeastern Wisconsin Regional Planning Commission.   |
| P.O. Box 1607<br>Waukesha, Wisconsin 53187-1607  | Southeastern Wisconsin Regional Planning Commission W239 N1812 Rockwood Drive   |
| Phone: 262-547-6721 Fax: 262-547-1103<br>E-mail: <u>walwihsp@sewrpc.org</u>  | P.O. Box 1607  Waukeeha, Wisconsin 53187-1607   |
| Website: www.sewrpc.org/walwjhsp   | Phone: 262-547-6721 Fax: 262-547-1103  E-mail: walwihsp@sewrpc.org  |
|  | Website: www.sewrpc.org/walwjhsp / Ruce Und -   |
| #150644 v1 - Walw Co JHSP Writtee Comment Form   | #150644 v1 - Walw Co JHSP Written Comment Form  |
| WRITTEN COMMENT  | DECEIVE   |
| PUBLIC MEETING/HEARING   | WRITTEN COMMENT   |
| THE PRELIMINARY RECOMMENDED YEAR 2035 WALWORTH COUNTY  | PUBLIC MEETING/HEARING  |
| JURISDICTIONAL HIGHWAY SYSTEM PLAN   | THE PRELIMINARY RECOMMENDED YEAR 2035 WALWORTH COUNTY JURISDICTIONAL HIGHWAY SYSTEM PLAN  |
| Thursday, March 25, 2010   | Thursday, March 25, 2010  |
| Auditorium Elkhorn Area High School APR 2 1 2010   | Auditorium<br>Elkhorn Area High School  |
| Plikhorn, Wisconsin  Name:  B. A. CLARBOUR   | Elkhorn, Wisconsin  |
| The state of the s | Name: <u>Jewn, Lew Z</u>  |
| Affiliation:   | Affiliation: Land owner   |
| Mailing Address: N BO72 SPRAGUE LINE  ELKLORN, WI 53121  | Mailing Address: WS162 Stevent Dr<br>Ellaham WI 53121   |
| Comment:   | Comment:  |
|  | 1   |
| I am IN FAVOR of extending US Highway 12 (the Red Line Route) to a two traffic   | T T THE TOTAL CO. IT WAS IN THE TOTAL CO.   |
| <u> </u>   | I am IN FAVOR of extending US Highway 12 (the Red Line Route) to a two traffic  |
| lane road from its terminus north of Elkhorn – bypassing Lauderdale Lakes – to   | lane road from its terminus north of Elkhorn – bypassing Lauderdale Lakes to  |
| <u> </u>   | _   |
| lane road from its terminus north of Elkhorn – bypassing Lauderdale Lakes – to   | lane road from its terminus north of Elkhorn – bypassing Lauderdale Lakes to  |
| lane road from its terminus north of Elkhorn – bypassing Lauderdale Lakes – to  connect with the existing two traffic lane bypass south of Whitewater.   | lane road from its terminus north of Elkhorn – bypassing Lauderdale Lakes to  connect with the existing two traffic lane bypass south of Whitewater.  |
| lane road from its terminus north of Elkhorn – bypassing Lauderdale Lakes – to  connect with the existing two traffic lane bypass south of Whitewater.  I OPPOSE the alternative of widening the existing route of US Highway 12 from  | lane road from its terminus north of Elkhorn – bypassing Lauderdale Lakes — to  connect with the existing two traffic lane bypass south of Whitewater.  I OPPOSE the alternative of widening the existing route of US Highway 12 from   |
| lane road from its terminus north of Elkhorn – bypassing Lauderdale Lakes — to  connect with the existing two traffic lane bypass south of Whitewater.  I OPPOSE the alternative of widening the existing route of US Highway 12 from  two to four traffic lanes between the terminus of US Highway 12 north of Elkhorn to   | lane road from its terminus north of Elkhorn – bypassing Lauderdale Lakes — to  connect with the existing two traffic lane bypass south of Whitewater.  I OPPOSE the alternative of widening the existing route of US Highway 12 from  two to four traffic lanes between the terminus of US Highway 12 north of Elkhorn to  |
| lane road from its terminus north of Elkhorn – bypassing Lauderdale Lakes — to  connect with the existing two traffic lane bypass south of Whitewater.  I OPPOSE the alternative of widening the existing route of US Highway 12 from  two to four traffic lanes between the terminus of US Highway 12 north of Elkhorn to   | lane road from its terminus north of Elkhorn – bypassing Lauderdale Lakes — to  connect with the existing two traffic lane bypass south of Whitewater.  I OPPOSE the alternative of widening the existing route of US Highway 12 from  two to four traffic lanes between the terminus of US Highway 12 north of Elkhorn to  |
| lane road from its terminus north of Elkhorn – bypassing Lauderdale Lakes – to  connect with the existing two traffic lane bypass south of Whitewater.  I OPPOSE the alternative of widening the existing route of US Highway 12 from  two to four traffic lanes between the terminus of US Highway 12 north of Elkhorn to  just north of Highway A.   | lane road from its terminus north of Elkhorn – bypassing Lauderdale Lakes — to  connect with the existing two traffic lane bypass south of Whitewater.  I OPPOSE the alternative of widening the existing route of US Highway 12 from  two to four traffic lanes between the terminus of US Highway 12 north of Elkhorn to  |
| lane road from its terminus north of Elkhorn – bypassing Lauderdale Lakes — to  connect with the existing two traffic lane bypass south of Whitewater.  I OPPOSE the alternative of widening the existing route of US Highway 12 from  two to four traffic lanes between the terminus of US Highway 12 north of Elkhorn to   | lane road from its terminus north of Elkhorn – bypassing Lauderdale Lakes — to  connect with the existing two traffic lane bypass south of Whitewater.  I OPPOSE the alternative of widening the existing route of US Highway 12 from  two to four traffic lanes between the terminus of US Highway 12 north of Elkhorn to  |
| lane road from its terminus north of Elkhorn – bypassing Lauderdale Lakes – to  connect with the existing two traffic lane bypass south of Whitewater.  1 OPPOSE the alternative of widening the existing route of US Highway 12 from  two to four traffic lanes between the terminus of US Highway 12 north of Elkhorn to  just north of Highway A.   | lane road from its terminus north of Elkhorn – bypassing Lauderdale Lakes — to  connect with the existing two traffic lane bypass south of Whitewater.  I OPPOSE the alternative of widening the existing route of US Highway 12 from  two to four traffic lanes between the terminus of US Highway 12 north of Elkhorn to  |
| lane road from its terminus north of Elkhorn – bypassing Lauderdale Lakes – to connect with the existing two traffic lane bypass south of Whitewater.  I OPPOSE the alternative of widening the existing route of US Highway 12 from two to four traffic lanes between the terminus of US Highway 12 north of Elkhorn to just north of Highway A.  Add sheets as needed and leave at the registration table or give to a SEWRPC staff member or send following.  | lane road from its terminus north of Elkhorn – bypassing Lauderdale Lakes — to  connect with the existing two traffic lane bypass south of Whitewater.  I OPPOSE the alternative of widening the existing route of US Highway 12 from  two to four traffic lanes between the terminus of US Highway 12 north of Elkhorn to  just north of Highway A.  Add sheets as needed and leave at the registration table or give to a SEWRPC staff member or send following the meeting to the Southeastern Wisconsin Regional Planning Commission.  Southeastern Wisconsin Regional Planning Commission  |
| lane road from its terminus north of Elkhorn – bypassing Lauderdale Lakes – to  connect with the existing two traffic lane bypass south of Whitewater.  I OPPOSE the alternative of widening the existing route of US Highway 12 from  two to four traffic lanes between the terminus of US Highway 12 north of Elkhorn to  just north of Highway A.  Add sheets as needed and leave at the registration table or give to a SEWRPC staff member or send following the meeting to the Southeastern Wisconsin Regional Planning Commission.  Southeastern Wisconsin Regional Planning Commission  W239 N1812 Rockwood Drive  P.D. Box 1607   | lane road from its terminus north of Elkhorn – bypassing Lauderdale Lakes — to  connect with the existing two traffic lane bypass south of Whitewater.  I OPPOSE the alternative of widening the existing route of US Highway 12 from  two to four traffic lanes between the terminus of US Highway 12 north of Elkhorn to  just north of Highway A.  Add sheets as needed and leave at the registration table or give to a SEWRPC staff member or send following the meeting to the Southeastern Wisconsin Regional Planning Commission.  Southeastern Wisconsin Regional Planning Commission  W239 N1812 Rockwood Drive  PO. Box 1607 |
| lane road from its terminus north of Elkhorn – bypassing Lauderdale Lakes – to connect with the existing two traffic lane bypass south of Whitewater.  I OPPOSE the alternative of widening the existing route of US Highway 12 from two to four traffic lanes between the terminus of US Highway 12 north of Elkhorn to just north of Highway A.  Add sheets as needed and leave at the registration table or give to a SEWRPC staff member or send following the meeting to the Southeastern Wisconsin Regional Planning Commission.  Southeastern Wisconsin Regional Planning Commission W239 N1812 Rockwood Drive  | lane road from its terminus north of Elkhorn – bypassing Lauderdale Lakes – to  connect with the existing two traffic lane bypass south of Whitewater.  1 OPPOSE the alternative of widening the existing route of US Highway 12 from  two to four traffic lanes between the terminus of US Highway 12 north of Elkhorn to  just north of Highway A.  Add sheets as needed and leave at the registration table or give to a SEWRPC staff member or send following the meeting to the Southeastern Wisconsin Regional Planning Commission.  Southeastern Wisconsin Regional Planning Commission  W239 N1812 Rockwood Drive               |

EIVE WRITTEN COMMENT APR 2 1 2010

PUBLIC MEETING/HEARING

### THE PRELIMINARY RECOMMENDED YEAR 2035 WALWORTH COUNTY-JURISDICTIONAL HIGHWAY SYSTEM PLAN

Thursday, March 25, 2010 Auditorium Elkhorn Area High School Elkhorn, Wisconsin

Affiliation WS162 Stewart Dr Mailing Address: Ellihorn WI 53/21

I am IN FAVOR of extending US Highway 12 (the Red Line Route) to a two traffic lane road from its terminus north of Elkhorn – bypassing Lauderdale Lakes -- to connect with the existing two traffic lane bypass south of Whitewater I OPPOSE the alternative of widening the existing route of US Highway 12 from two to four traffic lanes between the terminus of US Highway 12 north of Elkhorn to just north of Highway A.

Add sheets as needed and leave at the registration table or give to a SEWRPC staff member or send following the meeting to the Southeastern Wisconsin Regional Planning Commission.

Southeastern Wisconsin Regional Planning Commission W239 N1812 Rockwood Drive P.O. Box 1607 Waukseha, Wisconsin 53187-1607 Phone: 262-547-6721 Fax: 262-547-1103 E-mail: walwihsp@sewrpc.org Website: www.sewrpc.org/walwjhsp

#150644 v1 - Walw Co JHSP Written Co

WRITTEN COMMENT PUBLIC MEETING/HEARING ECEIVE APR 2 7 2010

THE PRELIMINARY RECOMMENDED YEAR 2035 WALWORTH COUNTY JURISDICTIONAL HIGHWAY SYSTEM PLAN

Thursday, March 25, 2010 Auditorium
Elkhorn Area High School
Elkhorn, Wisconsin

Comment:

enneth

Affiliation: Mailing Address:

I am IN FAVOR of extending US Highway 12 (the Red Line Route) to a two traffic lane road from its terminus north of Elkhorn -- bypassing Lauderdale Lakes -- to

connect with the existing two traffic lane bypass south of Whitewater. I OPPOSE the alternative of widening the existing route of US Highway 12 from two to four traffic lanes between the terminus of US Highway 12 north of Elkhorn to

just north of Highway A.

Add sheets as needed and leave at the registration table or give to a SEWRPC staff member or send following the meeting to the Southeastern Wisconsin Regional Planning Commission.

Southeastern Wisconsin Regional Planning Commission astern Wisconsin Regional Planning Comr W239 N1812 Rockwood Drive P.O. Box 1607 Waukesha, Wisconsin 53187-1607 Phone: 262-547-6721 Fax: 262-547-1103 E-mail: walwijhsp@sewrpc.org Website: www.sewrpc.org/walwjhsp

#### WRITTEN COMMENT

EGEIVE

PUBLIC MEETING/HEARING

#### THE PRELIMINARY RECOMMENDED YEAR 2035 WALWORTH COUNTY PC JURISDICTIONAL HIGHWAY SYSTEM PLAN

Thursday, March 25, 2010 Auditorium Elkhorn Area High School Elkhorn, Wisconsin

NewMal Name Affiliation: Mailing Address

Comment:

I am IN FAVOR of extending US Highway 12 (the Red Line Route) to a two traffic

lane road from its terminus north of Elkhorn - bypassing Lauderdale Lakes -

connect with the existing two traffic lane bypass south of Whitewater. OPPOSE the alternative of widening the existing route of US Highway 12 from

two to four traffic lanes between the terminus of US Highway 12 north of Elkhorn to

just north of Highway A.

Add sheets as needed and leave at the registration table or give to a SEWRPC staff member or send following the meeting to the Southeastern Wisconsin Regional Planning Commission.

Southeastern Wisconsin Regional Planning Commission W239 N1812 Rockwood Drive P.O. Box 1607 Waukesha, Wisconsin 53187-1607 Phone: 262-547-6721 Fax: 262-547-1103 E-mail: walwihsp@sewrpc.org Website: www.sewrpc.org/walwihsp

#150644 v1 - Walw Co JHSP Written Com

#### WRITTEN COMMENT

PUBLIC MEETING/HEARING

THE PRELIMINARY RECOMMENDED YEAR 2035 WALWORTH COUNTY  $\mathbb{C} - \mathbb{C} \cdot \mathbb{C} + \mathbb{C}$ 

Thursday, March 25, 2010 Auditorium Elkhorn Area High School Elkhorn, Wisconsin

APR 2 7 2010 SEWRPC

Mailing Address:

Affiliation

DWNER SPRAGUE

Comment

F53121-0436

I am IN FAVOR of extending US Highway 12 (the Red Line Route) to a two traffic

lane road from its terminus north of Elkhorn - bypassing Lauderdale Lakes -- to connect with the existing two traffic lane bypass south of Whitewater

I OPPOSE the alternative of widening the existing route of US Highway 12 from two to four traffic lanes between the terminus of US Highway 12 north of Elkhorn to

just north of Highway A. pafflina Manes Mony 172 13 Lan Onjan Lon Onjan the home wentucky? Don right Chain : Hu Laudirdale inland to fill

Add sheets as needed and leave at the registration table or give to a SEWRPC staff member or send following the meeting to the Southeastern Wisconsin Regional Planning Commission

> Southeastern Wisconsin Regional Planning Commission astern Wisconsin Regional Planning Comm W239 N1812 Rockwood Drive P.O. Box 1607 Waukesha, Wisconsin 53187-1607 Phone: 262-547-16721 Fax: 262-547-1103 E-mail: walwiltsp@sewrpc.org Website: www.sewrpc.org/walwjhsp



May 5, 2010

Walworth County Jurisdictional Highway Planning Committee Members:

Shane Crawford, Chair Snane Crawford, Chair Kenneth R. Yunker, Secretary Joseph Abell Tom Brandemuehl Kevin M. Brunner Dorothy C. Burwell David P. Duwe David P. Duwe
Diana Dykstra
Evelyn Etten
Ron Fero
Barry S. Goad
Pat Hoffman
Dewayne J. Johnson
Dennis Jordan
John Kendall
Daniel L. Lauderdale
William R. Loesch

Cecil R. Logterman William R. Mangold Dwight E. McComb Jerry Mehring Kenneth Monroe Wayne Redenius Bruno E. Schiffleger James C. Simons John Stoesser Samuel E. Tapson James Van Dreser Edward Vander Veen Todd V. Watters Mark E. Wendorf Jim Wolfgram Craig Workman

RE: US Highway 12 - Resolution Passed at August 13, 2009 Meeting

We appreciate the action taken at the August 13 meeting in support of the US Highway 12 Red Line Bypass and hope that your support will continue at the next Jurisdictional Highway Planning Committee meeting when you finalize the overall plan for Walworth County.

We are still a very concerned group of people. As you know at the August 13, 2009 meeting we presented over 600 names. Since then, an additional 300 names have been submitted to the secretary of Shane Crawford, Chairman of the Walworth County Jurisdictional Highway Planning Committee, to be entered into the record. We continue to collect signatures for this issue.

We look forward to attending the next meeting of the committee.

Very best regards,

Sylvia Baker

Uphhaf Balestriini Oynthia Balestrieri Sylvia Baker

Members, Citizens Promoting the Red Line Route

**Citizens Promoting the** RED LINE ROUTE

MAY 1 4 2010

SEWRPC

May 11, 2010

Mr. Fred Yunker Nor. Fred Tulker Southeastern Wisconsin Regional Planning Commission PO Box 1607 Waukesha WI 53187-1607

RE: Meeting Notification
Walworth County Jurisdictional Highway Planning Committee

Dear Mr. Yunker:

The purpose of this letter is to request that Mrs. Sylvia Baker and I be notified – with sufficient notice – of the next Walworth County Jurisdictional Highway Planning Committee meeting. As you may be aware – we represent nearly 1,000 concerned citizens who's homes and businesses would be greatly impacted by the widening of the existing US Highway 12 roadbed.

Our contact information can be found at the bottom of this letter. Thank you in advance for your assistance in this matter.

We look forward to attending the next meeting of the committee.

Very best regards,

Sylvia Baker (262) 742-3205 psbakerph@elknet.net N7850 US Highway 12 Elkhorn, WI 53121

Mil Mul Lawsturic Cypithia Balestyleri (262) 215-9567 cbal@balestrierigroup.com N7542 Cardinal Drive Elkhorn, WI 53121

Members, Citizens Promoting the Red Line Route

### Appendix C

NEWS ARTICLES CONCERNING THE PRELIMINARY RECOMMENDED YEAR 2035 WALWORTH COUNTY JURISDICTIONAL HIGHWAY SYSTEM PLAN

### Committee seeks input tonight on county's long-range highway plan

By Maureen Vander Sanden

The Walworth County Jurisdiction Highway Planning Committee with Southeastern Regional Planning Commission (SEWRPC) is hosting a public meeting tonight at Elkhorn Area High School, 482 E. Geneva St., school, 462 E. Geneva St., pertaining to the county's 2035 jurisdictional highway system plan. The plan, according to Kenneth Yunker, SEWRPC

executive director, is one that has been in the works for more than three decades and is designed to be a functional, as well as a jurisdictional arterial street and highway system for Walworth County to the year 2035.

A 32-member advisory committee made up of federal, state, county and local officials guided preparation of the plan. The committee involves representation from each of the 28 municipalities in Walworth County, including City Administrator Sam Tapson for the city of

Tapson for the city of Elkhorn.

The public informational meeting tonight will be conducted in an "open house" format allowing participants to attend any time during the scheduled three hours

A short presentation will be made at 5:30 p.m. followed by a town hall format in which SEWRPC officials will take oral and written questions from those in attendance.
"Anyone wishing to learn

about the advisory plan and future improvements, and who want to provide input should certainly attend the

meeting," Yunker said.

Of the 485 miles of the planned arterial system in the county, 450 miles will

WIDENING AND/OR OTHER IMPROVEMENT TO PROVIDE SIGNIFICANT ADDITIONAL CAPACITY RESERVE RIGHT-OF-WAY TO ACCOMMODATE FUTURE IMPROVEMENT (ADDITIONAL LANES OR NEW FACILITY) RESURFACING OR RECONSTRUCTION TO PROVID ESSENTIALLY THE SAME CAPACITY. POTENTIAL ADJUSTMENT IN PLANNED ALIGN-MENT OF THE EXTENSION OF U.S. HIGHWAY 12 TO MINIMIZE DISTURBANCE OR ENVIRONMENTAL LY EXISTING ROUTE OF U.S. HIGHWAY 12 BETWEE THE CITIES OF ELKHORN AND WHITEWATER

Included in the county's preliminary recommended jurisdictional highway system plan are functional improvements in the cities of Elkhorn and Whitewater area under the year 2035.

#### If you go ...

What: Public informational meeting and hearing on the Walworth County jurisdictional highway system plan When: Tonight, March 25 from 5 to 8 p.m. Where: Elkhorn Area High School auditorium, 482 E.

For more information: Visit www.sewrpc.org/walwjhsp

only require resurfacing or reconstruction, according to the preliminary plan. Eight miles will require improvement or widening to four lanes. Twenty-seven miles, according to the plan, will consist of new construction. While 485 miles

throughout the county are considered, one principal issue highlighted in the plan is the suggested extension of the U.S. Highway 12 freeway between the cities of Elkhorn and Whitewater. "The committee struggled

with what to do with that stretch of highway, but decided to keep the Highway

12 freeway extension in the plan on a split vote" Yunker said.

Included in the current recommended 2035 plan is improvement and widening of the existing route of Highway 12 to four lanes of traffic between the cities of Elkhorn and Whitewater.

The recommendation is nothing new, Yunker said, as the highway extension was in regional and state plans dating back to the mid-1960s, and was later adopted by Walworth County in 1973 with some amendments over

the years.
Short term reconstruction would include widening

highway 12 to four traffic lanes between the freeway in the city of Elkhorn and a point north of County A, in order to accommodate average weekly traffic volumes, that officials say is approaching the two-lane traffic design capacity.

Widening the remainder of the highway to four lanes to the city of Whitewater would potentially be needed about 20-30 years in the future,

20-30 years in the future, according to the plan.
Under the estimated \$64 million plan to widen the existing highway, 11 residential homes, eight businesses, the Lauderdale-LaGrange Fire and Rescue building, and 66 acres, including its geome of including six acres of wetlands and 34 acres of prime agricultural land is at

In order to minimize the impact within the Kettle Moraine State Forest, the advisory committee is

See HIGHWAY, Page 19

ELKHORN: INDEPENDENT Thursday, March 25, 2010

### • **Highway** (Continued from front page)

The new freeway, according to this month's SEWPC newsletter would be safer, more attractive,

and have higher speed limits.

Disruptions associated with the extension includes 40 residential homes, one business, and 491 acres including 291 acres of prime agricultural land and 44 acres identified as "environmen-tally sensitive."

The recommended initial two-

traffic lane on the highway extension is estimated to cost about \$53,000 and with the ultimate four-traffic lane freeway, the cost will more than double, according

recommending adjusting the alignment of Highway 12 from Kettle Moraine Drive to a point north of Bluff Creek.

An alternative to widening the existing highway — which comes with an estimated price tag between \$53 million and \$116 millions — is to extent the freeway.

"We have to do one or the other immediately north of Elkhorn," he said, due to increased volumn of traffic.

He emphasized however that the plan to be presented tonight is simply a recommendation from the advisory committee, and future adoption of the plan by the Walworth County Board of Supervisors and individual municipalities does not mean construction would immediately

place, and

 achieve an equitable distri-bution of arterial street and highway development and mainte-nance costs and revenues among various levels of government and agencies involved.

agencies involved.

Following tonight's meeting, officials would prepare a record of public comments to be presented to the county's jurisdictional highway planning com-mittee for consideration to the final recommended plan. For more information, or to

Consutation of the plan is one intended to help Walworth County:

• cope with growing traffic deadline, visit www.sewryc.org/ "adjust the existing jurisdies" walwinsp:"

If you are unable to attend but want input:
Residents are invited to submit written comments by April 17 via mail to SERPC, P.O. Box 1607,
Waukesha, WI 53187-1607; e-mail at walwijhsp@sewrpc.org; or fax at (262) 547-1103

### Residents express favor for future Highway 12 extension over four lanes

Officials still seeking public comment for county's 2035 jurisdictional highway plan

By Maureen Vander Sanden

About 60 Walworth County residents were present at a public informational meeting last week to comment on the county's long range jurisdictional highway system plan that is in the works.

Those who spoke about the preliminary recommended jurisdictional highway system plan at the Elkhorn Area High School March 25 expressed support for the proposed Highway 12 extension between the city of Elkhorn and Whitewater over the alternative of widen-ing the existing highway into four lanes.

"I live on Highway 12 and I can assure you, it's a busy, busy highway," LaGrange res-ident Sylvia Baker told officials at the meeting as reason not to consider widening the existing highway into four

She said keeping the fourlane alternative to accommodate future traffic in the plans, is unfair to the residents and business owners along the near 20-mile strip of high-way who have continued to live with uncertainly about whether their properties would still remain intact by the year 2035.
The statistical information

resented by Southeastern Regional Planning Commission (SEWRPC) about the homes, businesses and land that would be sacrificed as a result of the widened highway in serious need of updating,

she said.
SEWRPC officials expect that widening the highway would mean the elimination of 11 homes, eight businesses, the Lauderdale-LaGrange Fire Department building and 66 acres of environmentally-sensitive and prime agricultural

Baker however noted there are more than 1,500 homes that are accessed using Highway 12 and at least eight

# The long-range jurisdictional highway plan is one intended to help Walworth County:

- Cope with growing traffic

- Cope with growing traffic demands.
  Adjust the existing jurisdictional highway system to better serve changes in land use development along their alignment.
  Maintain an integrated county trunk highway system within the county.
  Adjust the existing highway system to better serve the major changes in traffic patterns taking place, and
  Achieve an equitable distribution of arterial street and highway development and maintenance costs and revenues among various levels of government and agencies involved.

businesses near the Highway

ousinesses near the riignway
11 and ES intersection alone
would be affected.

"It's a safety issue, it cannot
be safe to build roads in such a
congested area," Baker said.

congested area," Baker said.
She questioned how residents along the highway would get in and out of their driveways if they are living along a four-lane highway.
She further said the Walworth County Jurisdiction Highway Planning Committee should consider the electric lines, fiber optic lines and sewer system that would have to be replaced with a four-lane highway.

highway.

A decision to take the four-lane alternative off the plan needs to be made promptly, she needs to be made promptly, she urged, saying residents along the route should not have to be "held hostage" by the plan. Joining Baker to urge offi-cials to go with "the red line", or the freeway extension of

See HIGHWAY, Page 2

Thursday, April 1, 2010 ELKHORN INDEPENDENT

### • **Highway** (Continued from front page)

Highway 12, was resident Rich Callaway, an association president representing Pebble Beach subdivision and Kettle Moraine of Lutherdale Bible Camp said Land Trust director Gerald

Petersen.
"I'm in favor of the red line route," Calloway said before dis-cussing his concerns about the safety and businesses and homes affected by a four-lane highway.

A woman who identified her-self as "Barb" and was represent-ing the Pebble Beach Subdivi-sion, said she is concerned about the environmental impact that widening the highway would have on Lauderdale Lakes, spe-cifically Don Jean Bay. Petersen encouraged the com-

mittee to recall comments made at a previous public meeting in August pertaining to the plan that gamered a larger turnout and provided a general consensus that four lanes would be detrimental. Others came forward at the

meeting to criticize officials for what they perceived as poor notice of the meeting.

Town of LaFayette clerk Bar-

bara Fischer said she was con-

letter.

Jeff Bluhm, executive director
of Lutherdale Bible Camp said of Lutherdale Bible Camp said
"the selection and timing of the
meeting (was) incredible," and
explained that, had better notice
been posted, there would likely
be a larger crowd who are not in
favor of the four-lane alternative
for highway 12.

According to Kenneth Yunker,
STWPDE accounts aftered the

According to Kenneth Yunker. EWRPC executive director, the neeting was properly noticed in se Elkhom Independent March 8, in addition to the newsletters circulated. He reminded those resent that the plan is simply an advisory plan and the Departent of Transportation, county and individual municipalities county A, in order to accommodate average weekly trafficient plan, only parts of it, or sven none of it at all.

A 32-member advisory com-SEWRPC executive director, the meeting was properly noticed in the Elkhorn Independent March 18, in addition to the newsletters circulated. He reminded those present that the plan is simply an advisory plan and the Department of Transportation, county and individual municipalities could choose to implement the entire plan, only parts of it, or even none of it at all.

mittee made up of federal, state county and local officials guided preparation of the plan. The com-mittee involves representation from each of the 28 municipali-

ties in Walworth County.

Of the 485 miles of the planned arterial system in the county, 450 miles will only require resurfac-ing or reconstruction. Eight miles will require improvement or wid-ening to four lanes. Twenty-seven

For more information: Visit www.sewrpc.org/walwjhsp or e-mail walwjhsp@sewrpc.org

If you would like to provide input by April 17:
Walworth County residents are invited to submit written comments via mail at W239N1812 Rockwood Drive, P.O. Box 1607, Waukesha, WI cerned with the notification she 53187-1607; e-mail walwjhsp@sewrpc.org; or fax to (262) 547-1103

Widening the remainder of the highway to four lanes to the city of Whitewater would potentially be needed about 20-30 years in the future, according to the plan.

Widening Highway 12 is esti-ated to cost \$64 million.

The other to extend the free-

way comes with an estimated price tag between \$53 million and \$116 millions.

The new freeway, according to this month's SEWPC newsletter would be safer, more

attractive, and have higher speed

Disruptions associated with the extension includes 40 residential homes, one business, and 491 acres including 291 acres of prime agricultural land and 44 acres identified as "environmentally sensitive."

Yunker said the committee would review all comments

made at the meeting, in addition to any comments that are received before April 17 by mail or e-mail to be considered in the final rec-

ommended plan.

For more information, or to provide input, visit www.sewrpc. org/walwihsp.

# Residents pitch alternative **Highway 14 route to planners**

### Officials still seeking public comment for county's 2035 jurisdictional highway plan

By Maureen Vander Sanden

About 60 Walworth County residents attended a public informational meeting recently to comment on the county's long range jurisdictional high-way system plan that is in the

Much of the focus on the preliminary recommended ju-risdictional highway system plan presented March 25 at Elkhorn Arca High School centered on Highway 12 between Elkhorn to Whitewater.

Local residents however said plans should be adjusted for the future of Highway 14. citing congestion and safety

"Highway 14 is very much neglected and in need of repair," Darien resident Gerald Pelishek said.

Pelishek, a local developer and retired construction engineer, said although he does not have statistics, he is confident that the amount of traffic on Highway 14 is comparable to that of Highway 12, which is being considered for widening or expansion into a freeway.

He said with the heavy truck traffic on Highway 14, "we shouldn't take the backseat (the

Highway 12)."
The Wisconsin Department of Transportation plans to re-build Highway 14 in hopes of improving traffic flow around the square in Walworth, making it easier for large trucks to travel through the village.

A number of plans that aim to do that are on the table from the DOT, Village of Walworth officials and citizens. One plan includes running Highway 14 adjacent to Walworth Grade

Executing that plan would require the acquisition of the Antique Mall and another adja-

cent property.
Walworth resident Gene Buchanan asked planners from the Southeastern Regional Plan-ning Commission at last week's meeting to include his proposal for the future of Highway 14 in its plans.
"My proposal involves relo-

cating truck traffic and keeping our school children safe," he said.

Buchanan suggested the state implement a truck route starting at highways 14 and 67 south of the village, to County Road K and back to Highway 14 at the intersection of 14 and K between Walworth and

The route, with an additional five miles, would bypass Walworth. Fontana and Williams Bay, he said. It could also provide a truck route for Highway 67 running north by con-tinuing on County Road X and Interstate 43 northeast of Darien and southwest of Delavan.

Buchanan said the Village of Darien is also faced with truck traffic that has become a prob-

He said the bulk of the truck traffic at the County X and Highway 14 intersection that involves turning is from a cold storage facility and County X

He said Darien has proposed that Foundry Road be upgraded to come into Darien from the west into its industrial park and to Highway 14 just east of the interstate.

County C could be used by all of the southbound trucks us-ing it south of the Town of Sha-

ron and 67 east of 14," he said. The beauty of a plan similar to the one Buchanan presented, Pelishek said, is the cost.

He said by extending High-yay 89 from Whitewater to the stateline, taxpavers would only see a fraction of the cost, since

it is a rural road

"It's a darn good plan," he

Pelishek said he believes improving Highway 14 might actually improve Highway 12, which generated the most discussion at the public meeting.

Residents said they favor a Highway 12 extension between Elkhorn and Whitewater over widening the highway into four

lanes.
"I live on Highway 12 and I can assure you, it's a busy, busy highway," LaGrange resident Sylvia Baker told officials at the meeting as reason not to widen highway into four lanes. She said keeping the four-

lane alternative to accommodate future traffic in the plans is unfair to the residents and business owners along the nearly 20-mile strip of highway who have continued to live with unproperties would remain intact by 2035. certainly about whether their

Statistics presented by SEWRPC about the homes, presented by businesses and land that would be sacrificed as a result of the widened highway is in serious need of updating, she said.

SEWRPC officials expect that widening the highway would mean the elimination of 11 homes, eight businesses, the Lauderdale-LaGrange Fire De-partment building and 66 acres of environmentally sensitive

and prime agricultural land.

Baker, however, noted more than 1,500 homes are accessed using Highway 12 and at least eight businesses near the High-way 11 and County Road ES intersection alone.

She further said the Walworth County Jurisdiction Highway Planning Committee should consider the electric lines, fiber optic lines and sewer system that would have to be replaced with a four-lane highway.

A decision to take the fourlane alternative off the plan needs to be made promptly, she said, saying residents along the route should not have to be

"held hostage" by the plan.

LaGrange resident Rich Callaway, an association president representing Pebble Beach subdivision, and Kettle Moraine Land Trust director Gerald Petersen also spoke in favor of eliminating the four-lane alternative from the plans.

Others came forward at the meeting to criticize officials for what they perceived as poor notice of the meeting.

Town of LaFayette clerk

Barbara Fischer said she was concerned with the notification she received through a mailed

Jeff Bluhm, executive director of Lutherdale Bible Camp said "the selection and timing of the meeting (was) incredible," and explained that had

better notice been posted, there would likely be a larger crowd who are not in favor of the fourlane alternative for Highway

Kenneth Yunker, SEWRPC executive director, said the meeting was properly noticed in the Elkhorn Independent March 18 and newsletters were circulated

He said the plan is advisory and the Department of Trans portation, county and municipalities could choose to implement the entire plan, parts of it or none of it.

The plan, he said, has been in the works for more than three decades, and is designed to be a functional and jurisdictional arterial street and highway system

for Walworth County to 2035.

Of the 485 miles of the planned arterial system in the county, 450 miles will only require resurfacing or reconstruc-tion; eight miles will require improvement or widening to four lanes; and 27 miles will consist of new construction.

Yunker said the committee will review all comments made at the public meeting and one held in August and any comments that are received before April 17 by mail or e-mail to be considered in the final recommended plan.

For more information, or to provide input on the plan, visit www.sewrpc.org/walwjhsp.

# Town chairman encourages citizens to oppose Highway 50 expansion

Opponents say widening to four lanes would put more salt in lake, disrupt homes and businesses

By Michael S. Hoey CORRESPONDENT

The Delavan Town Board chairman is encouraging residents to sign a petition oppos ing plans to widen Highway 50 through the township and organize to protest the project to a county committee.

"We need to present a united front to the committee," Town Chairman Dorothy Burwell told residents who gathered May 24 at Town Hall for a meeting Burwell hosted to make citizens aware of the state Department of Transportation's plans to po-tentially widen Highway 50 to four lanes from Interstate 43 to

Highway 67. No DOT representative was at the meeting.

Burwell said the DOT might consider the opinion of the Walworth County Jurisdictional Highway Planning Committee, which will hold a yet-tobe-scheduled meeting that will provide an opportunity for public input.

Burwell, who serves on the committee therefore can't lead a group opposing the project, is seeking someone to serve as a spokesperson for the group.

"I want the county plans to reflect what you think – let your voices be heard," said Burwell, who has collected more than 150 signatures on a petition opposing the project.

The petition contends no land is available for the project that will not disrupt businesses and homes. It also expresses concern about additional salt that might enter Delayan Lake if the Highway 50 bridge over the Inlet is expanded from two lanes to four.

Expansion plans
The DOT solicited input in 2008 on three options to widen 4.7-mile stretch of Highway 50 into a four-lane divided highway. The options were expansion to the north, south or "center" - widening the road equally to the north and the south. The DOT used that input to create a hybrid plan, which it presented to the public in January 2009 that combines portions of the "north," "south" and "center" plans. At that time, DOT Project Manager Beth Blum said all options would remain on the table including doing nothing

replacing the road "in kind"
without widening it.

Blum said the DOT is planning another public meeting to present what it considers the best option to reconstruct

See HIGHWAY 50, Page 14

#### • **Highway 50** (Continued from front page)

quests a public hearing, one will be held.

She said expansion is recommended because of traffic volume and congestion and for safety A 2006 traffic count for Highway 50 showed 18,000 vehicles using the highway between I-43 and North Shore Drive. The number dropped to 7,600 between County Road F South and Highway 67

Statistics on the DOT website reported 109 accidents on Highway 50 between 2003 and 2005. Of those accidents, 44 were considered "rear-end" accidents, nine were "side-swipes," 33 were "angle" accidents, 3 were "head-on," one involved a deer and 19 others were classified as "other." One fatality occurred on the road-way in 2003.

Comparing accident rates to other parts in the state, the stashowed that the stretch of Highway 50 being studied had accident rates that ranged from 123 to 129 percent of the statewide average for similar highways.

Blum said the project has the support of the Southeast Wisconsin Regional Planning Committee's 2035 Highway Plan, which calls for expansion to four lanes to County F South with the preservation of the right of way for future ex-

pansion to Highway 67.

Blum said her impression from past public meetings is that most people support expanding the highway to Coun-

#### Opposition to project

Residents who attended the May 24 meeting expressed concern about additional salt that would enter Delavan Lake if the bridge over the Inlet is expanded. Others were concerned with how many homes and businesses will be affect-

18 businesses or commercial January 2011

Highway 50. If anyone re- buildings and 11 to 15 homes would be eliminated.

Residents also questioned the safety of roundabouts, the accessibility of them for boaters with trailers, if they would slow emergency vehicles down, and what affect they would have on businesses.

One alternative for the project involves installing roundabouts in three locations on the

Blum said the DOT is required to consider roundabouts at any intersection that may have signals. She said round abouts are designed to handle semi traffic and should not be a problem for boaters. She also said roundabouts would take less land from businesses or homes versus building signalized intersections with turn

Blum said the DOT is studying the entire Highway 50 corridor, including the entrance ramps to I-43 and the entrance to Delavan Crossings, but she said roundabouts are not likely in those areas.

Residents also questioned the timeline for the study and

the project.
The DOT website says the study was due to be completed in early 2010, and some residents said they were told they would be informed this spring. but neither Burwell nor residents at the meeting had heard when the study will be complete and made available to the public. Burwell also said no construction schedule has been released.

Blum said the project has been delayed in part because Indian mounds have been found along the proposed route. In addition, the engineering firm for the project, AECOM, took time to focus on shovel-ready projects covered by the federal stimulus plan. Further delays by AECOM have also hin-dered the timeline. Blum said The plans the DOT presented last year showed three to tation of the preferred plan by

Blum said the resurfacing of Highway 50 last summer was meant to be a "maintenance" project that will only last six to eight years. In addition to solving safety and congestion problems, the options being studied for Highway 50 will also address the deterioration the roadway will experience by 2018. Construction on whatever option is selected should begin by then.

Some residents asked Burwell if the DOT might consider alternative routes.

Burwell said the DOT has said in the past no other route would make sense because most of the traffic is from Highway 67 to Delavan. Routing that traffic north of the Inlet, for instance, would be a longer route and would not be used by motorists.

Blum said other options were studied and none was found to be a viable alterna-

"Most of the traffic on Highway 50 is destination traffic from Lake Geneva or Williams

Bay to Delavan," she said.
"The locals won't drive it," she said about a longer bypass route around the Inlet. "It wouldn't reduce traffic on Highway 50."

The actual need to expand the roadway was also questioned as some pointed out the DOT's study is at least partly based on plans by Sho-Deen Inc. to build a 600-plus-home subdivision around the Inlet. Those plans have been scaled back and have faced stiff opposition in the past.

Blum said the numbers re-

lated to Sho-Deen were based on greatly reduced numbers she arrived at after talking with Town of Delavan planners. She said the need still exists for four lanes.

Burwell also said she believes expansion options for Highway 12 west of Elkhorn are a higher priority and should be done before any expansion of Highway 50.

#### Appendix D

COMMISSION ANNOUNCEMENTS REGARDING THE PRELIMINARY RECOMMENDED YEAR 2035 WALWORTH COUNTY JURISDICTIONAL HIGHWAY SYSTEM PLAN AND PUBLIC INFORMATIONAL MEETING AND HEARING HELD MARCH 25, 2010

# PRELIMINARY RECOMMENDED JURISDICTIONAL HIGHWAY SYSTEM PLAN FOR WALWORTH COUNTY



NEWSLETTER MARCH 2010

At the request of Walworth County, the Southeastern Wisconsin Regional Planning Commission (SEWRPC) is preparing a new jurisdictional highway system plan for Walworth County. This newsletter summarizes the development of the preliminary recommended year 2035 Walworth County jurisdictional highway system plan that is now available for public comment.

The new plan is an update to the Walworth County jurisdictional highway system plan that was originally adopted by the Walworth County Board of Supervisors on April 19, 1973, and later amended on four other occasions. The jurisdictional highway system plan provides a review and reevaluation, and recommendations as to which level and agency of government-state, county, or local-should have jurisdictional responsibility for each segment of arterial street and highway in Walworth County, and identifies which changes in jurisdictional responsibility, or jurisdictional transfers, that are necessary to implement the plan. The new jurisdictional highway system plan also constitutes a refinement and amendment of the functional improvements—new arterial facilities and widening of existing facilities—recommended in Walworth County under the year 2035 regional transportation plan, as adopted by SEWRPC on June 21, 2006, and is a functional, as well as jurisdictional, arterial street and highway system plan for Walworth County to the design year 2035. The new Walworth County jurisdictional highway system plan is intended to help Walworth County:

- Cope with the growing traffic demands within the County;
- Adjust the existing jurisdictional highway systems to changes in land use development along their alignment;
- Maintain an integrated county trunk highway system within the County;
- Adjust the existing jurisdictional highway system to better serve the major changes in traffic patterns taking place within the County; and
- Achieve an equitable distribution of arterial street and highway development and maintenance costs and revenues among the various levels and agencies of government concerned.

## WALWORTH COUNTY JURISDICTIONAL HIGHWAY PLANNING COMMITTEE

The preparation of a new jurisdictional plan was guided by a 32-member advisory committee including Federal, State, County, and local officials. The Walworth County Jurisdictional Highway Planning Committee includes representation from each of the 28 cities, villages, and towns in the County, the County itself, as well as from the Federal and State levels.

| the Federal and State le               |  |
|--|--|
| Crawford, Shane                        | Deputy County Administrator –                                    |
| Chairman                               | Central Services, Department of                                  |
|  | Public Works, Walworth County                                    |
| Yunker, Kenneth R                      | Executive Director, Southeastern                                 |
| Secretary                              | Wisconsin Regional Planning Commission                           |
| Abell. Joseph                          | Wisconsin Regional Planning CommissionChairman, Town of Walworth |
| Brandemuehl, Tom                       | Superintendent, Department of                                    |
| ,                                      | Public Works, Village of Mukwonago                               |
| Brunner Kevin M                        | City Manager, City of Whitewater                                 |
|  |  |
|  | Chairman, Town of Sugar Creek                                    |
|  | President, Village of Sharon                                     |
| Etten Evolun                           | President, Village of Sharon                                     |
| Etteri, Everyri                        | Obsimes as Terres of Militeration                                |
|  | Chairman, Town of Whitewater                                     |
|  | President, Village of Genoa City                                 |
| Hoffmann, Pat                          | Highway Supervisor, Town of LaGrange                             |
| Johnson, Dewayne J                     | Director, Southeast Region,                                      |
|  | Wisconsin Department Of Transportation                           |
|  | Administrator, City of Lake Geneva                               |
|  | Chairman, Town of Troy   |
|  | Chairman, Town of Geneva   |
|  | President, Village of East Troy                                  |
|  | Chairman, Town of Darien   |
|  | Chairman, Town of Lyons  |
| McComb, Dwight E                       | Planning and Program Development                                 |
|  | Engineer, Program Development Engineer,                          |
|  | Federal Highway Administration,                                  |
|  | U. S. Department of Transportation                               |
| Mehring, Jerry                         | Superintendent, Department of                                    |
|  | Public Works, Village Williams Bay                               |
| Monroe, Kenneth                        | Chairman, Town of Bloomfield                                     |
| Redenius, Wayne                        | Chairman, Town of Richmond                                       |
| Schiffleger, Bruno E                   | Citizen, Town of Lafayette                                       |
| Simons, Jim C                          | Chairman, Town of Spring Prairie                                 |
| Stoesser, John                         | Chairman, Town of East Troy                                      |
| Tapson, Samuel E                       | Administrator, City of Elkhorn                                   |
|  | Chairman, Walworth County  |
| ŕ                                      | Public Works CommitteeChairman, Town of Sharon                   |
| Vander Veen Edward                     | Chairman Town of Sharon  |
| Watters Todd V                         | President, Village of Walworth                                   |
| Wendorf Mark F                         | Director, Department of Public Works,                            |
| VVOITAOTI, IVIATIK E                   | City of Delavan  |
| Wolfgram .lim                          | Superintendent, Highway Department,                              |
| ************************************** | Town of Linn   |
| Workman Craig                          | Director, Department of Public Works,                            |
| vvoikillali, Olaig                     | Village of Fontana-on-Lake Geneva                                |
|  | Thago of Fortalia of Lake Goriova                                |

#### WISCONSIN STATUTES GOVERNING JURISDICTIONAL TRANSFERS

The Wisconsin Statutes identify the requirements for the jurisdictional transfer of streets and highways in the State of Wisconsin. The jurisdictional transfer process identified in the Wisconsin Statutes generally requires the following:

Jurisdictional transfers between the Wisconsin Department of Transportation and a county requires the approval of both the Wisconsin Department of Transportation and the county board;

Jurisdictional transfers between the Wisconsin Department of Transportation and a city, village and/or town requires the approval of both the Wisconsin Department of Transportation and the governing body of any affected cities, villages, and/or towns; and

Jurisdictional transfers between the county and a city, village, and/or town requires the approval of the county board, the governing body of any affected cities, villages, and/or towns, and the Wisconsin Department of Transportation.

The exception where the above jurisdictional transfer process need not be followed is as follows:

 A city or village may, by resolution, remove from the county trunk highway system that portion of a county trunk highway which is situated wholly within the city or village municipal boundaries.

# RECOMMENDED FUNCTIONAL IMPROVEMENTS UNDER THE YEAR 2035 WALWORTH COUNTY JURISDICTIONAL HIGHWAY SYSTEM PLAN

The preparation of an areawide plan for the physical development of the total transportation system must necessarily precede any assignment of jurisdictional responsibility. A plan for the physical improvement of the transportation system is required to identify the existing arterial street and highway system, determine its existing deficiencies, and recommend specific additions and improvements required to serve existing and forecast traffic demands. The year 2035 regional transportation system plan contains recommendations of physical, or functional, improvements to the arterial street and highway system in Walworth County. The design year 2035 regional transportation plan was considered and approved by the Walworth County Jurisdictional Highway Planning Committee as part of the preparation of the year 2035 regional transportation plan. During the preparation of the year 2035 regional transportation plan, the Walworth County Jurisdictional Highway Planning Committee and Walworth County local governments had requested that SEWRPC staff further consider during the current Walworth County jurisdictional highway system planning effort specific functional improvement recommendations made in the year 2035 regional transportation plan. [See page 4 of the newsletter for a summary of the analysis of alternatives considered for planned improvements to USH 12 between the Cities of Elkhorn and Whitewater.]

Map 1 shows the recommended functional improvements under the year 2035 Walworth County jurisdictional highway system plan, as approved by the Walworth County Jurisdictional Highway Planning Committee, and includes changes discussed and agreed upon by the Committee to the functional improvements recommended in the year 2035 regional transportation system plan in Walworth County. Of the total 485 miles of planned arterial system in Walworth County, a total of 450 miles will require only preservation, or resurfacing and reconstruction; eight miles will require improvement, or widening to provide additional traffic lanes; and 27 miles consist of new facilities.

#### DEVELOPMENT OF THE WALWORTH COUNTY JURISDICTIONAL HIGHWAY SYSTEM PLAN

After a functional transportation plan has been prepared, it becomes necessary, as the first step towards implementation, to specify the governmental level and unit—state, county, or local—which should have responsibility for constructing, maintaining, and operating each of the existing and proposed facilities that comprise the street and highway system. That is, the functional highway plan must be converted to a jurisdictional plan. It thus becomes necessary to develop a set of criteria which may be used as a basis for the assignment of jurisdictional responsibility for the various facilities comprising the arterial street and highway system in Walworth County.

#### Jurisdictional Classification Criteria

Jurisdictional classification criteria are intended to provide an objective and rational basis for the assignment of jurisdictional responsibility for various segments of the existing and proposed arterial street and highway system to the various government levels concerned.

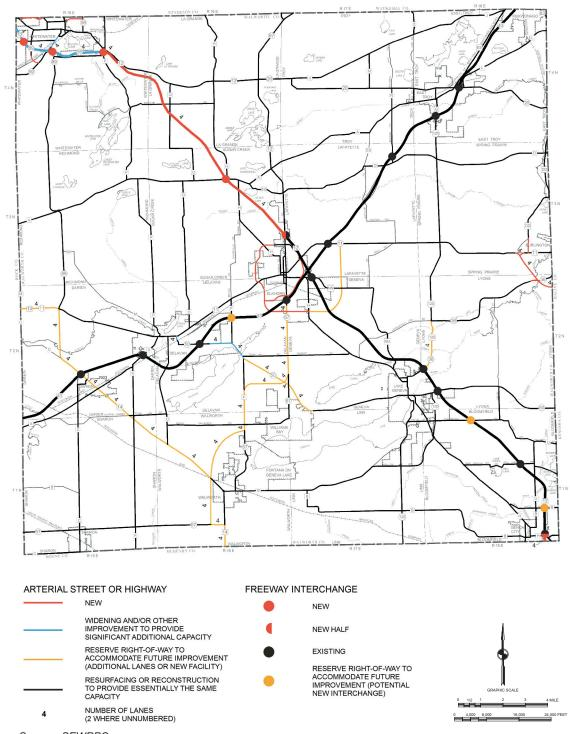
All segments of the arterial street and highway system in Walworth County are proposed to be classified into one of three categories: state trunk; county trunk; and local trunk. The criteria to guide this classification include:

- Trips served the average trip length on each segment of the planned arterial street and highway system.
- Land uses served the areawide significance of land uses connected and served by the planned arterial street and highway system, and
- Operational characteristics system continuity, facility spacing, traffic volumes, traffic mobility, and land access.

Map 1

FUNCTIONAL IMPROVEMENTS RECOMMENDED IN THE YEAR 2035 WALWORTH COUNTY JURISDICTIONAL HIGHWAY SYSTEM PLAN

INTERIOR CO. P. 18 E. WALWORTH CO. P. 18 E. WALWORTH CO. WALWO



Source: SEWRPC.

In general, state trunk arterials should serve routes of statewide and regionwide importance within the urban or rural areas of the county. These state trunk arterials are intended to connect land uses of statewide and regionwide significance and provide the highest level of traffic mobility, that is, the highest speeds and lowest degree of land access service. These state trunk arterials should have regional or interregional system continuity. These state trunk arterials should serve the longest trips made in Walworth County, particularly trips through Walworth County and between Walworth County and other counties.

#### USH 12 IMPROVEMENT BETWEEN CITIES OF ELKHORN AND WHITEWATER

One of the functional improvement issues that the Commission staff and Advisory Committee analyzed and considered was the improvement and widening of the existing route of USH 12 to four traffic lanes between the Cities of Elkhorn and Whitewater as an alternative to the extension of the USH 12 freeway between the Cities of Elkhorn and Whitewater as currently recommended in the year 2035 regional transportation plan. This recommendation is not new, as this extension of the USH 12 freeway was recommended in State and regional plans in the mid-1960's, and in the original Walworth County jurisdictional highway system plan adopted in 1973. In 1967, a portion of the right-of-way for the planned extension of the USH 12 freeway was officially mapped by the Wisconsin Department of Transportation between the terminus of the USH 12 freeway in the City of Elkhorn and a point about one-half mile east of CTH O.

Reconstruction and widening to four traffic lanes of the existing route of USH 12 between the terminus of the USH 12 freeway in the City of Elkhorn and a point north of CTH A would potentially be needed in the short term as the current average weekday traffic volumes on this segment of USH 12 are approaching the design capacity of the existing two lane facility. For the remainder of USH 12 to the City of Whitewater, reconstruction and widening to four traffic lanes would potentially be needed in the long term (20 to 30 years in the future) as the forecast long term future average weekday traffic volumes are expected to approach or exceed the design capacity of the existing two lane facility.

The long-planned and officially mapped alignment of the USH 12 freeway extension is shown on Map 2. Between Kettle Moraine Drive and a point north of Bluff Creek, the long-planned alignment for USH 12 may be adjusted to avoid the particularly sensitive environmental areas within the Kettle Moraine State Forest known as the Bluff Creek Fens and Bluff Creek Woods. The planned facility could be implemented in stages, with the construction of a two traffic lane rural cross-section and acquisition of right-of-way to accommodate a divided four traffic lane freeway to be constructed at a later date.

An alternative to the extension of the long-planned USH 12 freeway is the reconstruction and widening of the existing route of USH 12 from two to four traffic lanes as a surface arterial (not as a freeway) maintaining at grade intersections between the current terminus of the USH 12 freeway and CTH P. This facility would be constructed as a four-lane divided facility. However, the roadway could be reconstructed as an undivided four traffic lane facility in some locations to avoid disturbance to existing development along USH 12. Depending on the location, speed limits on this reconstructed and widened existing USH 12 could range from 45 to 55 miles per hour.

Table 1 compares the disruptions to residences and businesses, environmentally sensitive areas, and prime agricultural lands, and the estimated project costs attendant to the alternative of the long planned freeway extension with that of maintaining the existing surface arterial route of USH 12 and widening it from two to four traffic lanes. Widening existing USH 12 to four lanes has an estimated construction cost which is approximately 19 percent more than the cost of constructing the initial two lanes of the freeway extension. However, the completion to a freeway on new alignment would entail a total cost of approximately 82 percent more than that of widening on existing USH 12. The disruptions that would be attendant to widening existing USH 12 are less than that of development of a freeway on new alignment. However, it may be expected that the long-planned freeway on new alignment would be a safer, more attractive facility with higher travel speeds than a widened highway on the existing alignment. The new freeway would have a superior vertical and horizontal alignment and grade-separated interchanges, as well as full control of access. Statewide, crash rates are historically about 50 percent lower on freeways than on rural four-lane surface arterials.

In addition, the completion of USH 12 as a freeway through Walworth County and its extension through Jefferson County and into Dane County to Madison, Wisconsin, along the southerly extension to IH 90 in Illinois, has long been recognized as providing an important facility to serve travel not only within Walworth County, but within northeastern Illinois and southern Wisconsin. Improvement of USH 12 remains on long-range transportation plans of agencies responsible for developing such plans, as well as agencies responsible for plan implementation outside of the Southeastern Wisconsin Region in both Illinois and Wisconsin. Thus, it may be concluded that there is continued interest on the part of concerned planning agencies and implementing agencies in providing an improved USH 12 extending from the Chicago area to Madison, although perhaps not improved to freeway standards.

The Walworth County Jurisdictional Highway Planning Committee on a 14 to five vote recommended that the Walworth County jurisdictional highway system plan continue to recommend the long planned extension of the USH 12 freeway between the Cities of Elkhorn and Whitewater. In addition, the Committee recommended that WisDOT conduct as soon as possible the necessary preliminary engineering and environmental impact study of the USH 12 corridor between the Cities of Elkhorn and Whitewater. During preliminary engineering and environmental impact study for improvements to the USH 12 corridor, WisDOT would likely consider a number of alternative improvements, including the two alternative improvements analyzed and considered during the Walworth County jurisdictional highway system planning effort, and a do-nothing alternative.

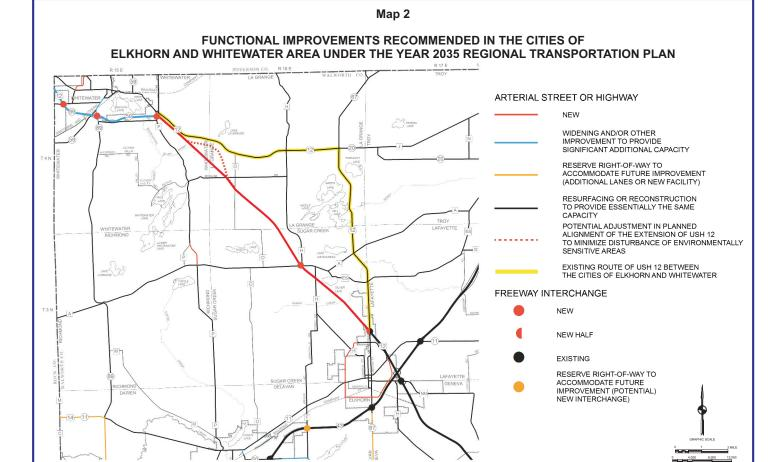


Table 1 COMPARISON OF USH 12 ALTERNATIVES BETWEEN THE USH 12 AND STH 67 INTERCHANGE AND CTH P

|   | USH 12 Alternatives   |  |   |  |
|---|---|--|---|--|
| Evaluation Measures                       | Long-Planned Fr   | reeway Extension <sup>a</sup>                                  | Existing USH 12<br>Surface Arterial Widened<br>to Provide Four Traffic Lanes° |  |
| Disruptions                               |   |  |   |  |
| Right-of-Way Acquisition                  |   |  |   |  |
| Residential Units                         |   | 40   | 11  |  |
| Businesses                                |   | 1  | 8   |  |
| Institutional Buildings                   |   |  | 1   |  |
| Acres                                     | 4   | l91  | 66  |  |
| Primary Environmental Corridors (acres)   |   | 44   | 21  |  |
| Secondary Environmental Corridors (acres) |   | 5  | >1  |  |
| Isolated Natural Resource Area (acres)    |   |  |   |  |
| Wetlands (acres)                          | 19  |  | 6   |  |
| Prime Agricultural Land (acres)           | 291   |  | 34  |  |
| Capital Costs (2008 Dollars)              | Initial Two-Traffic<br>Lane Arterial<br>without Grade<br>separation | Ultimate Four-Traffic<br>Lane Freeway with<br>Grade Separation | Four-Traffic Lane<br>Surface Arterial   |  |
| Construction                              | \$37,200,000  | \$100,000,000  | \$55,000,000  |  |
| Right-of-Way                              | \$16,700,000  | \$16,700,000   | \$9,200,000   |  |
| Total                                     | \$53,900,00 <b>0</b> <sup>b</sup>                                   | \$116,700,00 <b>0</b> <sup>b</sup>                             | \$64,200,000  |  |

The conceptual alignment shown on Map 2 has been refined from Kettle Moraine Drive to a point north of Bluff Creek to minimize impact on certain areas within the Kettle Moraine State Forest which have been designated as natural areas of statewide or greater significance, aquatic areas of statewide or greater significance, and/or rare species habitat associated with Bluff Creek. Bluff Creek is a Class I trout stream with high-quality springs and associated calcareous fens running through a designated State Natural Area supporting threatened and endangered species.

Source: SEWRPC.

Source: SEWRPC.

<sup>&</sup>lt;sup>b</sup>Does not include the \$23.2 million estimated to reconstruct the existing USH 12 route between the Cities of Elkhorn and Whitewater maintaining two traffic lanes.

The existing route of USH 12 would be reconstructed and widened to four lanes as a surface arterial (not as a freeway) maintaining at grade intersections.

Table 2

COMPARISON OF WALWORTH COUNTY STREET AND HIGHWAY MILEAGE UNDER EXISTING YEAR 2005 CONDITIONS
AND UNDER THE PRELIMINARY RECOMMENDED YEAR 2035 WALWORTH COUNTY JURISDICTIONAL HIGHWAY SYSTEM

|      | State    |          | County      |       |          | Local       |       |          | Total       |       |
|------|----------|----------|-------------|-------|----------|-------------|-------|----------|-------------|-------|
| Year | Arterial | Arterial | Nonarterial | Total | Arterial | Nonarterial | Total | Arterial | Nonarterial | Total |
| 2005 | 213      | 168      | 25          | 193   | 78       | 1,023       | 1,101 | 459      | 1,048       | 1,507 |
| 2035 | 211      | 190      | 0           | 190   | 84       | 1,047⁵      | 1,131 | 485      | 1,047⁵      | 1,532 |

<sup>&</sup>lt;sup>a</sup>Includes Interstate, United States, State Trunk and connecting highways under state jurisdiction.

Source: Wisconsin Department of Transportation and SEWRPC.

County trunk arterials should include all those routes which are intended to serve land uses of countywide importance and provide an intermediate level of traffic mobility, an intermediate level of land access service, and intercommunity system continuity. These county trunk arterials should in particular serve travel between the communities of Walworth County.

Local trunk arterials should include all those routes within the county which are intended to provide the lowest level of arterial traffic mobility, the highest degree of arterial land access service, and intracommunity system continuity. These local trunk arterials are intended to serve predominately travel within the communities of Walworth County.

#### Application of Jurisdictional Classification Criteria

The application of criteria for the jurisdictional classification required analysis of trip lengths to be served by each segment of the total arterial street and highway system, an inventory of existing and proposed land uses to be served by each segment of the arterial street and highway system, and the analysis of the operational characteristics, including traffic volume, of the arterial facilities. This procedure involved four major steps:

- The classification of each arterial facility in terms of trip service criteria,
- The classification of each arterial facility in terms of the land use criteria,
- The classification of each arterial facility in terms of forecast year 2035 average weekday traffic volumes, and
- The combining and refinement of these three sets of jurisdictional classification criteria and the application of the remaining operation characteristics criteria, including system continuity and facility spacing.

This resulted in a preliminary recommended year 2035 Walworth County jurisdictional highway system plan which was presented to the Walworth County Jurisdictional Highway Planning Committee for their review and consideration. The Committee approved the preliminary recommended year 2035 Walworth County jurisdictional highway system plan that is being presented to the public for its review and comment.

#### Preliminary Recommended Year 2035 Walworth County Jurisdictional Highway System Plan

The preliminary recommended year 2035 Walworth County jurisdictional highway system plan, as approved by the Walworth County Jurisdictional Highway Planning Committee, is shown on the Map 3. Map 4 shows the changes in jurisdictional responsibility that would need to occur to implement the preliminary recommended jurisdictional highway system plan over the next 25 years. Table 2 provides a comparison of the arterial and nonarterial street and highway mileage in Walworth County under existing year 2005 conditions and under the preliminary recommended year 2035 Walworth County jurisdictional highway system plan.

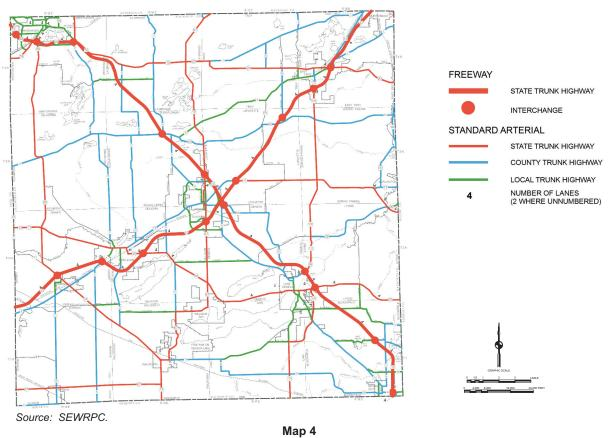
#### **NEXT STEPS**

Following the public informational meeting and public comment period, SEWRPC staff will prepare a record of the public comments received and present it to the Walworth County Jurisdictional Highway Planning Committee. The Committee would then consider whether any changes should be made to the preliminary recommended year 2035 Walworth County jurisdictional highway system plan based on the comments received, and potentially approve the final recommended year 2035 Walworth County jurisdictional highway system plan, which would contain any agreed to changes to the preliminary recommended year 2035 jurisdictional highway system plan. The final recommended year 2035 Walworth County jurisdictional highway system plan would then be forwarded to the Walworth County Board of Supervisors for their consideration and adoption. The final plan would be forwarded to the Southeastern Wisconsin Regional Planning Commission for its consideration and adoption as an amendment to the year 2035 regional transportation system plan.

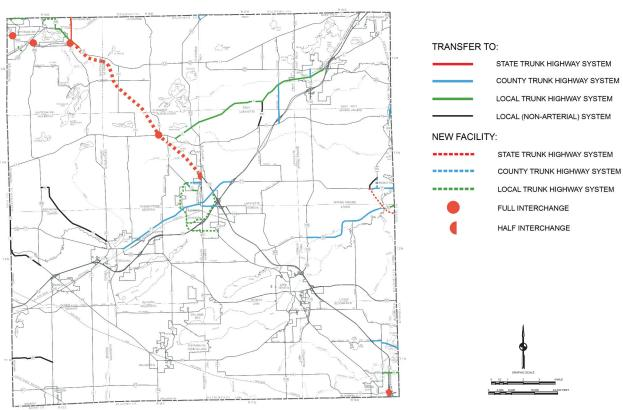
<sup>&</sup>lt;sup>b</sup>Does not include new nonarterial roadway constructed after existing year 2005.

Map 3

PRELIMINARY YEAR 2035 WALWORTH COUNTY JURISDICTIONAL HIGHWAY SYSTEM PLAN



# CHANGES IN JURISDICTIONAL RESPONSIBILITY UNDER THE PRELIMINARY RECOMMENDED YEAR 2035 WALWORTH COUNTY JURISDICTIONAL HIGHWAY SYSTEM PLAN



Source: SEWRPC.

#### PUBLIC INFORMATIONAL MEETING AND HEARING

You are invited to attend an upcoming public informational meeting and hearing on the Walworth County jurisdictional highway system plan. At the meeting, you can learn more about the plan, discuss it with Southeastern Wisconsin Regional Planning Commission staff, and provide comment on the plan.

If you are unable to attend the meeting, you can visit the plan website to view the information presented, request a briefing by project staff, or comment on the project. You can submit written comments via mail, e-mail, or fax through April 17, 2010.

Thursday, March 25, 2010, 5:00-8:00 pm Elkhorn Area High School, Auditorium

482 E. Geneva Street, Elkhorn

The public informational meeting will be conducted in an "open house" format, allowing you to attend at any time during the three-hour timeframe for the meeting. A short presentation will be made at 5:30 p.m. Attendees will have the opportunity to give oral comment during a public hearing in a "town hall" format following the presentation, or to a court reporter during the meeting, or written comments may be submitted.

The meeting location is handicapped-accessible. Persons with special needs are asked to contact the SEWRPC office at (262) 547-6721 a minimum of 48 hours before the meeting so that appropriate arrangements can be made regarding access or mobility, review or interpretation of materials, active participation, or submission of comments.

#### FOR MORE INFORMATION

Fax: (262) 547-1103

Website: www.sewrpc.org/walwjhsp Kenneth R. Yunker, Executive Director

E-mail: walwihsp@sewrpc.org

Southeastern Wisconsin Regional Planning Commission

(262) 547-6721

Mail: W239 N1812 Rockwood Dr. Ryan W. Hoel, Principal Engineer

P.O. Box 1607, Waukesha, WI 53187-1607 Southeastern Wisconsin Regional Planning Commission

WAUKESHA, WISCONSIN 53187-1607 PO BOX 1607 WAUKESHA, WISCONSIN 53187-1607 WAUKESHA, WISCONSIN 53187-1607

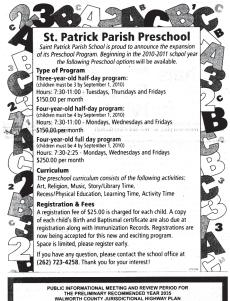
#### PAID NEWSPAPER ADVERTISEMENTS

### Men with ties to area take over America's Mattress



# in book benchmarking construction industry

A Delayam counterior and a measurement of the many included in a new took that helps consumers tell if a contractor is right for them and whether a company has the knowledge to professionally as the condition of the contract of the professionally as the condition of the contract of the



WALMORTH COUNTY JURISIONTONAL HIGHWAY PLAN
the qubit is invited to review and submit comments on the preliminary recommended year 2035
alwordh County jurisdictional highway system plan. The jurisdictional highway system plan has
o basic purposes. To live recommend the caparaty improvements on the arterial street and
jihway system needed to meet existing and future travel needs and slatte existing and potential
tive traffic congestion and safety professes, and 2) to recommend the level of government—
tile, county, or local—which should be responsible for each facility constituting the arterial
tile. The plan has been prepared for Walworth County if Southeastern Wisconstance Regional
presentatives from Walworth County and each city, village and town within the County.

informational meeting on the preliminary recommended year 2035 Walworth County social highway system plan will be held on Thursday, Matrich 25, 2010. Staff will be aw to preliminary the presentation will be made by staff at 3,0 pm. Onli comment in jumps a public hearing in a "town half" format following the presentation of to a court clump day meeting, or written comments may be submitted. The public informational thought on the county or written comments may be submitted. The public informational the comment of the county of the comment of the county of the county of the comment of the county of the coun

March 25, 2010, 5.00 p.m. to 8.00 p.m Auditorium, Elkhorn Area High School 482 E. Geneva Street Elkhorn, Wisconsin

etter describing this planning effort and additional information on the Walworth County onal highway system plan is available at the Commission's —www.seemp.cogi—from the Commission offices, or by calling (262) 547-6721 is account of the commission of the commi

with special needs are asked to contact the Commission offices a minimum of 48 hours in of the meeting date so that appropriate arrangements can be made. This may involve sit nobility, materials review or interpretation, question or comments, or other needs.



SUPPLIES LIMITED . NO RAIN CHECKS . SALE DATES: MAR. 17th - MAR. 23rd

**Delavan Enterprise** March 18, 2010

#### From the desk of...

### Consultants can offer dilemmas as well as solutions

Consultants can

There is an old joke that says the expert of any government meeting is the main of woman, here it is a consultant from the pick is that elected officials often inst the opinions of consultants to the than any staff member of even themselves when inaking important when it is a consultant is not expert with the same than any staff member of even themselves when in it is a consultant in the projects that our Information Projects that our Information Too is a consultant in the same that the projects that our Information Projects that our Information Too is consultant in the same that the same that



officer dilearmas as

finance managers and many obers.

BAVID
BREIT
Malworth County
Administrator

distort the results of any study to enhance their pio security or role in the organization.

Those who question the motives of staff, however, often overlosik more staff to consultant share to consultant so the motives of staff, however, often overlosik more staff to consultant share to see the consultant share to see the consultant share to see the search of how skilled or benevolent a consultant share to see the sin business, first and foremost, to make money.

There are a number of dimensions to this simple fact the search of the search o

an unpopular position.

Eventually, criticism of the Section of the Section of Section of the Section of Secti

stuly. Some may sincerely feel that additional data will yield such as will wise the same and th

#### Legislative update

### Steps toward a more retirement-friendly state



federal law.

The discrepancy may also the discrepancy may also the federal products for those truesting under the newly established federal tax guidelines. The bill deals with this issue as well, as retirees and those planning for retirement consider their options of which state to consider their options of which state to care. For most of use planning and preparing for retirement is an ongoing endeavor. In Wisconsin, though, many people nearing or in retirement have cause for concern.

declared Wisconsin an unfriendly place to retire based on its tax chimate, and the legislature meeds to act swiftly to change that image.

Slowly but surely.

1

00

2

C

lawmakers are recognizing what many have known all along, keeping retirees all along keeping retirees all wisconin Last session. Wisconin Last session and we took a small step toward to a small step toward toward to a small step toward tow

stables

stablishing roots, and giving back to communities, the state should reward those accomplishments, not punish them. Enacting retirement, and the stables are stables and the stables and the stables and maker retirement in Wisconstin more affordable and worry-free.

I am pleased the Legislature has the stables and they step in that a stable and they step in that the stables are stables and they step in that they are stables and they step in that they stable and they stable stable stables and and hopeful it is not the last step we take.

See Redse can be reached in Madison by calling toll was senator kelsies com. The opinions expressed here are his and not necessarily of this necessapper or Southern Lakes Newspapers LLC.







KindredHearts



The public is involved to review and support to the common to the present public is involved to review and submit comments on the preliminary recommended year 2035 Walworth Country jurisdictional highway system pinn. The jurisdictional highway system ginn has two basic purposes. In or ecommend the capacity improvements on the arterial street and highway system needed to meet assisting and subule raived needs and abatic existing and polential future traffic congestion and salleg professes, and 21 to recommend the level of government states country or local - which should be responsible for each facility constituting the variety and the professes and 21 to recommend the level of government states. The professes are supported to the professes and 21 to recommend the level of government states. The professes are supported to the professes and the professes are supported to the professes are supported to the professes and the professes are supported to the professes are sup

ubic informational measure usuary are each city, vilage and town within the County ubic informational meeting on the preliminary recommended year 2035 Walworth County did clinial highway system plant with be held on Thursday, Match 25, 2010 Salf will be available in open house for the present the present the presentation of the presentation of the presentation of the Annual Presentation of the presentation of the presentation of a count or during a public harming in a "town fail format following the presentation or a count order during the meeting or written comments may be submitted. The public informational fring will be held.

March 25, 2010, 5:00 p.m. to 8:00 p.m. Auditonum, Elkhorn Area High School 482 E. Geneva Street Elkhorn, Wisconsin

ewsletter describing this planning effort and additional information on the Walworth County sidictional highway system plan is available at the Commission's County soften—www.swept.cog'—from the Commission offices, or by calling (262) 547-6721 minission staff is available weekdays between 8 00 a.m. and 4 30 p.m. to meet with the pub to answer any questions concerning the pristrictional plan.

with special needs are asked to contact the Commission offices a minimum of 48 hours in of the meeting date so that appropriate arrangements can be made. This may involve sit mobility, materials roview or interpretation, question or comments, or other needs.

will be accepted through April 17, 2010, and can be provided in written or oral form at g, electronically via email or through the public comment page on the Walworth County at highway system plan webpage (www.sewrpc.org/walwjhsp), or by letter mailed to the

Southeastern Wisconsin Regional Planning Commission P.O. Box 1607
W239 N1812 Rockwood Drive Waukesha, Misconsin 53187-1607
Phone 282-54-7621
Fax: 282-54-7103
Email: watwijlaps@severpc.org





Type of Program
Three-year-old half-day program:
(children must be 3 by September 1, 2010)
Hours: 7:30-11:00 - Tuesdays, Thursdays and Fridays \$150.00 per month

Four-year-old half-day program: (children must be 4 by September 1, 2010) Hours: 7:30-11:00 - Mondays, Wednesdays and Fridays \$150.00 per month

Four-year-old full day program (children must be 4 by September 1, 2010) Hours: 7:30-2:25 - Mondays, Wednesdays and Fridays \$250.00 per month

#### Curriculum

The preschool curriculum consists of the following activities: Art, Religion, Music, Story/Library Time, Recess/Physical Education, Learning Time, Activity Time

#### Registration & Fees

A registration of even of \$25.00 is charged for each child. A copy of each child's Birth and Baptismal certificate are also due at registration along with Immunization Records. Registrations are now being accepted for this new and exciting program. Space is limited, please register early.

If you have any question, please contact the school office at (262) 723-4258. Thank you for your interest!



Elkhorn Independent March 18, 2010

### GOP chair announces candidacy for District seat occupied by Lothian

First Congressional District Republican Party Chairman Tyle Ray August also serves as the Congressional District August also serves as the Congressional District August also serves as the Chilan's chief-of-staff in his 23nd State Assembly District, and Chilan's chief-of-staff in his 23nd State Assembly District, and Chilan's criterient will Radison office. Lothian's criterient will backed the Sold conservative record of current Rep. Tom Lothian, who received the condition of the Chilan's criterient will be sold conservative record of current Rep. Tom Lothian, who received the condition of the Chilan's criterient will be sold conservative record of current Rep. Tom Lothian, who received the condition of the Chilan's criterient will be sold to conservative condition of current Rep. Tom Lothian, who received the condition of the Chilan's ch

#### Tyler August

and it would be my honor foil that my constituents will althous shoes." August stated in a press release. "I have had the privilege to work closely with Representative Lothian fighting to reduce our tax burden and eliminate unneedd regulations on our businesses; I want to encourage businesses to come of the minimate of the minimate

# Make your vote count!

Absentee voting is an easy option

SERVING THE GENEVA LAKE AREA March 18-19, 2010

Tuesday, April 6 is fast approaching and as a registered voter in the state of Wisconsin, you have the option to cast an absentee vote.

You do not have to offer a reason for opting to vote this way, so this is a good way for voters who have schedule conflicts, disabilities or just plain don't want to stand in line.

Wete by mail
Was onain' by-mail
Was onain' by-mail
Was onain' by-mail
voting allows anyone who is
eligible to vote to vote early.
You can requies a ballot be
mailed to you so you can
still participate in your local
elections.
If voter registration is
already registrated, you
will also need to registe
to vise before an absentee
ballot can be sent to you.
Voter registration is always
required to vote, either in
person or by absentee vote.

\$1699

\*26.99 Short Par on Cignrettes to the Common State Par on Cignrettes to the Ci

14.99 S44.99 caton 14.99 Winston Cigarettes 24.99 S44.99 carbo

Request a ballot in persi The Friday before the election is the deadline for mailing out an absentee ballot, but you can vote in person the day before an election.

Deadline for returning a bailot must be received by the municipal clerk no later than day of the election so that it can be delivered to the polling location by 8 p.m. For the April 6 election, you must submit the completed bailot by 5 p.m. Friday, April 2.

wine & champagne sp

### Upper Iowa University

If you want more...you are UIU!

We offer classes in Elkhom, Racine and Burlington at Gateway Technical College \*Evening, weekend classes
\*B.S. Degree in 13 exciting majors \*Maximum credits (up to 78 hours!) \*Financial Aid available \*Classes start every 8 week

For details call NOW

Elkhorn: (262) 741-8454 Racine: (262) 6197042



UPPER IOWA UNIVERSITY Established in 1857<sup>TM</sup>





#### First Rate Caregivers.

Exceptional Care.

> KindredHearts of Elkhorn 450 East Geneva Street Elkhorn, WI 53121 (262) 723-8400

KindredHearts





### Bill honoring prominent historian signed into law

State Representative Kim Hixson (D-Whitewater) attended a bill-signing attended by the bill-signing attended by the bill-signing attended by the bill-signing attended by the bill-signing attended bill-signing attended by the bill-signing attended b

intersection of County
Line Road as the "Stephen
Ambrose Memorial
Highway."
Hisson said it is
worthelide to pay tribute to
years 1890.
"After speaking with
members of Mr. Ambrose's
armly, it is clear that
this designation will be
a meaningful commemoration
for them." Hisson said.
be in recognition of
the significant literary
accomplishments of
Ambrose, who spent much
of his youth in the City of
Whitewater.
Whitewater in the City of
Whitewater in New
Orleans, consulting for the 1998 Steven
Spielberg movie "Saving Private Ryam," and
winning an Emmy Award for his production
of the television mini-series "Sand of
Brothers."

otners.

Ambrose, who dedicated his life to memorializing the citizen soldiers and band of brothers who fought for America's freedom, grew up in the Whitewater area. During his long career, he wrote numerous bestselling books such as "Band



PHOTO SUBMITTED Withbreamer Regular Governor Jim Doyle hands Rep. Kim Hixson (D-Whitewater) the pen he used to sign Assembly Bill 415, which designates a section of Highway 12 as the "Stephen Ambross Memorial Highway" in honor of the late Whitewater historian.

of Brothers, "Undaunted Courage" and 
"Critizen Soldiers."
"It is important that Wisconsin continues 
recognize the achievements of its 
reclaimed historian and his significant work 
to help us remember and appreciate the 
scarcifizes of the greatest generation."

This legislation will not require state 
funding, as all costs were covered by private. 
The bill had wide hipartisan support with 
rumerous area legislators signing on as cosponsors of the bill.

#### Meet the candidates for Walworth **County Circuit Court judge**

Independent, Chamber to host candidates' forum March 24

Independent, Charit.

The Elkhorn Independent and Elkhorn Area Chamber of Commerce are teaming up Wednesday, March 24 to host a candidates Form featuring the candidates Walworth County Circuit Court Branch IV independent of the County County County County Court Court County Co

IF YOU GO... IF YOU GO., What Candidates forum hosted pinity by the Elmon Independent and Elkinon Area Chamber of Commerce, setaturing candidates for Welworth County Circuit Court ludge When: Wednesday, March 24 from 8 to 8.30 p.m. Where: Elkhorn Area High School auditorium, 482 E. Geneva St. For more information: Call Maursen at (282) 723-2250

ner Auftforium, 482 E. Geneva k.

Jacobson retired as Elkhorn's city clerk hast year after more controlled to the control of t

tes' forum March 24
tical candidates at 7:15 pm.
These wishing to attend are asked to show up by 6 pm. in order to allow government students from Elikhom Arca High School to begin taking questions for candidates on attending are encouraged to send questions prior to the event by e-mailing maureenva@souther nishenewspapers com or snail milements with the southern statement of the

#### Bills for raw milk sales gets Union support

Consumers and dairy farmers are should be allowed to make on the person all rights in this matter. Van Ruden sid at a joint state Senate-Assembly Agriculture Committee meeting in Eau Claire. According to Von Ruden, on-farm raw milk sales should be allowed to make with the continued and Assembly legislation about the transactions. "There's an inherent issue of personal rights in this matter," Von Ruden sid." If someone wants to consume raw milk, that person should be allowed to do do make the raw found in the many continued to the continued and Assembly legislation about the transactions. "There's an inherent issue of the Personal rights in this matter," Von Ruden sid. "If someone wants to consume raw milk, that person should be allowed to do do make the continued and the continued and the continued to the conti

Upper Iowa University

# Whitewater **SERVICE DIRECTORY**



WHITEWATER REGISTER

CLINICAL CHIROPRACTIC.COM 472-9115





(up to 78 hours!) \*Financial Aid available \*Classes start every 8 week For details call NOW

We offer classes in Elkhorn. Racine and Burlington at Gateway Technical College \*Evening, weekend classes \*B.S. Degree in

13 exciting majors \*Maximum credits

transfer from Gateway

Elkhorn: (262) 741-8454 Racine: (262) 619-7042



### PUBLIC INFORMATIONAL MEETING AND REVIEW PERIOD FOR THE PRELIMINARY RECOMMENDED YEAR 2035 WALWORTH COUNTY JURISDICTIONAL HIGHWAY PLAN

mational meeting on the preliminary recommended year 2035 Walworth County highway system plan wile benid on Thursdey, March 29, 2010, Staff wile be available locale format from 500 p.m. to 800 pm to in olivability preview any questions and consideration of the staff of the a public hearing in a from that format following the presentation or to a court give meeting, or written comments may be submitted. The public informational


March 25, 2010, 5:00 p.m. to 8:00 p.m. Auditorium, Elkhorn Area High School 482 E. Geneva Street Elkhorn, Wisconsin

ter describing this planning effort and additional information on the Walworth County hal highway system plan is available at the Commission's www.severp.com/—from the Commission offices, or by calling (262) 547-6721, on stall it available weeklyds beloviers 8:00 a.m. and 4:30 p.m. to meet with the public were any questions concerning the jurificational plan.

cial needs are asked to contact the Commission offices a minimum of 4 eeting date so that appropriate arrangements can be made. This may in materials review or interpretation, question or comments, or other needs

will be accepted through April 17, 2010, and can be provided in written or oral for g, electronically via email or through the public comment page on the Walworth C al highway system plan webpage (www.sewrpc.org/walwijhsp), or by letter mailed vidrase:

way sydem pian wengpaga (www.semj.org/mem.en/).
Southeastern Wisconsin Regional Planning Commission
P.O. 180 x 1807
W239 M1812 Rockwood Drive
Waukesha, Wisconsin 53187-1807
Phone: 282-547-6721
Fax: 282-447-1103
Emil: wenkylspagiswerp.c.org



Whitewater Register March 18, 2010

Entity State 1 and 1 and

International House in the law law of Wine & Cheese

Chess champ

East Troy High School chess champion Nathan Wells (left) contemplates his next move during the title match against Sam Saelan last week.

of Wine & Cheese

Everyday Specials

ABSOLUT Yodka

CAPTAIN MORGAN

Spicad Ram

CROWN ROYAL Whiskey

DEWARS White Label Sooich

EFFEN Yodia: a war war of the control of the contr

### **Girl Scouts to hold Hygiene Drive at East Troy Expo**

Girl Scout Troop 4148 will be holding a Hygiene Drive during the East Troy Area (Attendees that bring a products such as shampoo, of Chamber of Commerce Expo Troy Food Pantry will receive not started, where 10 The arrifle ticket to work of 10 Stories and the Stories will be colsies.

The troop said its goal was to Product Stories with hygiene product for the East Troy Food Pantry will receive state and shaving cream, etc. The donated tiens will be delivered to the East Troy Food Troop said its goal was to Product Stories and Stories will be delivered to the East Troy Food Troop said its goal was to Product Stories and Stories will be delivered to the East Troy Food Troop Stories and Stories will be delivered to the East Troy Food Troop Stories and Stories will be delivered to the East Troy Food Troop Stories and Stories will be delivered to the East Troy Food Troop Stories and Stories will be delivered to the East Troy Food Troop Stories and Stories will be delivered to the East Troy Food Troop Stories and Stories will be delivered to the East Troy Food Troop Stories and Stories will be delivered to the East Troy Food Troop Stories and Stor

#### LEGAL NOTICES

#### STATE OF WISCONSIN CIRCUIT COURT WALWORTH COUNTY

First Rate Cares Start Complement of the Start Complem

Walson Watch

ST DAND GRAVES

Walson To Court Steel

This Document was Proplated by
Man J Cam

The Document was Proplated by
Man J Cam

Man J Cam

Sale Bar No Court St.
Sules Bar No Court St.
Sole B

(Published in Elikhorn Independent, Whitewater, Register March 18, Walworth/Fortana Times and East Troy News March 19, 2010 WNAXLP - 272740)



KindredHearts



If you have any question, please contact the school office at (262) 723-4258. Thank you for your interest!

### PUBLIC INFORMATIONAL MEETING AND REVIEW PERIOD FOR THE PRELIMINARY RECOMMENDED YEAR 2035 WALWORTH COUNTY JURISDICTIONAL HIGHWAY PLAN

March 25, 2010, 5:00 p.m. to 8:00 p.m Auditorium, Elkhorn Area High School 482 E. Geneva Street Elkhorn, Wisconsin

escribing this planning effort and additional information on the Walworth County ighway system plan is available at the Commission's sewpic orgi- from the Commission offices, or by calling (282) 547-8721. It all is available weekdays between 8 00 a m and 4 30 p m. to meet with the pub any questions concerning the jurisdictional plan.

Southeastern Wisconsin Regional Planning Commission P.O. Box 1607
W239 H1812 Rockwood Drive Waukesha, Wisconsin S187-1607
Phone: 282-547-5103
Email: watwiylas-gaeverpc.org



**East Troy News** March 19, 2010

# 'Ancient Artifacts, Timeless Treasures'

Dead Sea Scroll exhibit brings ancient history to southeastern Wisconsin

By Christine Lopella seems 19.


Some 19.

The Milwaukee Public Museum 19.

Most of the scribts and the language. A male of such was discussed and in the language of the scribt operated with they were discovered with language of the langua

COUNTEST WILLIAM TO THE MILITARY PRINCE VIDENCE AND THE MINERAL PRINCE AND THE MINERAL PRI

eem at 800 W. Wells St. The exhibit on special Studies, Directory and Friday from the con-trol of the control of the con-trol of the con-trol of the control of the con-trol o





B



WALWORTH COUNTY JURSDICTONAL HIGHWAY PLAN

while is invited to review and submit comments on the priminary recommended year 2035

orth County jursdictional highway system plan. The jursdictional righway system plan has

ease purposes. I July recommend the capacity improvements on the adrenal steet and

any system needed to meet existing and future travel needs and abute existing and potential

rathic congestion and astely proclems, and 2 to recommend the level of government—

county, or local—which should be responsible for each facility constituting the arterial

county or local—which should be responsible for each facility constituting the arterial

governments—and any other processing the processing of the processing of

March 25, 2010, 5:00 p.m. to 8:00 p.m. Auditorium, Elkhorn Area High School 482 E. Geneva Street Elkhorn, Wisconsin

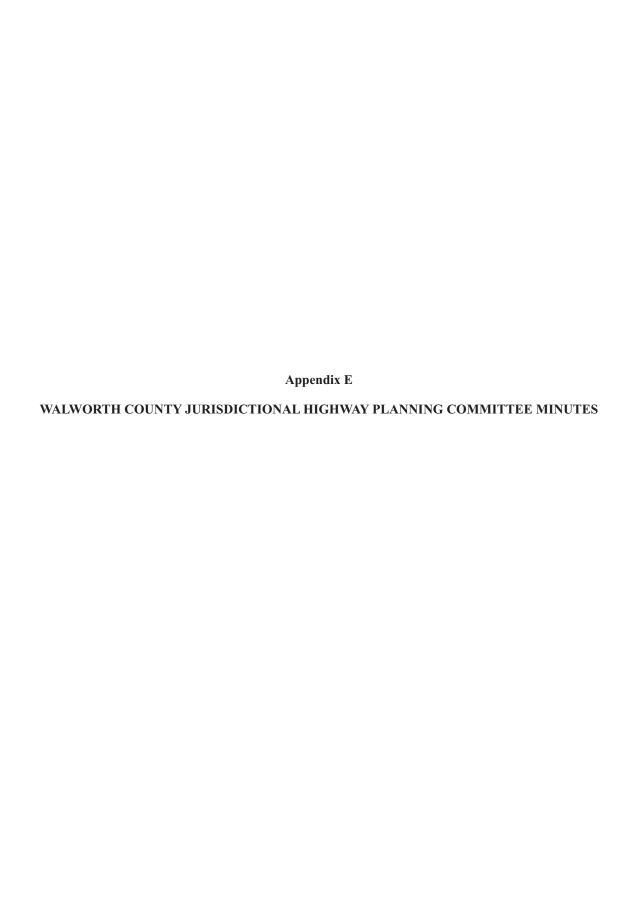
cribing this planning effort and additional information on the Walworth County way system plan is available at the Commission's swpc.pdf—from the Commission offices, or by calling (262) 547-6721. syeth.care is available weekdays between 8 00 a.m. and 4 30 p.m. to meet with the public y counstiens concerning the jurisdictional plan.

Southeastern Wisconsin Regional Planning Commission P.O. Box 1607
W239 H1812 Rockwood Drive Waukesha, Wisconsin S3187-1607
Phone: 282-547-6721
Fax: 282-547-1103
Email: walwylisp@sewprc.org



If you have any question, please contact the school office at (262) 723-4258. Thank you for your interest!

Walworth Fontana Times/Reporter March 19, 2010



#### Appendix E-1

# MINUTES OF THE FIRST MEETING OF THE WALWORTH COUNTY JURISDICTIONAL HIGHWAY PLANNING COMMITTEE: APRIL 9, 2009

#### Minutes of the First Meeting of the

#### WALWORTH COUNTY JURISDICTIONAL HIGHWAY PLANNING COMMITTEE

DATE: April 9, 2009

TIME: 3:00 p.m.

PLACE: Jury Assembly Room (Room 1080)

Walworth County Judicial Center Walworth County Lakeland Complex 1800 County Trunk Highway NN

Elkhorn, Wisconsin

| Members Present                       |   |
|---------------------------------------|---|
|                                       | Director of Public Works, Walworth County         |
| Chairman                              |   |
|                                       | Executive Director, SEWRPC                        |
| Secretary                             | Executive Director, SE WKI C                      |
| <u> </u>                              | Chair, Town of Troy                               |
|                                       | Superintendent of Public Works, Village of Darien |
| (Representing Robert Metzner)         | Superintendent of 1 done works, vinage of Darien  |
|                                       | Director of Public Works, City of Whitewater      |
| (Representing Kevin M. Brunner)       |   |
|                                       | County Board Supervisor, Walworth County          |
| (Representing Jim Van Dreser)         |   |
|                                       |   |
| (Representing Ron Fero)               | Citizen, Town of Wintewater                       |
|                                       | Administrator, City of Lake Geneva                |
|                                       | State Program Engineer, Southeast Region,         |
| (Representing Dewayne J. Johnson)     | Wisconsin Department of Transportation            |
| · · · · · · · · · · · · · · · · · · · |   |
|                                       |   |
|                                       |   |
|                                       |   |
| <i>3</i>                              |   |
|                                       |   |
|                                       |   |
|                                       |   |
| Guests and Staff Present              |   |
| Barbara H. Arnold                     |   |
| Robert Arnold                         | Citizen   |
| Chad Barrett                          |   |
| David Bretl                           |   |
| Paige Cromey                          | Citizen   |
| Tracy Cromey                          |   |
| Marc Dennison                         |   |
| Ted R. Dobrick                        | Citizen   |
| Patricia Eklen                        |   |

| Citizen  |
|--|
|  |
|  |
|  |
|  |
| Principal Engineer, SEWRPC                             |
| County Board Supervisor, Walworth County               |
| Highway Foreman, Town of Bloomfield                    |
|  |
|  |
|  |
| Citizen  |
| Superintendent of Streets/Forestry, City of Whitewater |
|  |
| Highway Coordinator, Department of Public Works,       |
| Walworth County  |
|  |
| County Board Supervisor, Walworth County               |
|  |
| Public Works Supervisor, Town of Darien                |
| Citizen  |
| Village Trustee, Village of Darien                     |
|  |
|  |

#### **ROLL CALL AND INTRODUCTIONS**

Chairman Crawford called the meeting of the Walworth County Jurisdictional Highway Planning Committee to order at 3:00 p.m. Attendance was taken by circulating a sign-in sheet for signature and a quorum was declared present. He then asked the Committee members and staff present to introduce themselves.

#### **APPROVAL OF THE APRIL 18, 2006, MINUTES**

Chairman Crawford indicated that the next item on the agenda was the consideration and approval of the minutes for the previous Committee meeting held on April 18, 2006. The minutes were approved as written on a motion by Mr. Monroe, seconded by Mr. Redenius, and carried unanimously by the Committee.

# REVIEW OF PRELIMINARY DRAFT OF CHAPTER I, "INTRODUCTION," OF SEWRPC PLANNING REPORT NO. 15, $2^{ND}$ EDITION, "A JURISDICTIONAL HIGHWAY SYSTEM PLAN FOR WALWORTH COUNTY"

Chairman Crawford asked Mr. Yunker to briefly present the preliminary draft of Chapter I, "Introduction" of SEWRPC Planning Report No. 15, 2<sup>nd</sup> Edition, "A Jurisdictional Highway System Plan for Walworth County". Mr. Yunker stated that the Walworth County jurisdictional highway system plan will provide a review and reevaluation, and recommendations as to which level and agency of government should have jurisdictional responsibilities for each segment of arterial street and highway in Walworth County. Mr.

Yunker further stated that the jurisdictional highway system plan will also provide a review, as requested by the Committee and Washington County local governments, of specific functional highway improvements—arterials to be widened and new arterials—recommended in the year 2035 regional transportation system plan.

The preliminary draft of Chapter I, "Introduction" of SEWRPC Planning Report No. 15, 2<sup>nd</sup> Edition, "A Jurisdictional Highway System Plan for Walworth County," was approved on a motion by Mr. Logterman, seconded by Mr. Mangold, and carried unanimously by the Committee.

#### REVIEW OF PRELIMINARY DRAFT OF CHAPTER II, "EXISTING AND PLANNED WALWORTH COUNTY ARTERIAL STREET AND HIGHWAY SYSTEM," OF SEWRPC PLANNING REPORT NO. 15, 2<sup>ND</sup> EDITION, "A JURISDICTIONAL HIGHWAY SYSTEM PLAN FOR WALWORTH COUNTY"

Chairman Crawford asked Mr. Yunker to review the preliminary draft of Chapter II, "Existing and Planned Walworth County Arterial Street and Highway System" of SEWRPC Planning Report No. 15, 2<sup>nd</sup> Edition, "A Jurisdictional Highway System Plan for Walworth County". Mr. Yunker noted that this chapter presents the planned arterial street and highway system within the County. Mr. Yunker further noted that the functional improvement plan presented in this chapter consists of the capacity improvements recommended in the year 2035 regional transportation plan. He added that this chapter will also include an analysis of specific functional improvement issues and potential plan changes that have been requested by the Committee and Walworth County local governments which will be presented to the Committee at a subsequent meeting for its consideration and approval. Mr. Yunker stated that the jurisdictional classification recommendations presented in the chapter are based on the year 2020 jurisdictional highway system plan for Walworth County. The following comments were made during and following the presentation of the preliminary draft chapter:

1. Mr. Mangold asked whether the current jurisdictional highway system plan shown in the chapter reflected the jurisdiction transfers agreed to by the Wisconsin Department of Transportation and the Town of Lyons for STH 36 and Walworth County for STH 11 between the planned Burlington bypass currently under construction and the Racine County line. Mr. Yunker responded that the Commission staff would contact the Wisconsin Department of Transportation to ensure that the current jurisdictional highway system plan map reflects the planned jurisdiction of STH 11 and 36 between the Burlington bypass and the Racine County line.

[Secretary's Note: Following the meeting, the Wisconsin Department of Transportation indicated that in 2005 the Wisconsin Department of Transportation and the Town of Lyons entered into a jurisdictional transfer agreement for the existing segment of STH 36 between the planned Burlington bypass and the Racine County line to be transferred to the Town of Lyons following the resurfacing of this segment of STH 36 by the Wisconsin Department of Transportation. The Wisconsin Department of Transportation also indicated that in 2004 the Department and Walworth County entered into a jurisdictional transfer agreement for the existing segment of STH 11 between the planned Burlington bypass and the Racine County line to be transferred to Walworth County following the completion of the relocation of CTH DD and the resurfacing of this segment of STH 11 by the Wisconsin Department of

Transportation. These planned transfers were included on the current jurisdictional highway system plan map provided in Chapter II.]

- 2. In regards to the request for Commission staff to reconsider the existing and planned County jurisdiction of CTH H in the City of Lake Geneva, Mr. Jordan stated that the City of Lake Geneva and Walworth County completed the jurisdictional transfer of CTH H between STH 50 and STH 120. Mr. Yunker stated that the current jurisdictional highway system plan provided in Chapter II reflects the recent jurisdictional transfer of CTH H.
- 3. Ms. Mathews asked what has been proposed for the planned extension of the USH 12 freeway. Mr. Yunker responded that the regional transportation plan and Walworth County jurisdictional highway system plan currently recommends an extension of the USH 12 freeway on new alignment between the Cities of Elkhorn and Whitewater. He further responded that one of the specific functional issues that Commission staff will be analyzing, which will be presented to Committee members for their consideration and approval, is whether the planned extension of the USH 12 should remain on the plan, or as an alternative, whether the widening of the existing USH 12 route to provide four traffic lanes should be recommended.
- 4. Mr. Redenius stated that the Town of Richmond had provided input on the planned off-street bicycle paths within the Town during the preparation of the Walworth County comprehensive plan, and asked whether the planned system of off-street bicycle paths would be included in the jurisdictional highway system planning effort. Mr. Yunker responded that the minutes would include a discussion on the planned system of off-street bicycle paths.

[Secretary's Note: During the comprehensive planning process, five towns—LaFayette, Richmond, Spring Prairie, Troy, and Whitewater--indicated that they are opposed to certain segments of the off-street bicycle path system proposed in the regional plan. The segments to which they are opposed are identified on a map in the transportation element of the comprehensive plan draft report. The text of the comprehensive plan tentatively approved by the Walworth County Smart Growth Technical Advisory Committee indicates the following:

"After considering the opposition of the aforementioned towns to segments of the off-street bicycle path system proposed in the regional plan, the Walworth County Smart Growth Technical Advisory Committee recommended that plan Map XII-4 be adopted only as a longrange plan, noting the objections of the affected towns. In some cases, the affected town prefers not to have a bike trail. In others, the affected town questions the proposed location of the trail, but may not object to having a trail if the siting is changed. The inclusion of the map is not intended to establish a definite location or layout for the trails shown. If construction proceeds on a given trail, its location will have to be determined with more specificity than is now possible. The recommendation is made with the specific understanding that the rightsof-way or easements for the trails will not be acquired by eminent domain proceedings or by dedications required as a condition of plat approval or as a condition of any other zoning action. Local municipalities shall have final approval of any bike trail plan.

"The Committee further recommended that the Walworth County Park Committee and Public Works Committee consult with affected towns in revising and refining the plan for bicycle trails."

It should be noted that the off-road bicycle path system recommended in the regional transportation plan is based on the off-street recreational trail system recommended in Walworth County park and open space plan. It is the Commission staff's understanding that the Walworth County will consider amending the off-street trail system recommended in the County park and open space plan in the coming months, taking into account the town concerns raised in the comprehensive planning process. Any such changes could then be incorporated into the regional transportation plan, which is scheduled for routine review and potential amendment in 2010.

Given these arrangements, the Walworth County jurisdictional highway system planning effort will not include a review of the planned system of off-street bicycle paths.]

- 5. Ms. Cromey asked when a decision would be made on whether the planned extension of the USH 12 freeway would remain on the plan, and asked what the expected timeframe would be for implementation. Mr. Yunker responded that the Walworth County jurisdictional highway planning effort would be completed over the next year. He further responded that the Committee would meet two or three more times to consider and approve additional chapters of the Walworth County jurisdictional highway system plan. Mr. Yunker stated that following approval of the jurisdictional plan by the Committee, the plan would be forwarded to the Walworth County Board of Supervisors for their consideration and adoption, and then forwarded to the Southeastern Wisconsin Regional Planning Commission for consideration and adoption of the plan as an amendment to the regional transportation plan. Mr. Yunker noted that the timing and scope of implementation of any improvement to USH 12, whether it is the extension of the USH 12 freeway or the widening of the existing route of USH 12 to four traffic lanes, will ultimately be decided by the Wisconsin Department of Transportation based upon the need for the reconstruction of existing USH 12 and local support. Mr. Yunker stated that it would likely be several years before a major improvement on USH 12 is initiated, and even when it is initiated, it would likely be an additional 10 years to take the project from preliminary engineering through construction. Mr. Longtin added that the Wisconsin Department of Transportation currently has no plans for any major improvement to USH 12, and that it would take strong County and local support in order for the Department to prioritize any major project for implementation.
- 6. Mr. Waite stated that the planned extension of the USH 12 freeway has been officially mapped for over 40 years, which has affected the property owners with land along the route when property is sold or built upon within the mapped right-of-way. Mr. Waite added that this has been unfair to these property owners with the expansion not being built in that time. Mr. Wallem suggested that the Wisconsin Department of Transportation either purchase the right-of-way within the officially mapped corridor or demap the route. Mr. Yunker responded that the Committee will be carefully considering this issue as part of the jurisdictional planning effort, and that these concerns would be considered by the Committee when making the recommendation of whether the planned expansion of the USH 12 freeway remains on the plan, or whether to instead

propose the widening of the existing route of USH 12 between the Cities of Elkhorn and Whitewater.

7. Mr. Arnold suggested that the Committee recommend the removal of the planned extension from the plan, and instead recommend the widening of the existing route of USH 12. Mr. Arnold stated that the implementation of the planned extension along the officially mapped route would require the removal of many existing homes, particularly within the existing subdivision located southwest of Silver Lake. He also questioned whether the extension of the USH 12 freeway would be able to be funded in the near future with the Wisconsin Department of Transportation reconstructing IH 94 between the Mitchell Interchange and the Wisconsin-Illinois state line, and based on the planned improvement to IH 90/39 between Wisconsin-Illinois state line and Madison not being able to be implemented until after 2015 because of other major projects currently planned for implementation, as reported in an article in the Janesville Gazette published on October 21, 2008 (see attachment A). Mr. Arnold stated that though a USH 12 bypass is planned to be constructed around the Village of Richmond in Illinois, it is unlikely that the Illinois Department of Transportation will ever complete the freeway between IH-90 and the Wisconsin-Illinois state line. In addition, Mr. Arnold questioned the need for the planned extension when the existing USH 12 freeway between Pell Lake Drive and the Wisconsin-Illinois state line has an existing and forecast year 2035 average weekday traffic volumes that are about 20 percent and 50 percent, respectively, of the design capacity of the four lane freeway facility on USH 12, as reported in Attachment A of the minutes for the Committee's April 18, 2006, meeting. Mr. Arnold also stated that the existing route of USH 12 should be improved instead of constructing the planned USH 12 extension to preserve farmland and the rural character of the area. Mr. Arnold indicated that residents within the Town of Sugar Creek have signed two petitions against the extension of the USH 12 freeway between the Cities of Elkhorn and Whitewater (see Attachments B and C). Mr. Yunker responded that at 50 percent of the design capacity for a four traffic lane freeway, the existing segment of the USH 12 freeway would be carrying about 30,000 vehicles per average weekday exceeding the design capacity of a divided four traffic lane surface facility—27,000 vehicles per average weekday—which is proposed for the existing route of USH 12 as an alternative to the extension of USH 12 freeway. He added that freeways have a higher design capacity because they have higher travel speeds, superior vertical and horizontal alignments, and greater access control than a divided four travel lane surface arterial. Mr. Yunker stated that the advantages and disadvantages to both the planned extension of the USH 12 freeway and the use of the existing route of USH 12 will be analyzed by Commission staff, including estimating costs and impacts to environmentally sensitive areas, agricultural lands, and residences and businesses for each alternative.

[Secretary's Note: Following the meeting, Mr. Arnold provided Commission staff with a copy of the Janesville Gazette article, the two signed petitions, and the plat of right-of-way required for the planned extension of USH 12.]

- 8. Ms. Mathews asked if the guests present at the meeting could be given notice for the next meeting. Mr. Yunker responded that the agenda to the next Committee meeting will be sent to each guest by mail or e-mail.
- 9. Mr. Schiffleger noted that elections were held on April 7, 2009, which might affect some of the elected officials that are members of the Committee. Mr. Yunker stated that prior to the next meeting, Commission staff will contact the newly elected officials to ask whether they would like

to be a member of the Committee, or if not, to designate a representative. Mr. Yunker added that it would be assumed that any technical staff, such as Director of Public Works, from those communities with a new chief elected official would continue to be on the Committee.

#### DETERMINATION OF NEXT MEETING DATE AND LOCATION

The next meeting of the planning committee was tentatively scheduled for June 4, 2009, at 2:00 p.m. at the Walworth County Judicial Center.

[Secretary's Note: Following the meeting, the meeting was rescheduled to July 16, 2009, at 2:00 p.m. at the Walworth County Judicial Center.]

#### **ADJOURNMENT**

There being no further business to come before the Committee, the meeting was adjourned at 4:13 p.m. on a motion by Mr. Monroe, seconded by Mr. Mangold, and carried unanimously by the Committee.

Respectfully submitted,

Kenneth R. Yunker Secretary

#144766 v1 - JHSP 2035 Wal Co First Meeting KRY/RWH/mlh/kr 06/13/2009

# Project to widen Interstate 90/39 to three lanes

## Local meeting seeks comments from residents

#### By Kayla Bunge

kbunge@gazettextra.com

#### **JANESVILLE**

Rock County residents will have two opportunities to learn more about a plan to reconstruct a 45.5-mile stretch of Interstate 90/39 from Madison to the Illinois state line, including the addition of a third lane in each direction and modification of interchanges.

"It's—in general terms—time to upgrade," said DOT project manager Larry Barta. "Traffic on that stretch has steadily increased where four lanes won't be handling it for much longer."

Traffic is expected to continue increasing over the next 20 years, particularly as Illinois expands its toll way to six lanes, he said.

The cost of the project is estimated at \$715 million. Barta said funding for major projects is "pretty well spoken for" through 2015. But as soon as funding is available, the project will be constructed in segments over about five years, he said.

Barta said the DOT plans to divert traffic across the median so four lanes of traffic can safely operate on one side of the Interstate while the other side is being reconstructed.

Planned improvements include:

#### Janesville area

- Highway 11 bypass/Avalon Road: Interchange ramps will be adjusted to give motorists enough distance to accelerate and decelerate.
- Highway 11/Racine Street: The interchange will be reconstructed, and signals will be installed on the ramps.

#### **IF YOU GO**

What: Public information meetings about proposed improvements to Interstate 90/39 between Madison and the Illinois state line

**When:** 4:30-7 p.m. Thursday and 4:30-7 p.m. Tuesday. Oct. 28.

Where: The Thursday meeting is in the Marshall Middle School cafeteria, 25 S. Pontiac Drive, Janesville. The Tuesday meeting is in the Edgerton Public Library main conference room, 101 Albion St., Edgerton.

Information: Larry Barta, (608) 246-3884 or larry.barta@dot.state.wi.us.

Highway 14/Highway 26: The existing interchanges will be reconstructed. A new four-lane underpass will be constructed to connect Pontiac Drive and Deerfield Drive. Noise wall barriers will be constructed between Highways 14 and 11.

#### **Janesville to Madison**

- Highway 59: The interchange will be reconstructed. A park-and-ride lot also is planned.
- Highway 51/Highway 73: The interchange will be reconstructed. Highways 51 and 73 will be reconstructed as fourlane divided roadways in the interchange area.
- Highway 51: The interchange will be updated.
- County N: The interchange will be maintained, and County N will be reconstructed as a four-lane divided roadway in the interchange area.
- Highway 12/18 (Madison beltline): The interchange will be reconfigured.

#### **Beloit area**

- Interstate 43: The cloverleaf interchange will be reconstructed
- County S/Shopiere Road:
  The interchange will be reconstructed, and County S will be expanded to a four-lane divided roadway in the interchange area

#### **Attachment B**

#### PETITION

The undersigned residents and/or land owners of the Town of Sugar Creek, Walworth County, Wisconsin, hereby petition Walworth County, Wisconsin, and the Wisconsin Department of Transportation to make no proposed conceptual line or recommendation for any extension of U.S. Highway 12 through the Town of Sugar Creek toward the City of Whitewater in any Walworth County Jurisdictional Highway Plan or Smart Growth Plan to the year 2035, and to delete PROJECT T 04-I (20), (which dates back to the 1960s), from the records.

| NAME                    | ADDRESS                               | DATE    |
|-------------------------|---------------------------------------|---------|
| Ja Hall 3 Laura Charles | MINTER BEDERREY RI                    | 4-26-17 |
| Laure Hayland           | WSGOL Baback Rd<br>Elkhorn, WI 53/21  | 4-6-09  |
| 7/WILCAN                | W3640 Balxack                         | 1.6.09  |
| ha lite                 | WELLER WE ESTEL                       | 4-6-09  |
| Cherry Coats            | 415(197) Earcock                      | 4-4-69  |
| Sextom Noth             | W 5676 Babcock Pr<br>Elkham, WI 53121 | 4-5-09  |
| stoot Mag               | EXHEN WISSIA                          | 4/6/09  |
| Mercido Magrox          | W5185 Balsock<br>Ellhorn W1 5317      | 4.4.09  |
| Kaly Bran               | Lasting Robrock                       | 460     |
| Jahr B                  | WJ679 Bakery<br>Elkhorn WI 53121      | 4/6/09  |
| 1                       |                                       |         |

#### PETITION

The undersigned residents and/or land owners of the Town of Sugar Creek, Walworth County, Wisconsin, hereby petition Walworth County, Wisconsin, and the Wisconsin Department of Transportation to make no proposed conceptual line or recommendation for any extension of U.S. Highway 12 through the Town of Sugar Creek toward the City of Whitewater in any Walworth County Jurisdictional Highway Plan or Smart Growth Plan to the year 2035, and to delete PROJECT T 04-I (20), (which dates back to the 1960s), from the records.

| NAME 7                | ADDRESS                                  | DATE    |
|-----------------------|--|---------|
| NAME                  | W5673 Bobcock<br>Elkhom WISSIZI          | 4-5-09  |
| Rebecca Doshave       | W5.73Balococh<br>Elkhovn WL5319          | 4-10-09 |
| Carlos Ostiz          | N6656 Maple<br>Elkhorn, WI 53121         | 4-6-09  |
| If Sinnesman          | N5584 Magnohu DL<br>AKhoen WI 53121      | 4-6-05  |
| Circly Cotes          | N5594Maynolic Dr.<br>FUKNOM, WE 53121    | 4-6-09  |
| Ban Homm              | ELHORN -3 SAJA                           | 4-6-09  |
| Julio Rgren, Resemble | 5618 Canary<br>Celinian 53121            | 4/6/09  |
| Matilda B Meron       | W5622 Canary<br>ElKhorn WI 53/21         | 4/6/09  |
| DAVID Bullin          | 60 7521 Canon 1201<br>Eletor 100 53121   | 4/6/09  |
| Marie Bullman         | n WS621 Canary Rd<br>Elkhorn W. J. 53121 | 4/10/09 |

#### PETITION

The undersigned residents and/or land owners of the Town of Sugar Creek, Walworth County, Wisconsin, hereby petition Walworth County, Wisconsin, and the Wisconsin Department of Transportation to make no proposed conceptual line or recommendation for any extension of U.S. Highway 12 through the Town of Sugar Creek toward the City of Whitewater in any Walworth County Jurisdictional Highway Plan or Smart Growth Plan to the year 2035, and to delete PROJECT T 04-I (20), (which dates back to the 1960s), from the records.

| NAME            | ADDRESS                              | DATE      |
|-----------------|--------------------------------------|-----------|
| James Barrmann) | W5661 Bag- ock                       | xd 4-5-09 |
| Pakint O Duf    | W. Sugs Baleach fol<br>Elkhorn Wis   | 4-5-09    |
| Abour chelle    | Celeberto SD.                        | 4-5-09    |
| Leave Stosal    | ugelez harach                        | 4/5/05    |
| LANCE CRONNEY   | WEBS9 BABGEK RD                      | 45/09     |
| Tracy Gomey     | W5639 Rabbook Rd<br>Elkhorn WI 53124 | 4/5/09    |
| Milantel        | W5627 Babrock Rd.                    | 4-5-09    |
| HALL            | W5427 Babrock Rd.<br>Elkhan wz 53121 | 4-5-69    |
| MATER           | WS632 BABCOCKE                       | 4/5/09    |
| With &          | W8632 Ba bear                        | 4/8/89    |
|                 |                                      |           |

#### PETITION

The undersigned residents and/or land owners of the Town of Sugar Creek, Walworth County, Wisconsin, hereby petition Walworth County, Wisconsin, and the Wisconsin Department of Transportation to make no proposed conceptual line or recommendation for any extension of U.S. Highway 12 through the Town of Sugar Creek toward the City of Whitewater in any Walworth County Jurisdictional Highway Plan or Smart Growth Plan to the year 2035, and to delete PROJECT T 04-I (20), (which dates back to the 1960s), from the records.

| NAME             | ADDRESS                                 | DATE   |
|------------------|---|--------|
| Michelle Borrman | n wslad Babacak Rd<br>Elkhorn, wi 53121 | 4-5-09 |
| Lynn Kerkman     | W5698 Babcock Rd<br>Bukhas W7 53121     | 4-5-09 |
| Brown Sour       | 6.5601 Babeak Rd,<br>Elknon WI 53121    | 4-5-27 |
| LAZURO Y CACBO   | ELEBON OF YELL                          | 4.5.0  |
| Sherry Mathews   | Elkhorn Wi 53121                        | 4-5-09 |
| Wayne Mathous    | West Babach                             | 145.09 |
| Kathe Barreft    | Wole's babacek Rd. Elkhom, with 5812/   | 4509   |
| In Bus           | WEUE BONCON AT                          | 4-1-09 |
| Dan Spectrer     | WS618 Bedack Dr<br>Ellhon, I # S3141    | 4/5/09 |
| Krusten L. North | W 5676 Robinde Dr<br>Elkhorn, WI 53121  | 4/5/09 |
| Of Whouled       | 25618 CANARTRO                          | 4/6/69 |

#### Attachment B (continued)

#### PETITION

The undersigned residents and/or land owners of the Town of Sugar Creek, Walworth County, Wisconsin, hereby petition Walworth County, Wisconsin, and the Wisconsin Department of Transportation to make no proposed conceptual line or recommendation for any extension of U.S. Highway 12 through the Town of Sugar Creek toward the City of Whitewater in any Walworth County Jurisdictional Highway Plan or Smart Growth Plan to the year 2035, and to delete PROJECT T 04-I (20), (which dates back to the 1960s), from the records.

| NAME                 | ADDRESS              | DATE             |
|----------------------|----------------------|------------------|
| POTRICK M. Kelley JR | LEGERALUCIT BY       | 5-Apr-09         |
| D. Jugar             | N 6501 County R) H   | 54pn109          |
| affle.               | W5691 Lacosbord      | <u>5 APRI</u> 09 |
| Tule Junes           | W5669 Lake Shee De   |                  |
| 1 Parca Cahar        | W5065 lake Store Dr. | 5-april 09       |
| Doubt Breton         | USG47 Likeshire Dr   |                  |
| Luy Sup.             | 65637 6 Columber.    |                  |
| Jon E. Glomada       | W5687 CANDRAY Rd     |                  |
| Tallie Halzah,       | W5061 CanaryRd       | 4.7.69           |
| Ellet Me             | W5661 CANARY RO      | 4/7/09           |
|                      |                      |                  |

#### PETITION

The undersigned residents and/or land owners of the Town of Sugar Creek, Walworth County, Wisconsin, hereby petition Walworth County. Wisconsin, and the Wisconsin Department of Transportation to make ne proposed conceptual line or recommendation for any extension of U.S. Highway 12 through the Town of Sugar Creek toward the City of Whitewater in any Walworth County Jurisdictional Highway Plan or Smart Growth Plan to the year 2035, and to delete PROJECT T 04-1 (20), (which dates back to the 1960s), from the records.

| NAME<br>13/1/C                            | ADDRESS              | DATE             |
|---|----------------------|------------------|
| Wendyllenan                               | WELLE CONCERN DA     | 4-7-09<br>4-7-04 |
| Jun Kerth                                 | W5648 Carry Rd       | 4-7-09           |
| Chengt Kenth                              | 25:48 Carony Rd      | 4-7-09           |
| Sim Allay                                 | 4 a ferry (quary for | 6-7-07           |
| ***************************************   |                      |                  |
|   |                      |                  |
|   |                      |                  |
| 20 10 10 10 10 10 10 10 10 10 10 10 10 10 |                      |                  |
|   |                      |                  |

#### PETITION

The undersigned residents and/or land owners of the Town of Sugar Creek, Walworth County, Wisconsin, hereby petition Walworth County, Wisconsin, and the Wisconsin Department of Transportation to make no proposed conceptual line or recommendation for any extension of U.S. Highway 12 through the Town of Sugar Creek toward the City of Whitewater in any Walworth County Jurisdictional Highway Plan or Smart Growth Plan to the year 2035, and to delete PROJECT T 04-I (20), (which dates back to the 1960s), from the records.

| NAME            | ADDRESS  | DATE   |
|-----------------|--|--------|
| Lisa Kelling    | WELLY Rabioulled   | 4/5/69 |
| Cystal Essenais | WEAL Lakehorder  | 4/5/09 |
| So shy ter      | WSV23 Lake She cold.<br>Aftern WI<br>USG 93 Carrain Ref<br>Elkhoin, WI SON | 4/5/14 |
| Marie Jans      | Elkhoin, wi Sakl   | 4/7/07 |
| Kag Mowacki     | W5681 Canary Kol   | 4-7-09 |
| Stophanalaison  | 105079 (anary Rd.  | 4.7.69 |
| Surall Jubil    | 15673 CALJRY 1813  | 4-7-09 |
| Sulve & Sulve & | LU56:73: Age   | 4-7-6  |
| Lathe Margalan  | Willet Carring Rd  | 4.7.0  |
| - 1 h Dody      | WSb34 Caroly   | 4-7-09 |
| 144             |  |        |

#### **Attachment C**

#### PETITION

The undersigned residents and/or land owners of the Town of Sugar Creek, Walworth County, Wisconsin, hereby petition the Town of Sugar Creek Plan Commission, the Town of Sugar Creek and Walworth County, Wisconsin, to make no proposed conceptual line or recommendation for any extension of U.S. Highway 12 through the Town of Sugar Creek toward the City of Whitewater in any Smart Growth Plan to the year 2035.

| <i>'</i> .      | •   |                                   |
|-----------------|---|-----------------------------------|
| Sun RAME        | ADDRESS   | DATE                              |
| FRANK ROIDE     | J/33 COWTY RAH  | 6/3/08                            |
| Jean M. Raid    | N 7031 County RdH<br>Elkerm, WI 53101<br>255731 Chy A |                                   |
| Jean M. Raid    | Eldern WI 53/d/                                       | 6/8/08                            |
| Coul L. Deacre  | Elehorn W/63/2/                                       | 6/8/08                            |
| en C)           |   |                                   |
| Elen Dempoor    | Elkhom, W. 53121                                      | 6/8/08                            |
| James Derry     |   |                                   |
|                 | WETOS CTURAA<br>Elkhorn WI 53121                      | happy and a promotion of the con- |
| My Ballela      | 205647 Sty EV BU<br>300000, Wi3311                    | 6/8/08                            |
| Lavia Schmitt   | N6368 nulaid Rd<br>Elkhan Wi 53121                    | 6/8/08                            |
| fear Achnell    | Nb368 millard Rd<br>Elkhan Wi 53121                   | 6/8/08                            |
| Henry & Schmitt | N6368 Millard Rd<br>Elfhorn W153/21                   | 6/8/08                            |
| Wayne Dobe      | Waozz Cunty Rl A                                      | 6/8/08                            |

#### PETITION

The undersigned residents and/or land owners of the Town of Sugar Creek, Walworth County, Wisconsin, hereby petition the Town of Sugar Creek Plan Commission, the Town of Sugar Creek and Walworth County, Wisconsin, to make no proposed conceptual line or recommendation for any extension of U.S. Highway 12 through the Town of Sugar Creek toward the City of Whitewater in any Smart Growth Plan to the year 2035.

| 0.11) 0.1 11.11.11 11.01.11 11.11 11.11            |  | •       |
|--|--|---------|
| NAME   | ADDRESS  | DATE    |
| Bobedw. anold                                      | NG 202 FOSTER RD<br>ELKHORN WI 53/31   | 4/7/08_ |
| Bachara amold Water                                | NGLDZ FOSTER RD<br>ELEHORN WI 53121  | 6/1/08  |
| Marento Haton                                      | page 1 and 1 | 6/7/08  |
| Cypital National                                   | N 5688 VOSS POL<br>E CREON LIS   | 6-7-08  |
| Pat Friedry<br>Donald & Frieder<br>Between Signand | W5290 Schmidt Rd<br>Elfhan W1 53121<br>N5904 Foster Ed   | 6-09-08 |
| Ref By   | Rd Whhor   | 6-7-08  |
| Dened Street                                       | N-5994-Foster<br>Rd & lehom 5312/  | 6-7-0g  |
| Jen E Helm   | MS690 LOSSRE   | 6-9-08  |
|  | N5964 FOSTER M.  | 6-9-13  |
| Carry I Cox  | US963 FOSTER RD<br>EIKHERN WI S3121  | 6-9-08  |
| MclaxCap   | NS963 Foster Rd  | 2,69-01 |

#### PETITION

The undersigned residents and/or land owners of the Town of Sugar Creek, Walworth County, Wisconsin, hereby petition the Town of Sugar Creek Plan Commission, the Town of Sugar Creek and Walworth County, Wisconsin, to make no proposed conceptual line or recommendation for any extension of U.S. Highway 12 through the Town of Sugar Creek toward the City of Whitewater in any Smart Growth Plan to the year 2035.

| NAME                | ADDRESS                                 | DATE     |
|---------------------|---|----------|
| Macka B. Teluz      | NG 1014 Fister Rd<br>Elkham, W. 53121   | 6-9-08   |
| Paul M. Fachat      | N6054 Foster Rd.<br>Elkhorn, W.E. 53121 | 4-9-08   |
| John J Driging Oler | NS964 FOSTER RD<br>ELKHOEN WI 53/21     | 6-9-08   |
| Acresa & Drogemulla | NS964 Fostor RA<br>EKHAN VISSUL         | 6-9-08   |
| Asherry             | NSGLU FRANCIEL                          | 6-9-08   |
| Sully a limons      | NS704 Wass Rd.<br>Tekkam, Wi 53/2/      | 6-9-08   |
| Denis Lalet         | Albailo Foster Pd<br>Elkhorn Wil 53121  | 20/01/08 |
| Morman I Brunnel    | 5664 St Pla !!                          | 6-10-08  |
| Jen Brunne          | 5669 State RO. 11                       | 0-10-08  |
|                     |   |          |

#### PETITION

The undersigned residents and/or land owners of the Town of Sugar Creek, Walworth County, Wisconsin, hereby petition the Town of Sugar Creek Plan Commission, the Town of Sugar Creek and Walworth County, Wisconsin, to make no proposed conceptual line or recommendation for any extension of U.S. Highway 12 through the Town of Sugar Creek toward the City of Whitewater in any Smart Growth Plan to the year 2035.

| NAME          | ADDRESS                                | DATE    |
|---------------|--|---------|
| felly & Dan   | 106044 Forler Rd.<br>EKKDER W: 53121   | 6-10-08 |
| Balan Durty   | Ellhan wie sin                         | 6/14/68 |
| Jody Junk     | 114031, Foster Rd<br>Elkhoon, W. 55121 | 4/19/08 |
| Dauge Maryahl | N5702 Foster Rd                        | 6/10/08 |
| Corn margall  | N 5702 Foster Rd.                      | 6/14/08 |
| Michael & Jul | N6036 Foster Rd<br>Glkhorn, WI         | 6/10/08 |
| Sor WARE      | N6028 Foster Rd<br>Elkborn WT          | 6/10/08 |
|               | N6057 Foster P.J.<br>Ellihorn wit      | 6/11/09 |
| The           | NGOS9 Foster Rd                        | 4/11/08 |
|               |  |         |

#### Attachment C (continued)

#### PETITION

The undersigned residents and/or land owners of the Town of Sugar Creek, Walworth County, Wisconsin, hereby petition the Town of Sugar Creek Plan Commission, the Town of Sugar Creek and Walworth County, Wisconsin, to make no proposed conceptual line or recommendation for any extension of U.S. Highway 12 through the Town of Sugar Creek toward the City of Whitewater in any Smart Growth Plan to the year 2035.

| NAME                   | ADDRESS  | DATE     |
|------------------------|--|----------|
| Kunt Zerezanon         | NOGEL LAWREL KISS  | 6-8-08   |
| Herbert A Rogerfied    | W 3931-B & A   | 6-8-0B   |
| Dorothy M. Papenfus    | # 1616 cg 121 53/6/<br>W5931 Ctg. Kd. A<br>Elkhorny WI 53/21 | 6-8-08   |
| Tonge tall             | CINCOLL MANGER HIB DY<br>SIEBARY FLOT BURY                   | 6-7-07   |
| Tol Drs                | 235 & Roche Ida  | 6-9-08   |
| Carei ) F<br>Fe (vocas | Not32 Stateman 121.<br>Elkhorn L. 53121                      | 6-9-08   |
| Chan Folher            | NG73Z STALLMANRD<br>ELKHORN, WIS3121                         | 06/08/08 |
| Del Jolh               | ELLHAR WY SALMAN M.)   | 6/08/08  |
| al kegburg             | N6511 Stallman Rd<br>Elkhown Miss.                           | 6-8-08   |
| Meson R. Dobiek        | 105968-COA<br>Elphon, wi 53121                               | 6-10-05  |

#### PETITION

The undersigned residents and/or land owners of the Town of Sugar Creek, Walworth County, Wisconsin, hereby petition the Town of Sugar Creek Plan Commission, the Town of Sugar Creek and Walworth County, Wisconsin, to make no proposed conceptual line or recommendation for any extension of U.S. Highway 12 through the Town of Sugar Creek toward the City of Whitewater in any Smart Growth Plan to the year 2035.

| NAME              | ADDRESS                                    | DATE    |
|-------------------|--|---------|
| Ovis Glins        | W5837 Cty RdA<br>Elkharn, W 53121          | 6/9/08  |
| Ronald E Finet    | N 6354 CTY ROADH<br>ELKHURD WI 57/21       | 6-9-08  |
| Idain L. Paperfer | N6694 Lawel Food                           | 6-9-08  |
| Nicole 4 Paperfus | Nob44 Lawrel Rd<br>Elkhorn W7 53121        | 10/9/08 |
| Ellera Schenke    | 45949 thy Re A                             | 6.908   |
| Laure Dober Yus   | W6027 (ty. Rd. A<br>Elkhora, WI 53121      | 6/12/08 |
| Marilyng yurs     | W 4826 Overlook Dr. Elkhorn 53121          | 6/12/08 |
| William Year      | - W. 4826 Overlock Dr<br>Elsehern W. 53121 | 6/12/08 |
|                   |  |         |

#### PETITION

The undersigned residents and/or land owners of the Town of Sugar Creek, Walworth County, Wisconsin, hereby petition the Town of Sugar Creek Plan Commission, the Town of Sugar Creek and Walworth County, Wisconsin, to make no proposed conceptual line or recommendation for any extension of U.S. Highway 12 through the Town of Sugar Creek toward the City of Whitewater in any Smart Growth Plan to the year 2035.

|  | NAME   | ADDRESS                           | DATE                                   |
|--|--|-----------------------------------|--|
| Walken J   |  | WELL CTY PAA<br>FLUHERN, WI 53121 | 6-10-8                                 |
| Danel  | Jatson   | W6213 HyRd 1                      | 6-10-08                                |
| Legling  | Schinkel   | 0/5949 A ft A<br>DERMAN 5312/     | 6-11-08                                |
| THE REAL PROPERTY OF THE PROPE |  |                                   |  |
|  |  |                                   |  |
|  |  |                                   |  |
|  |  |                                   | ### ### ### ### ### ### ## ## ## ## ## |
| An exchange of the control of the co | AND THE PROPERTY OF THE PROPER |                                   |  |
| AND THE PROPERTY OF THE PROPER |  |                                   |  |
|  |  |                                   |  |

#### Appendix E-2

## MINUTES OF THE SECOND MEETING OF THE WALWORTH COUNTY JURISDICTIONAL HIGHWAY PLANNING COMMITTEE: JULY 16, 2009

#### **Minutes of the Second Meeting**

#### WALWORTH COUNTY JURISDICTIONAL HIGHWAY PLANNING COMMITTEE

Date: July 16, 2009

Time: 2:00 p.m.

Place: Jury Assembly Room (Room 1080)

Walworth County Judicial Center Walworth County Lakeland Complex 1800 County Trunk Highway NN

Elkhorn, Wisconsin

| Members Present                         |   |
|---|---|
| Shane Crawford                          | Deputy County Administrator-Central Services,               |
| Chairman                                | Department of Public Works, Walworth County                 |
| Kenneth R. Yunker                       | Executive Director, SEWRPC                                  |
| Secretary                               |   |
| David P. Duwe                           |   |
| Ron Fero                                |   |
| Dean Fischer                            |   |
| (Representing Kevin M. Brunner)         |   |
| Jerry Grant                             |   |
| (Representing Jim Van Dresser)          |   |
|   | Highway Supervisor, Town of LaGrange                        |
| Dennis Jordan                           | Administrator, City of Lake Geneva                          |
| Thomas Longtin                          |   |
| (Representing Dewayne J. Johnson)       | Wisconsin Department of Transportation                      |
| William R. Mangold                      |   |
| Kenneth Monroe                          |   |
| Randy Parker                            | Highway Department Foreman, Town of Geneva                  |
| (Representing Daniel L. Lauderdale)     |   |
| Ruth Polinski                           |   |
| (Representing John Kendall)             |   |
| ` |   |
|   |   |
|   | Public Works Supervisor, Town of Darien                     |
| (Representing Cecil R. Logterman)       | •   |
|   | Public Works Assistant, City of Delavan                     |
| (Representing Mark E. Wendorf)          | •   |
| Robert Wenzel                           | Village Trustee, Village of Dairen                          |
| (Representing Evelyn Etten)             |   |
| · 1                                     | Director of Public Works, City of Elkhorn                   |
| (Representing Samuel E. Tapson)         | •   |
| Craig C. Workman                        | Director of Public Works, Village of Fontana on Geneva Lake |

| Guests and Staff Present |  |
|--------------------------|--|
| Stephen Adams            | Public Involvement and Outreach Manager, SEWRPC        |
| Oppong Agyemang          | Intern, SEWRPC   |
| Barbara H. Arnold        |  |
| Robert Arnold            |  |
| Katie W. Barrett         | Citizen  |
| David A. Bretl           | Administrator, Walworth County                         |
| Norman Brummel           | Citizen  |
| Eileen Dempsey           | Citizen  |
| Pat Ehlen                | Citizen  |
| James Ehlen              | Citizen  |
| Martha B. Flury          | Citizen  |
| Frank Furdek             |  |
|                          | Wisconsin Department of Transportation                 |
| Ted Grant                | Citizen  |
| Ryan W. Hoel             | Principal Engineer, SEWRPC                             |
| Fred Klabunde            | Highway Foreman, Town of Bloomfield                    |
| Paul M Lachat            |  |
| Marvin Lois, Jr          | Street Superintendent, Town of Lafayette               |
| Larry R. Marzahl         | Citizen  |
| Sherry Mathews           |  |
| Wayne Mathews            |  |
| William Melendez         | Citizen  |
| Charles Nass             | Superintendent of Streets/Forestry, City of Whitewater |
| John Olson               | Administrator, Town of Delavan                         |
| Dorothy M. Papenfus      |  |
| Michael J. Petkoff       | Public Works Foreman, Town of Delavan                  |
| Larry Price              | Public Works Superintendent, Walworth County           |
| Frank Raidl              |  |
| Kjirstin Roberts         |  |
| Nancy Russell            |  |
| Barbara J. Schinke       | Citizen  |
| Rebecca Sigmund          |  |
| Donald D Sukala          |  |
| Loren Waite              |  |
| Gary Wallem              | Citizen  |
| Jacob Walton             | Intern, SEWRPC   |
|                          |  |

#### ROLL CALL AND INTRODUCTIONS

Chairman Crawford called the meeting of the Walworth County Jurisdictional Highway Planning Committee to order at 2:00 p.m. He noted that attendance was being taken by a sign-in sheet located at the room entry, and a quorum declared present. He then asked the Committee members and staff present to introduce themselves.

Chairman Crawford then stated that following the last meeting, he had received questions regarding the jurisdictional highway system planning effort that he wanted to answer prior to moving on to the next agenda item. He stated that the Committee will be recommending a jurisdictional highway system plan for the County. He noted that each local municipality—city, village, and town—has one vote on the Committee, the County has two votes, and the Wisconsin Department of Transportation (WisDOT) and

the Federal Highway Administration (FHWA) each have one vote. Chairman Crawford stated that following approval of the Walworth County jurisdictional highway system plan by the Committee, the plan would be forwarded to the County Board of Supervisors for their consideration and adoption. He noted that the County Board of Supervisors could adopt the plan as recommended by the Committee, or could adopt the plan with changes. Chairman Crawford stated that following its adoption by the County Board, the plan would be forwarded to the Southeastern Wisconsin Regional Planning Commission for consideration and adoption of the plan as an amendment to the regional transportation plan. Mr. Yunker stated the Commission will then forward the plan to each city, village, and town and to WisDOT and FHWA. Mr. Yunker stated the plan would be advisory to local, State, and Federal governments.

#### **APPROVAL OF THE APRIL 9, 2009, MINUTES**

Chairman Crawford asked for a motion to approve the minutes for the previous meeting held on April 9, 2009. The minutes were approved unanimously by the Committee on a motion by Mr. Mangold, seconded by Mr. Schiffleger.

REVIEW OF PRELIMINARY DRAFT OF ADDITIONAL SECTION OF CHAPTER II, "EXISTING AND PLANNED WALWORTH COUNTY ARTERIAL STREET AND HIGHWAY SYSTEM" OF SEWRPC PLANNING REPORT NO. 15 (2<sup>nd</sup> EDITION), "A JURISDICTIONAL HIGHWAY SYSTEM PLAN FOR WALWORTH COUNTY"

Chairman Crawford asked Mr. Yunker to review with the Committee the additional section of Chapter II, "Existing and Planned Walworth County Arterial Street and Highway System" of the SEWRPC Planning Report No. 15 (2<sup>nd</sup> Edition), "A Jurisdictional Highway System Plan for Walworth County". Mr. Yunker noted that at this meeting the Committee would be considering potential changes to specific recommended functional highway improvements in the County jurisdictional highway system plan, as suggested for consideration by the Walworth County Jurisdictional Highway Planning Committee and Walworth County local governments.

He further noted that the review and reevaluation, and recommendation as to which level and agency of government should have jurisdictional responsibility for each segment of the planned arterial street and highway system will be considered by the Committee at subsequent meetings.

Consider the Improvements and Addition of Traffic Lanes to the Existing Route of USH 12 between the Cities of Elkhorn and Whitewater as an Alternative to the Extension of the USH 12 Freeway

While reviewing the history of the planned extension of the USH 12 freeway, Mr. Yunker noted that the Walworth County Board of Supervisors in 2002 had adopted a resolution requesting that the Wisconsin Department of Transportation advance implementation of the planned freeway extension of USH 12 between the Cities of Elkhorn and Whitewater. Mr. Yunker noted that the roadway referred to as "CTH D" in the second paragraph on page one of the draft text is "CTH ES" instead, and stated that this would be corrected for the final draft of the report. Mr. Yunker suggested that the Committee recommend that one of the two alternatives—extension of the USH 12 freeway and widening the existing route of USH 12 to four traffic lanes—be recommended in the Walworth County jurisdictional highway system plan. The following comments were made during and following Mr. Yunker's review of the draft text on this issue:

1. Mr. Grant asked whether the alternative to widen the existing route of USH 12 to four traffic lanes included only the segment between the City of Elkhorn and STH 20. Mr. Yunker responded that that this alternative also includes the widening of the existing route of USH 12 to four traffic lanes between STH 67 and CTH P. He added that, based on current average weekday traffic volumes, widening of USH 12 would potentially be needed for the segment between the

terminus of the USH 12 freeway and a point north of CTH A in the short term, while the remaining segments between a point north of CTH A and STH 20, and STH 67 and CTH P would be needed in the longer term. Mr. Yunker noted that implementation of any improvement to USH 12 would likely take 10 to 12 years to take the project from preliminary engineering through construction.

- 2. Mr. Schiffleger asked whether the plan could show both alternatives. Mr. Yunker responded that the Commission staff would recommend that the Committee select one of the two alternatives to be recommended in the plan to provide clear direction to the Wisconsin Department of Transportation and the local governments and residents of Walworth County.
- 3. Mr. Fero inquired about Wisconsin Department of Transportation not extending the freeway between the City of Whitewater and the City of Fort Atkinson. Mr. Longtin replied that the Wisconsin Department of Transportation would consider during preliminary engineering constructing a freeway west of the City of Whitewater when that segment of the existing route of USH 12 would require reconstruction. He further stated that the extension of the freeway would be implemented if it was determined to be necessary through preliminary engineering.
- 4. Mr. Duwe and Mr. Fero stated that a number of citizens in the Towns of Sugar Creek and Whitewater have expressed their opposition to the planned USH 12 freeway extension between the Cities of Elkhorn and Whitewater, and are in favor of removing the planned extension from the plan.
- 5. Mr. Fischer asked when the feasibility studies were completed for the planned extension of the USH 12 freeway that determined the officially mapped route. Mr. Yunker responded that the official mapping of the route between the terminus of the USH 12 freeway and a point about one half mile east of CTH O was completed by the Wisconsin Department of Transportation in 1967, and any feasibility studies would have had to be completed prior to the official mapping.
- 6. Mr. Hoffman stated that the plan should continue to show the USH 12 freeway extension. He expressed concern that by widening the existing route of USH 12 to four traffic lanes, the existing route of USH 12 would have traffic congestion and safety issues like other four lane highways in the State of Illinois. He noted the problems associated with four lane highways with high levels of traffic volume and traffic signal control, and marginal access. Mr. Duwe responded that the extension of the USH 12 freeway has been planned for over 40 years and nothing has been completed yet. Mr. Fero added that the parcels within the officially mapped right-of-way were allowed to develop.
- 7. Mr. Schiffleger stated that in order to get the full benefit of a freeway in Walworth County, the freeway would need to be implemented to Madison and to and through the Chicago area. He questioned the specific benefit to Walworth County. Mr. Grant stated that although there are currently no projects or programs to construct the freeway west of the City of Whitewater and south of the Village of Genoa City, the Wisconsin Department of Transportation and the Illinois Department of Transportation could still determine that a freeway is needed at some point in the future. Mr. Hoffman added that the freeway would benefit Walworth County by relieving congestion and delay along the existing route of USH 12, and allowing easier access to existing USH 12 from cross streets.
- 8. Mr. Fischer asked whether the Wisconsin Department of Transportation could purchase the right-of-way for the planned extension of the USH 12 freeway now. Mr. Yunker responded that it was his understanding that it was the practice of the Wisconsin Department of Transportation that

- right-of-way would be purchased following the completion of preliminary engineering and an environmental impact statement, including selection of a preferred alternative for implementation.
- 9. Mr. Fischer then asked whether the Committee could request that the Wisconsin Department of Transportation conduct preliminary engineering for the USH 12 corridor between the Cities of Whitewater and Elkhorn. Mr. Yunker responded that the Committee could recommend that the Department initiate this study, but it may not be successful. He suggested that the Committee consider the costs and benefits of each alternative to determine which alternative to recommend in the Walworth County jurisdictional highway system plan. Mr. Yunker noted that the USH 12 freeway extension alternative is expected to have higher capital costs, and would require the acquisition of more land, including environmentally significant lands and agricultural lands, but the freeway extension alternative would provide a safer facility and would permit faster travel times.
- 10. Mr. Monroe asked whether any of the right-of-way along the officially mapped route has been purchased by the Wisconsin Department of Transportation. Mr. Longtin responded that the Department has not purchased any right-of-way for the officially mapped route of the planned extension of USH 12. Mr. Yunker noted that official mapping of a planned freeway route allows the Department to prohibit the construction of any new structures or the alteration of any existing structures within the officially mapped right-of-way without first providing notice to the Wisconsin Department of Transportation. He further noted that the Department may then encourage alterations in such construction proposals to maintain the needed right-of-way, or may purchase the required right-of-way to prevent erection of any improvements thereon. Mr. Yunker added that no damages are allowed for any construction, alterations, or additions made without notice provided to WisDOT.
- 11. Mr. Fero suggested that the Walworth County jurisdictional highway system plan recommend the alternative to widen the existing route of USH 12 to four traffic lanes because it is the least costly of the two alternatives, and would be less of a burden on taxpayers.
- 12. Mr. Monroe asked how much right-of-way would be needed for the planned extension of the USH 12 freeway between the Cities of Elkhorn and Whitewater. Mr. Yunker responded that it is estimated that 491 acres of right-of-way would be necessary to implement the planned extension of the USH 12 freeway, as compared to 66 acres that would be necessary to implement the reconstruction and widening to four traffic lanes of the existing route of USH 12. Mr. Fero noted that much of the land to be acquired under the planned freeway extension alternative would be prime agricultural land.
- 13. Mr. Grant stated that potential economic growth in Walworth County should also be considered, and a freeway between the Cities of Elkhorn and Whitewater could potentially attract commercial and industrial development to Walworth County. Mr. Fero noted that such development would require services such as sewer and water which may restrict development to only the Cities of Whitewater and Elkhorn. Mr. Fischer stated that any commercial or industrial development, and the attendant job creation, generated by the freeway would benefit all of Walworth County. Mr. Schiffleger noted that residents surveyed by the Town of Lafayette during their comprehensive planning effort were not in favor of rapid growth in the County.
- 14. Mr. Jordan asked whether alternative alignments to the officially mapped route for the extension of the USH 12 have been considered. Mr. Yunker responded that an alternative to the officially mapped alignment had been included in the year 2035 regional transportation plan. One alternative alignment was located south of the mapped alignment between the terminus of the

USH 12 freeway and CTH A to minimize impacts to existing residences. Another alternative alignment was located between Kettle Moraine Drive and a point north of Bluff Creek to minimize the impacts to the Kettle Moraine Forest. Mr. Yunker noted that any potential route for the planned extension between the Cities of Elkhorn and Whitewater would require the acquisition of more right-of-way and have greater impacts to environmentally sensitive and agricultural lands than the widening of the existing route of USH 12.

- 15. Mr. Weter asked whether only two interchanges would be constructed if the freeway extension of USH 12 between the Cities of Elkhorn and Whitewater is implemented, and whether the planned freeway would eliminate access from cross streets. Mr. Yunker responded that access to a freeway is provided only at the interchanges, and that any planned arterials that would cross the freeway would be extended under or over the freeway. He noted that the number of interchanges and other issues would be determined by the Wisconsin Department of Transportation during preliminary engineering.
- 16. Mr. Weter asked whether widening the existing route of USH 12 to four traffic lanes will affect existing driveways. Mr. Yunker stated that with a divided cross-section, left-turn movements into and out of driveways would be possible only where medians are provided, there is the potential that some driveways may only have access with a U-turn maneuver at the next median opening location. Mr. Yunker noted that these movements would be permitted if some segments of USH 12 would be reconstructed with a two-way left turn lane. These design details would be addressed by the Wisconsin Department of Transportation during preliminary engineering.
- 17. Mr. Fischer asked whether the Wisconsin Department of Transportation would consider the extension of the USH 12 freeway between the Cities of Elkhorn and Whitewater if the Committee recommended to instead widen the existing route of USH 12. Mr. Longtin responded that if the planned extension of the USH 12 freeway was removed from the plan, the Wisconsin Department of Transportation would consider the extension of the freeway during preliminary engineering only if substantial need for the freeway was determined or if local governments would request that it be considered. Mr. Longtin noted that the Department currently has no project or program for the major improvement to USH 12.
- 18. Mr. Fischer then asked if the Committee recommended the removal of the planned extension from the plan, and then also recommended include the widening of existing USH 12, whether the official mapping would be changed to reflect that decision. Mr. Yunker responded that a recommendation could be included in the plan that WisDOT remove the official mapping. It could be further recommended that County and local governments request the Wisconsin Department of Transportation to remove the officially mapped route of the planned extension.

[Secretary's Note:

Section 84.295, entitled "Freeways and expressways", of the *Wisconsin Statutes*, among other things, grants modified official map powers directly to the Wisconsin Department of Transportation with the specific legislative intent to protect from imminent and future costly economic development corridors of land to be available when needed for future freeway and expressway construction. This legislation provides that the Department may, after public hearing, establish corridors for freeways and expressways by surveying and mapping such corridors and showing the location and approximate widths of the right-of-way required, including that for interchanges, grade separations, frontage roads, and any required alterations or relocation of existing streets and highways. The completed map must be placed on file with the county register of deeds. This action is advertised

and the property owners of record on the filing date area notified of this action by registered mail. This same procedure is used to make changes or supplement the official map. Though there is no specific language in Section 84.295 regarding the demapping of an official map, it is expected that these same procedures would be used by the Wisconsin Department of Transportation to demap the officially mapped route of the USH 12 freeway extension.

- 19. Walworth County Board Chair Russell noted that during the Walworth County comprehensive planning effort, there were a number of local governments that expressed their opposition to the planned extension of the USH 12 freeway.
- 20. Mr. Fischer asked whether the public would have an opportunity to provide comment on the plan. Mr. Yunker responded that following the Committee's approval of the preliminary recommended Walworth County jurisdictional highway system plan, a public informational meeting and hearing on the preliminary plan would be held, giving the public an opportunity to comment on the preliminary plan.
- 21. Chairman Crawford asked the Committee whether it desired to take action on this issue now or defer action until a subsequent meeting to allow Committee members to confer with their local officials. Mr. Fischer responded that he would prefer that Committee action on this issue be delayed so that he could confer with his City Manager on the issue. Mr. Duwe stated that the Town of Sugar Creek supported removing the proposed freeway extension from the plan, replacing it with the widening to four lanes of existing USH 12, and requesting WisDOT to demap the officially mapped route of the planned extension of USH 12.

Mr. Duwe made a motion for the removal of the planned extension of the USH 12 freeway between the Cities of Elkhorn and Whitewater from the Walworth County jurisdictional highway system plan, and the addition to the plan of the widening of the existing route of USH 12 from two to four traffic lanes with the implementation of the reconstruction and widening of USH 12 to occur in stages as traffic volumes approach or exceed the design capacity of the existing two lane facility, and also that the jurisdictional highway system plan recommend that the County and local governments jointly request that the Wisconsin Department of Transportation initiate the process to demap the officially mapped route of the planned freeway extension. Mr. Schiffleger seconded the motion. There were 8 votes in favor of the motion, 4 in opposition, and 7 abstaining. Chairman Crawford suggested that the Committee revisit this issue at the next Committee meeting.

## Consider Alternatives to Providing Four Traffic Lanes on STH 50 through the City of Lake Geneva to Address Existing and Future Congestion

Mr. Yunker noted that over the last 20 years, many measures have been proposed to alleviate congestion on STH 50 in downtown Lake Geneva, and that none have been implemented because of the desire by local officials to accept the traffic congestion and attendant consequences. The following comments were made during and after Mr. Yunker's review of the text on this issue:

1. A statement was read by Walworth County Board Chair Russell regarding the alternatives presented in the draft text to alleviate the congestion on STH 50 through the City of Lake Geneva.

[Secretary's Note: The statement read by Walworth County Board Chair Russell is included in the minutes as Attachment A.]

2. Mr. Jordan stated that recently the City of Lake Geneva's Common Council had initially agreed to fund the local share of a Wisconsin Department of Transportation project to reconstruct and widen STH 50 between Edwards Street and Center Street to four traffic lanes. Mr. Jordan further stated that following the replacement of the Common Council during a subsequent election, the Common Council rescinded its support for the STH 50 improvement project, and as a consequence, the Wisconsin Department of Transportation dropped the project. Mr. Jordan noted that the section of STH 50 experiencing the most congestion is in downtown Lake Geneva and that most vehicles intending to pass through the City typically know other routes to avoid the congestion downtown. He stated that the residents have become accustomed to the congestion and that the City would oppose operating STH 50 through the City as a four lane facility. Mr. Yunker stated that if the Committee would decide that the jurisdictional highway system plan recommend that STH 50 remain as a two lane facility through the City of Lake Geneva, Commission staff could assist the City in developing traffic engineering measures in an attempt to alleviate traffic congestion. Mr. Yunker stated that staff could also evaluate the northern bypass alternative suggested by Ms. Russell. Mr. Parker stated that the Town of Geneva would be opposed to any northern STH 50 bypass alternatives.

There being no further discussion regarding this issue, Mr. Jordan made a motion that the Walworth County jurisdictional highway system plan recommend that STH 50 remain a two traffic lane facility through the City of Lake Geneva, and the Commission staff assist the City in considering traffic engineering measures. This motion was seconded by Mr. Weter, and carried unanimously by the Committee.

[Secretary's Note:

The following text is proposed to be inserted on page 13 of the draft text:

"The Walworth County Jurisdictional Highway Planning Committee recommended that the Walworth County jurisdictional highway system plan recommend that STH 50 remain a two traffic lane facility through the City of Lake Geneva. In addition, it was recommended that the Commission staff assist the City of Lake Geneva in developing traffic engineering measures to alleviate traffic congestion."]

#### Reconsider the Proposed Foundry Road Extension in the Village of Darien

Following Mr. Yunker's review of the draft text on this issue, Mr. Wenzel stated that the Wisconsin Department of Transportation has indicated to the Village that they would not permit access onto USH 14 for the potential extension of Foundry Road.

Following the Committee's discussion on this issue, the Committee unanimously approved the staff recommendation that the extension of Foundry Road between Madison Street and Walworth Street be deleted from the plan, and the plan instead propose Madison Street between Foundry Road and Badger Parkway, and Badger Parkway between Madison Street and Walworth Street as an arterial route connecting Foundry Road to USH 12.

Reconsider the Proposed Alignment of the Planned City of Elkhorn Ring Road on the West Side of the City, and Consider the Need for New Arterial Located South of the City of Elkhorn Beyond the Proposed City of Elkhorn Ring Road Extending from STH 11 East of the City to STH 11 West of the City

There was no discussion or comment following Mr. Yunker's review of the draft text on this issue. The Committee unanimously approved the staff recommendation that the alignment of "inner" ring road be refined consistent with the City of Elkhorn comprehensive plan and that the plan recommend as an arterial the extension of an "outer" ring road between the "inner" ring road and CTH H, and the reservation of right-of-way for the extension of the "outer" ring road between CTH H and STH 11.

## Reconsider the Planned Alignment of the Proposed New Arterial between Main Street and Tratt Street in the City of Whitewater

Following Mr. Yunker's review of the draft text regarding this issue, Mr. Grant noted that the potential alignment for the proposed new arterial between Main Street and Tratt Street appeared similar to an alternative northern bypass route that was considered by the Wisconsin Department of Transportation during the preliminary engineering for the Whitewater bypass project.

Following the Committee's discussion on the issue, the Committee unanimously approved the staff recommendation that the Walworth County jurisdictional highway system plan include a new east-west arterial between Main Street and Tratt Street along the Walworth County-Jefferson County line, and the planned extension of Indian Mound Parkway between Main Street and Tratt Street be removed from the plan.

## Consider the Need for an Extension of Indian Mound Parkway between Walworth Street and STH 59 in the City of Whitewater

Following Mr. Yunker's review of the draft text regarding this issue, Mr. Fero stated that the Town of Whitewater is not opposed to the planned extension of Indian Mound Parkway, but some property owners within the Town were concerned about the location of the proposed extension, and asked whether the final alignment has been determined. Mr. Fischer responded that the alignment for the Indian Mound Parkway extension has not been finalized, and the alignment shown in the plan is conceptual.

The Committee unanimously approved the staff recommendation that the county jurisdictional highway system plan include an extension of Indian Mound Parkway between Walworth Street and STH 59.

## Consider as an Addition to the Planned Arterial System Bowers Road between IH 43 and CTH ES, and CTH N between CTH ES and STH 20

Following Mr. Yunker's review of the draft text on this issue, Mr. Schiffleger stated that the segment of Bowers Road between IH 43 and CTH D should be a county trunk facility based on its connection to a freeway interchange and the amount of truck traffic that utilizes the facility. He added that the Town had recently classified the roadway as a Class B facility to prevent the heavy truck traffic from a local contractor from utilizing this segment of the roadway. Chairman Crawford stated that the roadway would need to be constructed to County standards before the County would assume jurisdiction of the facility, and that any transfer agreement would have to be approved by the Walworth County Board of Supervisors. Mr. Yunker noted that this segment of Bowers Road is currently recommended in the jurisdictional highway system plan as a county trunk arterial. He added that the recommended changes in jurisdictional responsibility under the Walworth County jurisdictional highway system plan are advisory, and that any jurisdictional transfer of a facility would require approval by all affected units of government.

Following the Committee's discussion on the issue, the Committee unanimously approved the staff recommendation that Bowers Road between IH 43 and CTH ES, and CTH N between CTH ES and STH 20 be added to the plan as arterials, and that CTH ES between CTH A and CTH D be removed from the plan as an arterial.

## Consider Pickeral Lake Road between STH 20 and CTH J as an Alternative to the Planned Arterial Routes of Townline Road Between STH 20 and CTH J and of CTH N Between STH 20 and CTH J

Following Mr. Yunker's review of the draft text on this issue, Ms. Polinski requested that the Committee take no action on this issue so that she could discuss the recommendations with the elected officials in the Town of Troy. Chairman Crawford suggested that the Committee consider taking action on the issue during this meeting, and if the Town's elected officials objected, the issue could be reconsidered at a subsequent meeting.

Following the Committee's discussion on the issue, the Committee unanimously approved the staff recommendation that the jurisdictional plan identify Pickeral Lake Road between STH 20 and CTH J as an arterial, and that Townline Road and CTH N between STH 20 and CTH J be recommended as nonarterial facilities.

[Secretary's Note:

Following the meeting, a Town Supervisor from the Town of Troy indicated to Commission staff the Town's opposition to the recommendation that Pickeral Lake Road between STH 20 and CTH J be added to the Walworth County planned arterial street and highway system, and suggested instead that CTH N between STH 20 and CTH J remain on the planned arterial street and highway system. While CTH N between STH 20 and CTH J, together with CTH N and Bowers Road between STH 20 and CTH D, would not provide a continuous arterial facility between CTH J and CTH D, the Commission staff would recommend to the Walworth County Jurisdictional Highway Planning Committee that CTH N between STH 20 and CTH J remain on the planned arterial street and highway system, and that Pickeral Lake Road between STH 20 and CTH J not be added to the planned arterial street and highway system.

## Consider the Removal from the Planned Arterial System of Sharon-Darien Town Line Road between CTH X and CTH O

Following Mr. Yunker's review of the draft text on this issue, Mr. Shimer requested that Commission staff reconsider the staff recommendation to remove the segment of Sharon-Darien Town Line Road between STH 14 and CTH O from the planned arterial street and highway system. He stated that this segment of Sharon-Darien Town Line Road provides access to USH 14 for the southeast Delavan Lake area, and that the Town could provide Commission staff with traffic counts on this segment of Sharon-Darien Town Line Road. Mr. Yunker responded that Commission staff would reconsider the recommendation for this segment of Sharon-Darien Town Line Road.

Following the Committee's discussion on the issue, the Committee unanimously approved the staff recommendation that the segment of Sharon-Darien Town line Road between CTH X and USH 14 be removed from the planned arterial street and highway system.

[Secretary's Note:

Commission staff will complete an analysis of Sharon-Darien Town Line Road between USH 14 and CTH O following the collection of traffic counts on this segment of Sharon-Darien Town Line Road. The results of the analysis will be presented to the Committee for consideration at a subsequent meeting.]

## Consider the Removal from the Planned Arterial System of South Road and Mill Street between STH 50 and STH 36

There was no discussion or comment following Mr. Yunker's review of the draft text on this issue. The staff recommendation that South Road and Mill Street between STH 50 and STH 36 be removed from the planned arterial street and highway system was unanimously approved by the Committee.

Reconsider the Proposed Removal from the Planned Arterial System of CTH O between USH 12 and STH 11; and Consider the Removal From the Planned Arterial System of Briggs Road between STH 11 and Hazel Ridge Road, Hazel Ridge Road between Briggs Road and Granville Road, Granville Road between Hazel Ridge Road and Sugar Creek Road, Sugar Creek Road between Granville Road and Cobbie Road, and Cobbie Road between Sugar Creek Road and CTH H

Following Mr. Yunker's review of the draft text on this issue, Mr. Yunker stated that adding CTH O between USH 12 and STH 11 to the planned arterial street and highway system, and removing the

segments of Briggs Road, Hazel Ridge Road, Granville Road, Sugar Creek Road, and Cobbie Road from the planned arterial street and highway system could be supported by Commission staff. Mr. Duwe stated that the Town of Sugar Creek would support CTH O between USH 12 and STH 11 being an arterial facility.

Following the Committee's discussion on this issue, the Committee unanimously recommended that CTH O between USH 12 and STH 11 be added to the Walworth County planned arterial street and highway system, and that Briggs Road between STH 11 and Hazel Ridge Road, Hazel Ridge Road between Briggs Road and Granville Road, Granville Road between Hazel Ridge Road and Sugar Creek Road, Sugar Creek Road between Granville Road and Cobbie Road, and Cobbie Road between Sugar Creek Road and CTH H be removed from the Walworth County planned arterial street and highway system.

[Secretary's Note:

The following text is proposed to be inserted on page 16 of the draft text:

"The Walworth County Jurisdictional Highway Planning Committee unanimously recommended that the Walworth County jurisdictional highway system plan recommend CTH O between USH 12 and STH 11 be added to the Walworth County planned arterial street and highway system and that Briggs Road between STH 11 and Hazel Ridge Road, Hazel Ridge Road between Briggs Road and Granville Road, Granville Road between Hazel Ridge Road and Sugar Creek Road, Sugar Creek Road between Granville Road and Cobbie Road, and Cobbie Road between Sugar Creek Road and CTH H be removed from the Walworth County planned arterial street and highway system."

## Reconsider the Proposed Removal from the Planned Arterial System of CTH M between STH 89 and CTH P

Following Mr. Yunker's review of the draft text on this issue, Mr. Redenius stated that the Town of Richmond has no desire to assume jurisdictional responsibility for the segment of CTH M within the Town, and thus would oppose the recommendation that the plan continue to show CTH M between STH 89 and CTH P as a nonarterial facility. Mr. Yunker responded that the Committee is considering at this meeting specific functional improvement issues, and that specific jurisdictional responsibility issues, such as the reconsideration of the planned transfer to local jurisdiction of CTH M between STH 89 and CTH P, would be considered at subsequent Committee meetings.

Following the Committee's discussion on this issue, the recommendation that the plan continue to show CTH M between STH 89 and CTH P as a nonarterial facility in the Towns of Darien and Richmond was unanimously approved by the Committee.

#### Reconsider the Proposed Realignment of CTH P North of CTH A

Following Mr. Yunker's review of the draft text on the issue, Mr. Redenius stated that the Town of Richmond would recommend the removal of the proposed realignment of CTH P from the plan. Mr. Yunker responded that system continuity is essential in urban areas, but in rural areas like the Town of Richmond, the Commission staff could support the removal of the proposed realignment of CTH P north of CTH A from the plan.

Following the Committee's discussion on this issue, the Committee unanimously approved that the Walworth County jurisdictional highway system plan recommend the planned realignment of CTH P be removed from the plan.

[Secretary's Note: The following text is proposed to replace the last paragraph on page 17 of the draft text:

"The Walworth County Jurisdictional Highway Planning Committee unanimously approved a recommendation that the planned extension of CTH P be removed from the jurisdictional plan."

#### DETERMINATION OF NEXT MEETING DATE

Chairman Crawford suggested that the next meeting of the Committee occur within a month to consider whether the plan should include the long-planned extension of the USH 12 freeway, or include as an alternative the reconstruction and widening of the existing route of USH 12 to four traffic lanes. He further suggested that some time be reserved at the meeting to allow the public an opportunity to comment on the issue.

The next meeting of the planning Committee was scheduled for August 13, 2009, at 2:00 p.m. at the Walworth County Judicial Center.

[Secretary's Note: Following the meeting, the location for the meeting scheduled for August 13, 2009,

at 2:00 p.m. was changed to the Auditorium in the Walworth County Health and

Human Services Center.]

#### **ADJOURNMENT**

There being no further business to come before the Committee, the meeting was adjourned at 4:05 p.m. on a motion by Mr. Monroe, seconded by Mr. Mangold, and carried unanimously by the Committee.

[Secretary's Note: Following the meeting, Mr. Schiffleger requested that the minutes include the roster

of the Walworth County Jurisdictional Highway System Planning Committee

members, which is provided in these minutes as Attachment B.]

Respectfully submitted,

Kenneth R. Yunker Secretary

KRY/RWH/kr/mlh 7/20/09 DOC#145979 v1 - JHSP 2035 Wal Co Second Meeting Minutes July 16, 2009

Testimony by Nancy Russell, 1720 Fairview Dr., Lake Geneva, WI 53147 at Walworth County Jurisdictional Highway Planning Committee, concerning:

"Consider Alternatives to Providing Four Traffic Lanes on STH 50 through the City of Lake Geneva to Address Existing and Future Congestion"

My understanding is that this Advisory Committee will discuss and make recommendations which will be documented. First, I'd like to remind the Committee that, as a result of Smart Growth Comprehensive Planning, it was brought to the attention of the City Council and Mayor of Lake Geneva that the "Jurisdictional Highway System Plan for Walworth County" documented a four lane STH 50 through the city of Lake Geneva. The City Council voted to request removal of same and the Mayor forwarded a letter to that effect to the Walworth County Smart Growth Advisory Committee.

Changes that have or will impact traffic positively on STH 50 in Lake Geneva include:

STH 120 bypass, especially effecting a reduction in semi-truck traffic

The reconfigured Mill Street intersection with STH 50, along with the large, planned surface parking lot off Sage Street at Eastview School/Dunn Field (Dodge Street)

The planned Edwards Blvd. north connection with Sheridan Springs Road

Reasons why widening STH 50 any further will result in a worse situation:

Widening 50 will make left turns off Havenwood Drive, Country Club Drive and Lakeview Drive nearly impossible in traffic, and there is no other alternative; there is only one way in and out of these densely populated residential areas. Additionally, Curtis Street, East Street, West Street, Elmwood Avenue and Sky Lane would be impacted severely because, while there are alternative exits, they are extremely inconvenient and would put more traffic in residential areas. To add more stop signs or traffic lights on 50 would make traffic flow worse.

A great many people cross STH 50 to Library Park at marked crosswalks between Cook Street and Elmwood Avenue, where there are currently no stop signs or traffic signals. Crossing four traffic lanes would be a serious safety issue. Pedestrians cross because they park vehicles in residential areas where they don't have to be concerned about parking meters.

#### Attachment A (continued)

Lake Geneva has coped with traffic congestion on summer weekends for at least 30 years, to my knowledge. I don't believe it has gotten any worse, primarily because of actions already taken.

Informational signage on STH 12, along with the Northern Bypass, which I suggest changing to go south on STH 67 off Palmer Road to intersect with STH 50 instead of continuing on Town Hall Road to 50, are viable, in my opinion. This alternative would likely be used by those whose destination is Williams Bay, Fontana or Geneva National which would remove a great deal of flow-through traffic from Lake Geneva. I believe this alternative, along with more informational guide signs on appropriate state highways would be well received today (vs. 1991).

The "potential traffic engineering improvements" shown on Map 12a are the worse solution of all and universally disliked by the elected officials and residents of Lake Geneva, particularly the "extension of Geneva Street" which would entail taking down the historic railroad bridge, building a new bridge and losing most of the city hall parking lot. Additionally, converting Sage Street to southbound one-way and removing access to Mill Street from STH 50 is now even more unlikely because Lake Geneva is presently taking soil borings for a surface parking lot off Sage Street with westbound traffic access off STH 50 via Mill Street. Closure of Linda Lane would divert more traffic onto the Sky Lane entrance/exit onto STH 50. Sky Lane is a two lane, curvy road and is located very close to the Lakeview Drive entrance to STH 50 coming from the opposite direction. In my opinion, closing Linda Lane would cause more of a traffic safety issue than it would solve.

Thank you for your consideration,

Hancy Cussell
Nancy Russell

#### Attachment A

#### WALWORTH COUNTY JURISDICTIONAL HIGHWAY PLANNING COMMITTEE

| Construct Chairs     | Donate County Administrator Control Consists Department of Dublic  |
|----------------------|--|
| Crawford, Snane      | Deputy County Administrator – Central Services, Department of Public Works, Walworth County                        |
| Yunker, Kenneth R    | Executive Director, Southeastern Wisconsin Regional Planning Commission  |
| Abell, Joseph        | Chairman, Town of Walworth   |
| Brandemuehl, Tom     | Superintendent, Department of Public Works, Village of Mukwonago   |
| Brunner, Kevin M.    | City Manager, City of Whitewater   |
| Burwell, Dorothy C.  | Chairperson, Town of Delavan   |
| Duwe, David P        | Chairman, Town of Sugar Creek  |
| Dykstra, Diana       | President, Village of Sharon   |
| Etten, Evelyn        | President, Village of Darien   |
| Fero, Ron            | Chairman, Town of Whitewater   |
| Goad, Barry S.       | President, Village of Genoa City   |
| Hoffman, Pat         | Highway Supervisor, Town of LaGrange   |
| Johnson, Dewayne J   | Director, Southeast Region,<br>Wisconsin Department Of Transportation  |
| Jordan, Dennis       | Administrator, City of Lake Geneva   |
| Kendall, John        | Chairman, Town of Troy   |
| Lauderdale, Daniel L | Chairman, Town of Geneva   |
| Loesch, William R.   | President, Village of East Troy  |
| Logterman, Cecil R   | Chairman, Town of Darien   |
| Mangold, William R   | Chairman, Town of Lyons  |
| McComb, Dwight E     | Planning and Program Development Engineer,<br>Federal Highway Administration<br>U. S. Department of Transportation |
| Mehring, Jerry       | Superintendent, Department of Public Works, Village Williams Bay   |
| Monroe, Kenneth      | Chairman, Town of Bloomfield   |
| Redenius, Wayne      | Chairman, Town of Richmond   |
| Schiffleger, Bruno E | Citizen, Town of Lafayette   |
| Simons, James C.     | Chairman, Town of Spring Prairie   |
| Stoesser, John       | Chairman, Town of East Troy  |
| Tapson, Samuel E     | Administrator, City of Elkhorn   |
| Van Dreser, Jim      | Chairman, Walworth County Public Works Committee   |
| Vander Veen, Edward  | Chairman, Town of Sharon   |
| Watters, Todd V.     | President, Village of Walworth   |
| Wendorf, Mark E      | Director, Department of Public Works, City of Delavan  |
| Wolfgram, Jim        | Superintendent, Highway Department, Town of Linn   |
| Workman, Thomas      | Director, Department of Public Works, Village of Fontana-on-Lake<br>Geneva   |

DOC #146111 v1 07/27/09 RWH/rb

#### Appendix E-3

### MINUTES OF THE THIRD MEETING OF THE WALWORTH COUNTY JURISDICTIONAL HIGHWAY PLANNING COMMITTEE: AUGUST 13, 2009

#### Minutes of the Third Meeting of the

#### WALWORTH COUNTY JURISDICTIONAL HIGHWAY PLANNING COMMITTEE

DATE: August 13, 2009

TIME: 2:00 p.m.

PLACE: Auditorium

Health and Human Services Center Walworth County Lakeland Complex W4051 County Trunk Highway NN

Elkhorn, Wisconsin

| Members Present                     |   |
|-------------------------------------|---|
|                                     |   |
| Chairman                            | Department of Public Works, Walworth County           |
|                                     | Executive Director, SEWRPC                            |
| Secretary                           | , ~   |
| <u> </u>                            |   |
| 2                                   |   |
|                                     |   |
|                                     | Highway Supervisor, Town of LaGrange                  |
|                                     | Administrator, City of Lake Geneva                    |
|                                     |   |
|                                     |   |
|                                     | State Program Engineer, Southeast Region,             |
| (Representing Dewayne J. Johnson)   | Wisconsin Department of Transportation                |
| William R. Mangold                  |   |
|                                     |   |
| Charles G. Nass                     | Superintendent of Streets/Forestry, Department of     |
| (Representing Kevin M. Brunner)     | Public Works, City of Whitewater                      |
| Randy Parker                        | Highway Department Foreman, Town of Geneva            |
| (Representing Daniel L. Lauderdale) |   |
| Wayne Redenius                      |   |
| Nancy Russell                       | Chair, Walworth County Board of Supervisors           |
| (Representing Jim Van Dreser)       | •   |
| Bruno Schiffleger                   |   |
| Jim C. Simons                       |   |
|                                     | Director, Department of Public Works, City of Delevan |
| Terry Weter                         | Director, Department of Public Works, City of Elkhorn |
| (Representing Samuel E. Tapson)     |   |
|                                     |   |
| Guests and Staff Present            |   |
|                                     |   |
|                                     |   |
|                                     | Citizen   |
| *                                   | Public Involvement and Outreach Manager, SEWRPC       |
| John M. Anderson                    |   |

| Robert W. Arnold   |   |
|--|---|
| Sylvia Baker   | Citizen   |
| Anthony Balestrieri  | Citizen   |
| Cynthia K. Balestrieri   |   |
| Mary Balestrieri   | Citizen   |
| Chad Barrett   |   |
| Michele Barta  |   |
| Ronald J. Barta  | Citizen   |
| Becky Bechtel  |   |
|  | Department of Public Works  |
| Dori Bechtel   | Citizen   |
|  |   |
|  | Citizen   |
| · ·  | Citizen   |
| <u> </u>   | Citizen   |
| •  | Citizen   |
|  | Citizen   |
|  | Citizen   |
|  | Executive Director, Lutherdale Bible Camp   |
|  | Citizen   |
|  | Citizen   |
|  | Administrator, Walworth County  |
|  |   |
|  |   |
|  | Citizen   |
| Ryan Briinner  |   |
|  |   |
|  | Executive Vice President, Walworth County Economic  |
| Fred D. Burkhardt  | Executive Vice President, Walworth County Economic Development Alliance, Inc.   |
| Fred D. Burkhardt  | Executive Vice President, Walworth County Economic Development Alliance, IncCitizen   |
| Fred D. Burkhardt  Albert Burnell  Ellen Burnell   | Executive Vice President, Walworth County Economic Development Alliance, Inc  |
| Albert Burnell Ellen Burnell Allen Busa  | Executive Vice President, Walworth County Economic Development Alliance, Inc. Citizen Citizen Citizen   |
| Albert Burnell Ellen Burnell Allen Busa Joseph Cannestra   | Executive Vice President, Walworth County Economic Development Alliance, Inc  |
| Albert Burnell Ellen Burnell Allen Busa Joseph Cannestra Lawrence Cieslak  | Executive Vice President, Walworth County Economic Development Alliance, Inc. Citizen Citizen Citizen Citizen Citizen Citizen Citizen   |
| Albert Burnell Ellen Burnell Allen Busa Joseph Cannestra Lawrence Cieslak Kimberly Collins   | Executive Vice President, Walworth County Economic Development Alliance, Inc. Citizen Citizen Citizen Citizen Citizen Citizen Citizen Citizen   |
| Fred D. Burkhardt  Albert Burnell  Ellen Burnell  Allen Busa  Joseph Cannestra.  Lawrence Cieslak.  Kimberly Collins.  Phil Coyne.   | Executive Vice President, Walworth County Economic Development Alliance, Inc. Citizen   |
| Albert Burnell Ellen Burnell Allen Busa Joseph Cannestra Lawrence Cieslak Kimberly Collins Phil Coyne. Robert N. Cushman   | Executive Vice President, Walworth County Economic Development Alliance, Inc. Citizen   |
| Albert Burnell Ellen Burnell Allen Busa Joseph Cannestra Lawrence Cieslak Kimberly Collins Phil Coyne Robert N. Cushman Debra D'Amico  | Executive Vice President, Walworth County Economic Development Alliance, Inc. Citizen Executive Secretary, SEWRPC   |
| Fred D. Burkhardt  Albert Burnell Ellen Burnell Allen Busa Joseph Cannestra Lawrence Cieslak Kimberly Collins Phil Coyne Robert N. Cushman Debra D'Amico Eileen Dempsey  | Executive Vice President, Walworth County Economic Development Alliance, Inc. Citizen   |
| Fred D. Burkhardt  Albert Burnell Ellen Burnell Allen Busa.  Joseph Cannestra Lawrence Cieslak Kimberly Collins Phil Coyne. Robert N. Cushman Debra D'Amico Eileen Dempsey Russell Devitt.   | Executive Vice President, Walworth County Economic Development Alliance, Inc. Citizen Attorney at Law, Lauderdale Lakes District  |
| Fred D. Burkhardt  Albert Burnell Ellen Burnell Allen Busa Joseph Cannestra Lawrence Cieslak Kimberly Collins Phil Coyne Robert N. Cushman Debra D'Amico Eileen Dempsey Russell Devitt Ted Dobrick   | Executive Vice President, Walworth County Economic Development Alliance, Inc. Citizen   |
| Fred D. Burkhardt  Albert Burnell Ellen Burnell Allen Busa Joseph Cannestra Lawrence Cieslak Kimberly Collins Phil Coyne Robert N. Cushman Debra D'Amico Eileen Dempsey Russell Devitt Ted Dobrick Linda DuClos  | Executive Vice President, Walworth County Economic Development Alliance, Inc. Citizen   |
| Albert Burnell Ellen Burnell Allen Busa Joseph Cannestra Lawrence Cieslak Kimberly Collins Phil Coyne Robert N. Cushman Debra D'Amico Eileen Dempsey Russell Devitt Ted Dobrick Linda DuClos Rob Edwards   | Executive Vice President, Walworth County Economic Development Alliance, Inc. Citizen   |
| Albert Burnell Ellen Burnell Allen Busa Joseph Cannestra Lawrence Cieslak Kimberly Collins Phil Coyne Robert N. Cushman Debra D'Amico Eileen Dempsey Russell Devitt Ted Dobrick Linda DuClos Rob Edwards   | Executive Vice President, Walworth County Economic Development Alliance, Inc. Citizen   |
| Albert Burnell Ellen Burnell Allen Busa Joseph Cannestra Lawrence Cieslak Kimberly Collins Phil Coyne Robert N. Cushman Debra D'Amico Eileen Dempsey Russell Devitt Ted Dobrick Linda DuClos Rob Edwards James Ehlen   | Executive Vice President, Walworth County Economic Development Alliance, Inc. Citizen   |
| Fred D. Burkhardt  Albert Burnell Ellen Burnell Allen Busa Joseph Cannestra Lawrence Cieslak Kimberly Collins Phil Coyne Robert N. Cushman Debra D'Amico Eileen Dempsey Russell Devitt Ted Dobrick Linda DuClos Rob Edwards James Ehlen Ron Finet  | Executive Vice President, Walworth County Economic Development Alliance, Inc. Citizen   |
| Albert Burnell Ellen Burnell Allen Busa Joseph Cannestra Lawrence Cieslak Kimberly Collins Phil Coyne Robert N. Cushman Debra D'Amico Eileen Dempsey Russell Devitt Ted Dobrick Linda DuClos Rob Edwards James Ehlen Ron Finet. Chris Frank  | Executive Vice President, Walworth County Economic Development Alliance, Inc. Citizen   |
| Fred D. Burkhardt  Albert Burnell Ellen Burnell Allen Busa Joseph Cannestra Lawrence Cieslak Kimberly Collins Phil Coyne Robert N. Cushman Debra D'Amico Eileen Dempsey Russell Devitt Ted Dobrick Linda DuClos Rob Edwards James Ehlen Ron Finet Chris Frank Robert M. Frank  | Executive Vice President, Walworth County Economic Development Alliance, Inc. Citizen   |
| Fred D. Burkhardt  Albert Burnell Ellen Burnell Allen Busa Joseph Cannestra Lawrence Cieslak Kimberly Collins Phil Coyne Robert N. Cushman Debra D'Amico Eileen Dempsey Russell Devitt Ted Dobrick Linda DuClos Rob Edwards James Ehlen Ron Finet Chris Frank Robert M. Frank Rex Fritschi                                     | Executive Vice President, Walworth County Economic Development Alliance, Inc. Citizen   |
| Fred D. Burkhardt  Albert Burnell Ellen Burnell Allen Busa.  Joseph Cannestra Lawrence Cieslak Kimberly Collins Phil Coyne. Robert N. Cushman Debra D'Amico Eileen Dempsey Russell Devitt. Ted Dobrick Linda DuClos Rob Edwards James Ehlen Ron Finet. Chris Frank Robert M. Frank Rex Fritschi Marguerite R. Giannola         | Executive Vice President, Walworth County Economic Development Alliance, Inc. Citizen                                 |
| Fred D. Burkhardt  Albert Burnell Ellen Burnell Allen Busa Joseph Cannestra Lawrence Cieslak Kimberly Collins Phil Coyne Robert N. Cushman Debra D'Amico Eileen Dempsey Russell Devitt Ted Dobrick Linda DuClos Rob Edwards James Ehlen Ron Finet Chris Frank Robert M. Frank Rex Fritschi Marguerite R. Giannola Sam Giannola | Executive Vice President, Walworth County Economic Development Alliance, Inc. Citizen |

| Donald R. Hammon       | Citizan                                  |
|------------------------|--|
|                        |  |
| David Hanan            |  |
| Scott Herman           |  |
| Richard Herrick        |  |
|                        | Wisconsin Department of Transportation   |
| Paul Higdon            |  |
| Michelle Himsel        |  |
| Ryan W. Hoel           | Principal Engineer, SEWRPC               |
| Claudia Holst          | County Board Supervisor, Walworth County |
| Bruce R. Houghton, Jr. |  |
| Michael Hurlburt       |  |
| William Huxhold        |  |
| Norbert Jamnik.        |  |
| Justin Jankowski       |  |
| Jerry Janquart         |  |
| Kenneth Kaleta.        |  |
|                        |  |
| Mike Kapitan           |  |
| Neal J. Kedzie         |  |
| Russell Keske          |  |
| Fred D. Klabunde       | <b>e 3</b>                               |
| Hal Krick              |  |
| Karl Kudick            |  |
| Katrina M. Kurniati    | Intern, SEWRPC                           |
| Paul Lachat            |  |
| Diane Larsen           | Citizen                                  |
| Kevin Leahy            |  |
| Daniel Lee             |  |
| Marilyn Lester         |  |
| Mary Jo Leveque        |  |
| Robert Lindsten        |  |
| Tim Loftus             |  |
| Louis Masciopinto      |  |
| •                      |  |
| Lanette Maurina        |  |
| William J. Melendez    |  |
| Neil Memmel            |  |
| Richard J. Mertes      |  |
| Daniel Michetto        |  |
| John Nason             |  |
| Pedro Oliveira         |  |
| Myron Paddock          |  |
| Dorothy M. Papenfus    |  |
| James Parchem          | Citizen                                  |
| Karen Pecor            |  |
| Gerald Peterson        |  |
| Adolph Piek            |  |
| Charles Pope           |  |
| Larry Price            |  |
| 2011, 11100            | Department of Public Works               |
| Frank R. Raidl         |  |
| Jenny M. Ray           |  |
|                        |  |
| Seth Ricker            | Citizen                                  |

| Ronny Rohloff Sean Ryan Reporter, The Daily Reporter Marcia M. Sahag. Citizen Id Scaro. Joseph Scaro. Citizen Joseph Scaro. Citizen Cheryl Scharbach Citizen Barbara Schinke Citizen David Scurek Board Member, Walworth County Economic Development Alliance, Inc. James Seegers Citizen Noreen Seegers Citizen Raymond Seitz Citizen Barbara Senft Citizen Barbara Senft Citizen Rita Siok Alyce Smith Citizen Lynn W. B. Smith Citizen Lynn W. B. Smith Citizen Buzette Sorenson Citizen Pete Spaulding Citizen Donald D. Sukala Maryen Sterken Donald D. Sukala Maryen Sterken Citizen Robert L. Sullivan Citizen Robert L. Sullivan Citizen Rayn VanKampen Citizen Mary VanKampen Citizen Citizen Citizen Citizen Mary VanKampen Citizen  | Ronny Robloff                         | Citizen                                  |
|--|---------------------------------------|--|
| Marcia M. Sahag Citizen Ed Scaro. Citizen Ed Scaro. Citizen Joseph Scaro. Citizen Joseph Scaro. Citizen Judy Scaro. Citizen Formation of Citizen Cheryl Scharbach Citizen Barbara Schinke. Citizen David Scurek Board Member, Walworth County Economic Development Alliance, Inc. James Seegers Citizen Noreen Seegers Citizen Noreen Seegers Citizen Noreen Seegers Citizen Raymond Seitz Citizen Barbara Senft Citizen Richard Senft Citizen Richard Senft Citizen Rids Siok Citizen Rids Siok Citizen Rids Siok Citizen Rids Siok Citizen Lynn W. B. Smith Citizen Lynn W. B. Smith Citizen Edmund Sorenson Citizen Suzette Sorenson Citizen Suzette Sorenson Citizen Wayne Sterken Citizen Wayne Sterken Citizen Robert L. Sullivan Citizen Robert L. Sullivan Citizen Robert L. Sullivan Citizen Mary Vankampen Citizen Mary Wallem Citizen Gary Wallem Citizen Coren Waite Citizen Coren Waite Citizen Citizen Citizen Mary Wallem Citizen Mary Wallem Citizen Mary Wallem Citizen Mary Wallem Citizen Coren Waite Citizen Coren Waite Citizen Citizen Citizen Citizen Citizen Coren Waite Citizen Citizen Citizen Citizen Citizen Coren Waite Citizen Ci |                                       |  |
| Ed Scaro   |                                       |  |
| Joseph Scaro. Citizen Judy Scaro. Citizen Undy Scaro. Citizen Cheryl Scharbach Citizen Cheryl Scharbach Citizen Barbara Schinke Citizen David Scurek Board Member, Walworth County Economic Development Alliance, Inc. James Seegers Citizen Noreen Seegers Citizen Noreen Seegers Citizen Barbara Senft Citizen Barbara Senft Citizen Richard Senft Citizen Citizen Richard Senft Citizen Citizen Suzette Sorenson Citizen Citizen Suzette Sorenson Citizen Robert Loullivan Citizen Wayne Sterken Citizen Wayne Sterken Citizen Robert L. Sullivan Supervisor, Town of LaGrange Mary Sullivan Citizen Robert L. Sullivan Citizen Robert L. Sullivan Citizen Robert L. Sullivan Citizen Grange Mary Van Kampen Citizen Citizen Kathleen Truesdale Citizen Citizen Mary Van Kampen Citizen Citizen Coren Waite Citizen Citizen Mary Van Kampen Citizen Citizen Citizen David A. Weber County Board Supervisor, Walworth County Dennis West Citizen Citizen Citizen Citizen Citizen David A. Weber County Board Supervisor, Walworth County Dennis West Citizen Cit |                                       |  |
| Judy ScaroCitizenCheryl ScharbachCitizenBarbara SchinkeCitizenDavid ScurekBoard Member, Walworth CountyEconomic Development Alliance, Inc.James SeegersCitizenNoreen SeegersCitizenRaymond SeitzCitizenBarbara SenftCitizenRichard SenfCitizenRita SiokCitizenAlyce SmithCitizenLynn W. B. SmithCitizenEdmund SorensonCitizenSuzette SorensonCitizenSuzette SpauldingCitizenWayne SterkenCitizenDonald D. SukalaSupervisor, Town of LaGrangeMary SullivanCitizenRobert L. SullivanCitizenRobert L. SullivanCitizenKathleen TruesdaleCitizenMary VanKampenCitizenLoren WaiteCitizenMary VanKampenCitizenLoren WaiteCitizenGary WallemCitizenDavid A. WeberCounty Board Supervisor, Walworth CountyDennis WestCitizenMichael WilgingCitizenLaura D. YursCitizen  |                                       |  |
| Cheryl ScharbachCitizenBarbara SchinkeCitizenDavid ScurekBoard Member, Walworth CountyEconomic Development Alliance, Inc.James SeegersCitizenNoreen SeegersCitizenRaymond SeitzCitizenBarbara SenftCitizenRichard SenftCitizenRita SiokCitizenAlyce SmithCitizenLynn W. B. SmithCitizenEdmund SorensonCitizenSuzette SorensonCitizenPete SpauldingCitizenWayne SterkenCitizenDonald D. SukalaSupervisor, Town of LaGrangeMary SullivanCitizenRobert L. SullivanCitizenBrian TaggartCitizenKathleen TruesdaleCitizenMary VanKampenCitizenLoren WaiteCitizenGary WallemCitizenDavid A. WeberCounty Board Supervisor, Walworth CountyDennis WestCitizenMichael WilgingCitizenLaura D. YursCitizen   | *                                     |  |
| Barbara Schinke Citizen David Scurek Board Member, Walworth County Economic Development Alliance, Inc. James Seegers Citizen Noreen Seegers Citizen Raymond Seitz Citizen Barbara Senft Citizen Richard Senft Citizen Rita Siok Citizen Rita Siok Citizen Lynn W. B. Smith Citizen Lynn W. B. Smith Citizen Edmund Sorenson Citizen Suzette Sorenson Citizen Pete Spaulding Citizen David D. Sukala Supervisor, Town of LaGrange Mary Sullivan Citizen Robert L. Sullivan Citizen Robert L. Sullivan Citizen Mary Sullivan Citizen Mary Sullivan Citizen Robert L. Sullivan Citizen Mary Sullivan Citizen Robert L. Sullivan Citizen Ro | •                                     |  |
| David ScurekBoard Member, Walworth CountyJames SeegersCitizenNoreen SeegersCitizenRaymond SeitzCitizenBarbara SenftCitizenRichard SenftCitizenRita SiokCitizenAlyce SmithCitizenLynn W. B. SmithCitizenEdmund SorensonCitizenSuzette SorensonCitizenPete SpauldingCitizenWayne SterkenCitizenDonald D. SukalaSupervisor, Town of LaGrangeMary SullivanCitizenRobert L. SullivanCitizenBrian TaggartCitizenKathleen TruesdaleCitizenMary VanKampenCitizenLoren WaiteCitizenGary WallemCitizenDavid A. WeberCounty Board Supervisor, Walworth CountyDennis WestCounty Board Supervisor, Walworth CountyDennis WestCitizenMichael WilgingCitizenLaura D. YursCitizen  | •                                     |  |
| Economic Development Alliance, Inc.  James Seegers Citizen Noreen Seegers Citizen Raymond Seitz Citizen Barbara Senft Citizen Richard Senft Citizen Rita Siok Citizen Rita Siok Citizen Alyce Smith Citizen Lynn W. B. Smith Citizen Lynn W. B. Smith Citizen Edmund Sorenson Citizen Suzette Sorenson Citizen Suzette Sorenson Citizen Pete Spaulding Citizen Wayne Sterken Citizen Donald D. Sukala Supervisor, Town of LaGrange Mary Sullivan Citizen Robert L. Sullivan Citizen Robert L. Sullivan Citizen Rathleen Truesdale Citizen Mary VanKampen Citizen Mary VanKampen Citizen Corn Waite Citizen County Board Supervisor, Walworth County Dennis West County Dennis West Citizen Michael Wilging Citizen Loren Michael Wilging Citizen Loren Michael Wilging Citizen Loren D. Yurs Citizen   |                                       |  |
| James Seegers Citizen Noreen Seegers Citizen Raymond Seitz Citizen Barbara Senft Citizen Richard Senft Citizen Rita Siok Citizen Alyce Smith Citizen Lynn W. B. Smith Citizen Lynn W. B. Smith Citizen Edmund Sorenson Citizen Suzette Sorenson Citizen Pete Spaulding Citizen Wayne Sterken Citizen Donald D. Sukala Supervisor, Town of LaGrange Mary Sullivan Citizen Robert L. Sullivan Citizen Brian Taggart Citizen Kathleen Truesdale Citizen Mary VanKampen Citizen Mary VanKampen Citizen Coren Waite Citizen Coren Waite Citizen Coren Waite Citizen County Board Supervisor, Walworth County Dennis West County Dennis West Citizen Michael Wilging Citizen Michael Wilging Citizen Loren Michael Wilging Citizen Loret Citizen Citizen Citizen Michael Wilging Citizen Citizen Citizen Citizen   | David Sculek                          | · · · · · · · · · · · · · · · · · · ·    |
| Noreen Seegers Citizen Raymond Seitz Citizen Barbara Senft Citizen Richard Senft Citizen Rita Siok Citizen Alyce Smith Citizen Lynn W. B. Smith Citizen Lynn W. B. Smith Citizen Suzette Sorenson Citizen Pete Spaulding Citizen Pete Spaulding Citizen Donald D. Sukala Supervisor, Town of LaGrange Mary Sullivan Citizen Robert L. Sullivan Citizen Brian Taggart Citizen Rayl Citizen Mary VanKampen Citizen Mary VanKampen Citizen David A. Weber County Board Supervisor, Walworth County Dennis West County Board Supervisor, Walworth County Dennis West County Board Supervisor, Walworth County Dennis West Citizen Citizen Michael Wilging Citizen Laura D. Yurs Citizen  | Iamas Saagars                         |  |
| Raymond Seitz  | · · · · · · · · · · · · · · · · · · · |  |
| Barbara Senft Citizen Richard Senft Citizen Rita Siok Citizen Alyce Smith Citizen Lynn W. B. Smith Citizen Edmund Sorenson Citizen Suzette Sorenson Citizen Pete Spaulding Citizen Wayne Sterken Citizen Donald D. Sukala Supervisor, Town of LaGrange Mary Sullivan Citizen Robert L. Sullivan Citizen Brian Taggart Citizen Rathleen Truesdale Citizen Mary VanKampen Citizen Corn Waite Citizen County Board Supervisor, Walworth County Dennis West County Dennis West Citizen Michael Wilging Citizen Laura D. Yurs Citizen   | <u> </u>                              |  |
| Richard Senft Citizen Rita Siok Citizen Alyce Smith Citizen Lynn W. B. Smith Citizen Edmund Sorenson Citizen Suzette Sorenson Citizen Pete Spaulding Citizen Wayne Sterken Citizen Donald D. Sukala Supervisor, Town of LaGrange Mary Sullivan Citizen Robert L. Sullivan Citizen Brian Taggart Citizen Kathleen Truesdale Citizen Mary VanKampen Citizen Mary VanKampen Citizen Gary Wallem Citizen Gary Wallem Citizen David A. Weber County Board Supervisor, Walworth County Dennis West Citizen Michael Wilging Citizen Laura D. Yurs Citizen   | ·                                     |  |
| Rita Siok Citizen Alyce Smith Citizen Lynn W. B. Smith Citizen Edmund Sorenson Citizen Suzette Sorenson Citizen Pete Spaulding Citizen Wayne Sterken Citizen Donald D. Sukala Supervisor, Town of LaGrange Mary Sullivan Citizen Robert L. Sullivan Citizen Brian Taggart Citizen Kathleen Truesdale Citizen Mary VanKampen Citizen Loren Waite Citizen Gary Wallem Citizen David A. Weber County Board Supervisor, Walworth County Dennis West Citizen Michael Wilging Citizen Laura D. Yurs Citizen  |                                       |  |
| Alyce Smith Citizen Lynn W. B. Smith Citizen Edmund Sorenson Citizen Suzette Sorenson Citizen Pete Spaulding Citizen Wayne Sterken Citizen Donald D. Sukala Supervisor, Town of LaGrange Mary Sullivan Citizen Robert L. Sullivan Citizen Brian Taggart Citizen Kathleen Truesdale Citizen Mary VanKampen Citizen Loren Waite Citizen Gary Wallem Citizen David A. Weber County Board Supervisor, Walworth County Dennis West Citizen Michael Wilging Citizen Laura D. Yurs Citizen  |                                       |  |
| Lynn W. B. Smith Citizen Edmund Sorenson Citizen Suzette Sorenson Citizen Pete Spaulding Citizen Wayne Sterken Citizen Donald D. Sukala Supervisor, Town of LaGrange Mary Sullivan Citizen Robert L. Sullivan Citizen Brian Taggart Citizen Kathleen Truesdale Citizen Mary VanKampen Citizen Loren Waite Citizen Gary Wallem Citizen David A. Weber County Board Supervisor, Walworth County Dennis West Citizen Michael Wilging Citizen Laura D. Yurs Citizen  |                                       |  |
| Edmund Sorenson Citizen Suzette Sorenson Citizen Pete Spaulding Citizen Wayne Sterken Citizen Donald D. Sukala Supervisor, Town of LaGrange Mary Sullivan Citizen Robert L. Sullivan Citizen Brian Taggart Citizen Kathleen Truesdale Citizen Mary VanKampen Citizen Loren Waite Citizen Gary Wallem Citizen David A. Weber County Board Supervisor, Walworth County Dennis West Citizen Michael Wilging Citizen Laura D. Yurs Citizen   | •                                     |  |
| Suzette Sorenson Citizen Pete Spaulding Citizen Wayne Sterken Citizen Donald D. Sukala Supervisor, Town of LaGrange Mary Sullivan Citizen Robert L. Sullivan Citizen Brian Taggart Citizen Kathleen Truesdale Citizen Mary VanKampen Citizen Loren Waite Citizen Gary Wallem Citizen David A. Weber County Board Supervisor, Walworth County Dennis West Citizen Michael Wilging Citizen Laura D. Yurs Citizen   | · ·                                   |  |
| Pete Spaulding Citizen Wayne Sterken Citizen Donald D. Sukala Supervisor, Town of LaGrange Mary Sullivan Citizen Robert L. Sullivan Citizen Brian Taggart Citizen Kathleen Truesdale Citizen Mary VanKampen Citizen Loren Waite Citizen Gary Wallem Citizen David A. Weber County Board Supervisor, Walworth County Dennis West Citizen Michael Wilging Citizen Laura D. Yurs Citizen  |                                       |  |
| Wayne Sterken Citizen Donald D. Sukala Supervisor, Town of LaGrange Mary Sullivan Citizen Robert L. Sullivan Citizen Brian Taggart Citizen Kathleen Truesdale Citizen Mary VanKampen Citizen Loren Waite Citizen Gary Wallem Citizen David A. Weber County Board Supervisor, Walworth County Dennis West Citizen Michael Wilging Citizen Laura D. Yurs Citizen   |                                       |  |
| Donald D. Sukala Supervisor, Town of LaGrange Mary Sullivan Citizen Robert L. Sullivan Citizen Brian Taggart Citizen Kathleen Truesdale Citizen Mary VanKampen Citizen Waite Citizen Gary Wallem Citizen Gary Wallem Citizen David A. Weber County Dennis West Citizen Michael Wilging Citizen Citizen Citizen Laura D. Yurs Citizen C |                                       |  |
| Mary Sullivan  |                                       |  |
| Robert L. Sullivan Citizen Brian Taggart Citizen Kathleen Truesdale Citizen Mary VanKampen Citizen Loren Waite Citizen Gary Wallem Citizen David A. Weber County Board Supervisor, Walworth County Dennis West Citizen Michael Wilging Citizen Laura D. Yurs Citizen   |                                       |  |
| Brian Taggart Citizen Kathleen Truesdale Citizen Mary VanKampen Citizen Loren Waite Citizen Gary Wallem Citizen David A. Weber County Board Supervisor, Walworth County Dennis West Citizen Michael Wilging Citizen Laura D. Yurs Citizen  | •                                     |  |
| Kathleen Truesdale Citizen Mary VanKampen Citizen Loren Waite Citizen Gary Wallem Citizen David A. Weber County Board Supervisor, Walworth County Dennis West Citizen Michael Wilging Citizen Laura D. Yurs Citizen  |                                       |  |
| Mary VanKampen Citizen Loren Waite Citizen Gary Wallem Citizen David A. Weber County Board Supervisor, Walworth County Dennis West Citizen Michael Wilging Citizen Laura D. Yurs Citizen   | CC                                    |  |
| Loren Waite  | Kathleen Truesdale                    |  |
| Gary Wallem  | * *                                   |  |
| David A. Weber   | Loren Waite                           |  |
| Dennis West  | Gary Wallem                           | Citizen                                  |
| Michael Wilging  | David A. Weber                        | County Board Supervisor, Walworth County |
| Laura D. Yurs  | Dennis West                           | Citizen                                  |
|  | Michael Wilging                       | Citizen                                  |
| Karen Zamin  | Laura D. Yurs                         | Citizen                                  |
|  | Karen Zamin                           | Citizen                                  |

#### ROLL CALL AND INTRODUCTIONS

Chairman Crawford called the meeting of the Walworth County Jurisdictional Highway Planning Committee to order at 2:06 p.m. He noted that attendance will be taken by sign-in sheets. He then asked the Committee members and staff who were present to introduce themselves.

Chairman Crawford stated that the purpose of this meeting was for the Committee to consider whether the Walworth County jurisdictional highway system plan should continue recommending the long planned extension of the USH 12 freeway, or as an alternative the widening of the existing route of USH 12 to four traffic lanes. He added that the Committee could also choose to recommend neither of the two alternative USH 12 improvements in the jurisdictional plan. He noted that when the Wisconsin Department of Transportation conducts preliminary engineering and environmental studies for the USH 12 corridor, they may be expected to consider both alternatives and will determine upon the conclusion of their studies which alternative would be implemented. He added that prior to the discussion of this issue by the Committee, an opportunity will be provided for the public to comment on the USH 12 alternatives.

#### **APPROVAL OF THE JULY 16, 2009, MINUTES**

Chairman Crawford noted that the minutes for the previous two meetings of the Walworth County Jurisdictional Highway Planning Committee are posted on the Commission's website (<a href="www.sewrpc.org">www.sewrpc.org</a>).

Chairman Crawford then indicated that the next item on the agenda was the consideration and approval of the minutes for the previous Committee meeting held on July 16, 2009. A motion was made by Mr. Fero to approve the July 16, 2009, minutes. The motion was seconded by Mr. Redenius, and Chairman Crawford asked if there was any discussion on the motion. Mr. Logterman noted that on page 8 in the second paragraph under the heading "Reconsider the Proposed Foundry Road Extension in the Village of Darien," the highway referenced to as "USH 12" should be "USH 14" instead. Mr. Yunker responded that the typographical error would be corrected.

Mr. Yunker then reviewed the first Secretary's Notes on page 10, indicating the Commission staff's recommendation to the Committee that CTH N between STH 20 and CTH J remain on the planned arterial street and highway system, and that Pickeral Lake Road between STH 20 and CTH J not be added to the planned arterial street and highway system. Mr. Yunker noted with respect to the second Secretary's note on Page 10 that the Commission staff has reviewed traffic counts provided by the Town of Darien for Sharon-Darien Town Line Road between USH 14 and CTH O, and the staff's recommendation that Sharon-Darien Town Line Road between USH 14 and CTH O remain on the planned arterial street and highway system. Mr. Yunker added that by approving these minutes, Committee members would also be indicating their approval of these two staff recommendations.

There being no further discussion, the minutes for the Committee meeting held on July 16, 2009, were unanimously approved as corrected.

REVIEW AND CONSIDERATION OF THE TWO ALTERNATIVE IMPROVEMENTS TO USH 12 BETWEEN THE CITIES OF ELKHORN AND WHITEWATER—THE LONG PLANNED EXTENSION OF THE USH 12 FREEWAY AND THE ALTERNATIVE OF RECONSTRUCTING AND WIDENING THE EXISTING ROUTE OF USH 12 TO FOUR TRAFFIC LANES

Chairman Crawford stated that the next item on the agenda is the solicitation of public comment on the two alternative improvements to USH 12 between the Cities of Elkhorn and Whitewater—the long planned extension of the USH 12 freeway and the alternative of reconstruction and widening the existing route of USH 12 to four traffic lanes. The following comments from the public were made:

- 1. Mr. Kenneth Kaleta stated that he had lived adjacent to USH 12 since 1973 and expressed opposition to the alternative to widen the existing route of USH 12 from two to four traffic lanes between the Cities of Elkhorn and Whitewater based on its potential impact to wetlands, residences, and a golf course along USH 12. He added that he believed that the planned extension of the USH 12 freeway is the least expensive alternative, and should continue to be recommended in the jurisdictional plan.
- 2. Mr. Lawrence Cieslak agreed with the previous speaker and stated that he was opposed to the widening of the existing route of USH 12 from two to four traffic lanes between the Cities of Elkhorn and Whitewater based on potential impacts to agricultural lands and wetlands along the route, and the belief that access to a widened existing USH 12 would be limited.

- 3. Mr. Pete Spaulding stated that he lives within 400 yards of USH 12, and expressed opposition to the alternative to widen the existing route of USH 12 from two to four traffic lanes between the Cities of Elkhorn and Whitewater based on concerns about safety, the belief that school buses would have difficulty crossing a widened USH 12, and potential impacts to businesses along the route.
- 4. Mr. Russell Keske indicated that his property would potentially be impacted by the implementation of either of the two USH 12 alternatives, and requested that the Committee select one of the two alternative improvements to USH 12 between the Cities of Elkhorn and Whitewater be recommended in the jurisdictional plan.
- 5. Ms. Rita Siok stated that she lives on USH 12, and expressed opposition to the alternative to widen the existing route of USH 12 from two to four traffic lanes between the Cities of Elkhorn and Whitewater based on the potential impacts to residences, businesses, and other existing facilities along USH 12, and the potential disturbance to the lakes adjacent to USH 12.
- 6. Mr. Sam Giannola asked why the meeting was not being held in the evening. Chairman Crawford responded that the Walworth County Jurisdictional Highway Planning Committee meetings are typically scheduled for the afternoon. Mr. Yunker added that following the completion of a preliminary recommended Walworth County jurisdictional highway system plan by the Committee, a public meeting and hearing will be held that would be scheduled for the evening.
- 7. Ms. Mary Jo Leveque expressed opposition to the planned extension of the USH 12 freeway between the Cities of Elkhorn and Whitewater based on the potential impacts to agricultural lands, wetlands, and residences. She suggested that other alternatives be considered.
- 8. Mr. Tim Loftus expressed opposition to the alternative to widen the existing route of USH 12 from two to four lanes between the Cities of Elkhorn and Whitewater, and expressed support for the plan to continue to recommend the planned extension of the USH 12 freeway between the Cities of Elkhorn and Whitewater based on the desire to preserve the rural character along the existing route of USH 12, and the belief that access to a widened USH 12 would be limited.
- 9. Mr. Jeff Bluhm stated that he is the Executive Director for the Lutherdale Ministries that is located on USH 12, and that the Lutherdale Ministries would not want to lose any of their property for right-of-way potentially needed for the widening of the existing route of USH 12 from two to four lanes.
- 10. Mr. Joseph Cannestra expressed support for the Walworth County jurisdictional highway system plan continuing to recommend the planned extension of the USH 12 freeway between the Cities of Elkhorn and Whitewater based on the belief that it would be a faster, safer, and cheaper route than widening the existing route of USH 12. He questioned whether the cost estimate for the alternative to widen existing USH 12 from two to four traffic lanes includes the cost of utility relocation.
- 11. Mr. Robert W. Arnold expressed his opposition to the Walworth County jurisdictional highway system plan continuing to recommend the extension of USH 12 between the Cities of Elkhorn and Whitewater. He stated that the freeway will not be completed in the State of Illinois, and the freeway extension in Walworth County will have a greater impact to residences, agricultural lands, and environmentally sensitive lands, as it will require the acquisition of more right-of-way than widening the existing route of USH 12 from two to four lanes. He noted that the Town of

Sugar Creek, which the planned freeway extension passes through, has indicated its opposition to the planned freeway.

12. Mr. Anthony Balestrieri stated that he has lived in Walworth County since 1956, and that he would be presenting the concerns of a group of citizens residing along existing USH 12, as summarized in the handouts provided to the Committee prior to the meeting. He stated that the group of citizens he was representing are opposed to the alternative to widen USH 12 from two to four traffic lanes between the Cities of Elkhorn and Whitewater based on concern for traffic safety, potential impacts to wetlands and existing utilities along the existing route of USH 12, and the attendant costs for relocation of homes. He added that the group supports the jurisdictional plan continuing to recommend the planned extension of USH 12 freeway. He noted that the freeway extension was a shorter route than the existing route of USH 12 between the Cities of Elkhorn and Whitewater, and results in less overall vehicle fuel consumption and air pollutant emissions, Mr. Balestrieri stated that showing neither alternative improvements to USH 12 in the jurisdictional plan would not be true planning, and that one of the two alternative improvements should be selected by the Committee. He further noted that the existing residences west of Silver Lake were built after the planned freeway was officially mapped in 1967, and that the Wisconsin Department of Transportation should have prevented them from being built. He suggested that the route of the planned freeway extension be modified to avoid these existing homes. Mr. Balestrieri further suggested that the Committee also consider the effects the alternatives would have on the quality of life and the economy of Walworth County. He stated that something needs to be done now within the USH 12 corridor between the Cities of Elkhorn and Whitewater, and recommended that Walworth County encourage the Wisconsin Department of Transportation to initiate preliminary engineering and necessary environmental impact studies. Mr. Balestrieri requested that the letter, including a signed petition, that was provided to the Committee be included in the public record.

[Secretary's Note: Attachment A to these minutes contains a copy of the letter from the concerned residents and/or landowners in the area of the Whitewater to Elkhorn section of USH 12, dated August 11, 2009, along with a summary of their concerns, a signed petition, and a listing of the homes and businesses along USH 12.

Following the meeting, Commission staff received a copy of another signed petition, as provided in Attachment B to these minutes.]

- 13. Mr. David Hanan requested that the Committee consider showing neither of the two alternative improvements to USH 12 between the Cities of Elkhorn and Whitewater in the jurisdictional plan. He then expressed particular opposition to the alternative to widen the existing route of USH 12 from two to four traffic lanes based on concerns for safety.
- 14. Mr. John M. Anderson stated that he owns a bed and breakfast inn on USH 12, and expressed opposition to the widening of the existing route of USH 12 from two to four traffic lanes between the Cities of Elkhorn and Whitewater based on the belief that there would be a loss of tax base due to acquisition of businesses and residences along USH 12. He then expressed support for the planned extension of the USH 12 freeway between the Cities of Elkhorn and Whitewater based on the planned freeway potentially being a shorter route than the existing route of USH 12 resulting in less overall fuel consumption.
- 15. Mr. William Huxhold stated that he lives between Green Lake and USH 12, and expressed support for the Walworth County jurisdictional highway system plan to continue to recommend

the planned extension of the USH 12 between the Cities of Elkhorn and Whitewater, as its implementation would remove trucks from the existing route of USH 12, potentially resulting in the reduction of traffic noise.

- 16. Mr. Michael Hurlburt stated that he lives in the Town of Sugar Creek, and expressed support for the jurisdictional plan continuing to recommend the planned extension of the USH 12 freeway between the Cities of Elkhorn and Whitewater based on the belief that its implementation may result in the construction of a bicycle path adjacent to the freeway.
- 17. Mr. John Gilmartin stated that he has lived in Walworth County for the last 22 years, and expressed opposition to the alternative to widen the existing route of USH 12 from two to four traffic lanes between the Cities of Elkhorn and Whitewater.
- 18. Ms. Norma Botma expressed opposition to both alternative improvements to USH 12 between the Cities of Elkhorn and Whitewater based on the amount of funds needed to improve USH 12, and the belief that only rehabilitation of the existing route of USH 12 should be implemented.
- 19. Ms. Marilyn Lester stated that she is a resident of the Town of Sugar Creek, and expressed support for the jurisdictional plan to continue to recommend the planned extension of the USH 12 freeway between the Cities of Elkhorn and Whitewater, as it would remove truck traffic from local roads.
- 20. Mr. Gerald Peterson stated that he was the president of the Kettle Moraine Land Trust, and that the route of the planned extension of the USH 12 freeway between the Cities of Elkhorn and Whitewater should be further studied, particularly its potential impact to environmentally sensitive areas. He expressed opposition to the alternative to widen the existing route of USH 12 from two to four traffic lanes between the Cities of Elkhorn and Whitewater as it would negatively affect the tax base for the Town of LaGrange, including potential impacts to a golf course and to the Lutherdale Ministries bible camp. He stated that engineering studies and an environmental impact statement needs to be completed now for the USH 12 corridor between the Cities of Elkhorn and Whitewater.
- 21. Ms. Eileen Dempsey stated that the officially mapped route of the planned extension of the USH 12 freeway between the Cities of Elkhorn and Whitewater splits her property in half. She suggested that the officially mapped route of the planned freeway extension be de-mapped, and a study be conducted to determine the best route for the planned extension.
- 22. Mr. Robert M. Frank stated that he lives on Plantation Road near USH 12, and that property owners were not adequately contacted regarding the alternative improvements to USH 12 between the Cities of Elkhorn and Whitewater. He further stated that costs should be estimated for each alternative improvement, and questioned how the improvements to USH 12 would benefit everyone in Walworth County and not just people who want a faster route between the Village of Richmond and the City of Madison.
- 23. Mr. Russell Devitt stated that he represents the Lauderdale Lakes Lake Management District, and expressed opposition to the alternative to widen the existing route of USH 12 from two to four traffic lanes between the Cities of Elkhorn and Whitewater based on concern for safety, and the planned extension of the USH 12 freeway potentially being a more direct route than the existing route of USH 12 between the Cities of Elkhorn and Whitewater. He added that consideration should be given to the difference in land values along the existing route of USH 12 and the route of the planned extension of the USH 12 freeway.

- 24. Ms. Kathleen Truesdale expressed opposition to the alternative of widening the existing route of USH 12 from two to four traffic lanes between the Cities of Elkhorn and Whitewater based on concern for safety, particularly at the intersection of USH 12 and CTH A.
- 25. Mr. John M. Bever questioned the estimated costs reported for the alternative improvements to USH 12 between the Cities of Elkhorn and Whitewater.
- 26. Mr. Loren Waite stated that he is the former Town Chairman of Sugar Creek, and that the property owners located along the officially mapped route of the planned extension of the USH 12 freeway have been held hostage. He stated that a decision needs to be made as to which of the two alternative improvements to USH 12 between the Cities of Elkhorn and Whitewater would be implemented.
- 27. Ms. Mary VanKampen expressed opposition to the alternative of widening the existing route of USH 12 from two to four traffic lanes between the Cities of Elkhorn and Whitewater based on the potential impacts to agricultural lands.
- 28. Ms. Lanette Maurina expressed opposition to the alternative of widening the existing route of USH 12 from two to four traffic lanes between the Cities of Elkhorn and Whitewater based on concern for traffic safety.
- 29. Mr. Richard Senft expressed opposition to the alternative of widening the existing route of USH 12 from two to four traffic lanes between the Cities of Elkhorn and Whitewater based on the belief that access to the widened USH 12 from cross streets would be difficult.
- 30. Ms. Anita Bettinger stated that a decision needs to be made as to which of the two alternative improvements to USH 12 between the Cities of Elkhorn and Whitewater will be implemented.
- 31. Mr. Robert N. Cushman stated that he lives at the intersection of STH 20 and USH 12, and that it is a dangerous intersection.
- 32. Mr. Robert L. Sullivan expressed opposition to the alternative of widening the existing route of USH 12 from two to four traffic lanes between the Cities of Elkhorn and Whitewater.

There being no other public comment, Chairman Crawford requested open discussion from the Committee members on the two alternative improvements to USH 12 between the Cities of Elkhorn and Whitewater.

Mr. Nass made a motion to continue to recommend in the Walworth County jurisdictional highway system plan the long planned extension of the USH 12 freeway between the Cities of Elkhorn and Whitewater, and to oppose the alternative of widening the existing route of USH 12 from two to four traffic lanes between the Cities of Elkhorn and Whitewater. Mr. Weter seconded the motion and Chairman Crawford asked the Committee for discussion and comments regarding the motion.

Mr. Fero stated that the Town of Whitewater is opposed to the long planned extension of the USH 12 freeway between the Cities of Elkhorn and Whitewater based on the potential impacts to agricultural lands and residences. He suggested that neither the planned extension of the USH 12 freeway, nor the alternative of widening the existing route of USH 12 between the Cities of Elkhorn and Whitewater be recommended in the Walworth County jurisdictional highway system plan.

Ms. Burwell stated that the Wisconsin Department of Transportation is currently conducting a corridor study of STH 50 between IH 43 and STH 67 in the Village and Town of Delavan, and that the Department would be considering whether to widen this segment of STH 50 to four traffic lanes. She added that the widening of STH 50 would potentially impact residences and businesses along the corridor. Ms. Burwell stated that the Town of Delavan would prefer that this segment not be widened, but understands that based on the existing and future traffic volumes, there is a need to potentially widen this section of STH 50. She noted that eventually USH 12 between the Cities of Elkhorn and Whitewater will require a similar improvement.

Mr. Logterman stated that the construction of the IH 43 freeway through Walworth County had impacts on agricultural lands. He noted, however, that since its construction, the IH 43 freeway has been a benefit to Walworth County by attracting industrial development to the County, allowing efficient travel in Walworth County, and allowing farmers within the County to more readily transport their goods.

Mr. Fero questioned whether the Illinois Department of Transportation would ever extend the USH 12 freeway through the Village of Richmond and Northeastern Illinois. He then expressed a concern for safety should the planned extension on the USH 12 freeway between the Cities of Elkhorn and Whitewater be implemented noting that there was an increase in crashes following the construction of the Whitewater bypass. He then noted that the Towns of Whitewater, LaGrange, and Sugar Creek would be impacted the most by the planned freeway extension.

Mr. Sukala stated that the Town of LaGrange is in favor of the Walworth County jurisdictional highway system plan continuing to recommend the planned extension of the USH 12 freeway between the Cities of Elkhorn and Whitewater, and opposes the alternative of widening the existing route of USH 12 from two to four traffic lanes between the Cities of Elkhorn and Whitewater.

Mr. Redenius asked whether any area within the Town of Richmond would be directly impacted by the planned extension of the USH 12 freeway between the Cities of Elkhorn and Whitewater. Chairman Crawford responded that the conceptual route of the planned freeway in the jurisdictional plan is not located within the Town of Richmond, but the route would not be established until preliminary engineering and environmental impact studies are completed.

In response to an inquiry by Mr. Redenius regarding whether the Walworth County Board acted on the two alternative improvements to USH 12, Chairman Crawford stated that the Walworth County Board of Supervisors has not acted specifically on which of the two alternative improvements be recommended in the Walworth County jurisdictional highway system plan, but the Public Works Committee of the Walworth County Board of Supervisors passed a motion directing the two Walworth County representatives on the Walworth County Jurisdictional Highway Planning Committee to vote in support of the alternative to widen the existing route of USH 12 from two to four traffic lanes between the Cities of Elkhorn and Whitewater, and to oppose the planned extension of the USH 12 freeway between the Cities of Elkhorn and Whitewater.

Mr. Duwe stated that the Town of Sugar Creek was opposed to the plan continuing to recommend the planned extension of the USH 12 freeway between the Cities of Elkhorn and Whitewater. Mr. Duwe noted that the Wisconsin Department of Transportation was considering implementing roundabouts at intersections along the existing route of USH 12 to improve safety.

Mr. Hoffman expressed concern about the potential impacts to businesses along USH 12 should the existing route of USH 12 be widened to four traffic lanes. He suggested that the planned extension of the USH 12 freeway could be initially constructed as a two-lane facility similar to the City of Whitewater bypass, and noted that its construction could occur incrementally.

In response to an inquiry by Mr. Monroe, Mr. Longtin stated that when the Department initiates preliminary engineering and environmental impact study for improvements to USH 12 between the Cities of Elkhorn and Whitewater, a number of alternatives would be considered, including a do nothing alternative. He added that when considering alternatives, the Department would attempt to minimize the impacts on environmentally sensitive lands, agricultural lands, residences and businesses. Mr. Longtin noted that during preliminary engineering there would be substantial opportunities for public involvement.

Mr. Kendall questioned whether the extension of the USH 12 freeway between the Cities of Elkhorn and Whitewater should be implemented if the freeway is not planned to be extended west of the City of Whitewater, and suggested that the necessary study of the USH 12 corridor between the Cities of Elkhorn and Whitewater by the Wisconsin Department of Transportation is needed.

Mr. Schiffleger asked if reconstruction of the existing route of USH 12 would be necessary should the planned extension of the USH 12 freeway be implemented. Mr. Yunker responded that should the planned extension of the USH 12 freeway be implemented, the existing route of USH 12 would eventually need to be reconstructed, but the widening of USH 12 to four traffic lanes would not be necessary.

Mr. Simons stated that, while he understands the concern for the loss of farmland, he believes that it would make more sense to extend the USH 12 freeway between the Cities of Elkhorn and Whitewater than to widen the existing route of USH 12 from two to four traffic lanes.

Ms. Russell inquired whether the jurisdictional plan could show neither of the two alternative improvements to USH 12 between the Cities of Elkhorn and Whitewater. Mr. Yunker responded that current traffic volumes on segments of the existing route of USH 12 between the Cities of Elkhorn and Whitewater are already approaching the design capacity of the two-lane facility, and that the plan should recognize that a capacity expansion improvement will be needed on USH 12 to accommodate future traffic volumes that are expected to exceed the design capacity of the two-lane facility. Mr. Yunker stated that the staff would recommend that the Committee select one of the two alternative improvements to be recommended in the jurisdictional plan to provide guidance to the public and governments in Walworth County and to the Wisconsin Department of Transportation. Mr. Yunker added that if the Committee decides to not recommend either alternative, the existing route of USH 12 would probably be improved incrementally segment-by-segment, as traffic volumes along the existing route exceed the design capacity of the two lane facility. Mr. Yunker noted that while the comparison of estimated costs and impacts for the two alternative improvements to USH 12, as reported in the Walworth County jurisdictional highway system plan, are at a level of detail suitable for county-wide or regional planning, the Wisconsin Department of Transportation would analyze the alternatives in greater detail during preliminary engineering and the preparation of the environmental impact statement.

Ms. Burwell stated that the officially mapped route of the planned extension of the USH 12 freeway is antiquated, and the Wisconsin Department of Transportation should conduct the necessary engineering and environmental studies to determine the route for the planned extension of the USH 12 freeway.

Mr. Jordan stated that as more land within the Towns of Sugar Creek, LaGrange, and Whitewater become developed, options for potential routes for the planned extension of the USH 12 freeway will become more limited. He further stated safety is a concern along the existing route of USH 12, and that the planned extension of the USH 12 freeway between the Cities of Elkhorn and Whitewater would potentially reduce truck traffic along the existing route of USH 12. He added that Walworth County should not have to wait another 30 years before a decision is made by the Wisconsin Department of

Transportation as to how USH 12 will be improved between the Cities of Elkhorn and Whitewater, and that the Department should initiate preliminary engineering and preparation of an environmental impact statement as soon as possible.

Based on the discussion by the Committee, Mr. Nass and Mr. Weter agreed to amend the motion to include a recommendation that the Wisconsin Department of Transportation conduct as soon as possible the necessary preliminary engineering and environmental impact assessment of the USH 12 corridor between the Cities of Elkhorn and Whitewater.

There being no further discussion on the motion, Chairman Crawford asked for the motion to be put to a vote. The motion to continue to recommend in the Walworth County jurisdictional highway system plan the long planned extension of the USH 12 freeway between the Cities of Elkhorn and Whitewater, and to oppose the alternative of widening the existing route of USH 12 from two to four traffic lanes between the Cities of Elkhorn and Whitewater, and to further recommend that the Wisconsin Department of Transportation conduct as soon as possible the necessary preliminary engineering and environmental impact assessment of the USH 12 corridor between the Cities of Elkhorn and Whitewater passed by the Walworth County Jurisdictional Highway Planning Committee by a vote of 14 ayes and 5 nays, with Chairman Crawford, Ms. Russell, Mr. Redenius, Mr. Duwe, and Mr. Fero voting against the motion.

#### **ADJOURNMENT**

There being no further business to come before the Committee, the meeting was adjourned at 4:25 p.m. on a motion by Mr. Monroe, seconded by Mr. Jordan, and carried unanimously by the Committee.

Respectfully submitted,

Kenneth R. Yunker Secretary

#146864 v3 - JHSP 2035 Wal Co Third Meeting Minutes KRY/RWH/dad/mlh 7/22/2010

August 11, 2009

Mr. Kenneth Yunker, Executive Director, SEWRPC
Mr. Shane Crawford, Director of Public Works, Walworth County
The highway planning committees of Walworth County and the
Wisconsin Department of Transportation including the Walworth
County Jurisdictional Highway Planning Committee

The residents and/or land owners of lands in the US Highway 12 area between Whitewater and Elkhorn, WI wish to submit our petitions showing that we <u>do not</u> want to see plans for US Highway 12 expanded in this area US Highway 12 is a very busy highway that should <u>not</u> be expanded to a 4 lane roadway in this heavily populated rural community.

We request that Tony Balestrieri, Russell Devitt and Pete Spaulding be allowed to give a presentation at the meeting of the Walworth County Jurisdictional Highway

Sincerely,

Concerned residents and/or land owners in the area of the Whitewater to Elkhorn section of US Highway 12

Enclosures
Our concerns
640 petitions
Numbers of homes in area
Businesses in area

Planning Committee on August 13, 2009.

To: Walco. Jurisdictional Hwy Planning Committee Thursday August 13, 2009

We respectfully urge the Planning Committee to reject all consideration of widening Hwy. 12 in its current location and continue with planning to build the bypass on the original RED LINE path established in the 1960's, (modified to accommodate the newer housing) for many reasons including the following:

- 1.SAFETY It is not a reasonable plan to put a heavily traveled 4 lane road through the most densely populated part of the Towns of LaGrange and Sugar Creek. Right now 692 homes and 73 businesses can only leave their property by getting on Hwy 12. A tiny fraction would be true if the Red Route were taken.
- 2. <u>SAFETY for School Buses and Emergency Vehicles</u>—lakes area has 4 bus runs each day. Road would be too dangerous for children to walk to get together in groups. Emergency vehicles would find it much more difficult to service persons and businesses along current Hwy 12.
- 3. <u>Environmental Study</u> The costs of the two alternatives are meaningless without a thorough Environmental Study. There are significant areas of wetlands which will have to have roads built by filling or by bridging. None of these costs are mentioned in the preliminary comparison.
- 4. Four lanes-no grade separation no median strip The SAFEST way to build a highway is with two lanes for each direction with a wide grassy median separating the two. This is how all other sections of 12 and the several bypasses have been built to date. That is this standard for all safe 4 lane traffic throughout the country. The conceptual plans to widen 12 in its current location include 4 lanes on the same grade with some mechanical barrier to separate northbound from southbound. For 50 years this current section of Hwy 12 has been recognized by the State to have more than the normal number of accidents. To construct an inferior design in this same section would undoubtedly continue this legacy.
- 5. <u>Move all utilities</u> Cost and inconvenience to so many people to move utilities including Gas line, fiber optic, phone lines and electric. None of this cost is mentioned in the cost comparison provided at the last County meeting.
- 6. <u>7 Miles Longer</u>: This 7 miles translates to 2 million gallons of fuel per year assuming 14,000 vehicles, (expected to go much higher) 18 mpg avg. for cars and trucks, (probably a bit high, maybe more realistic in the future) (All that additional carbon) Also cost to maintain the extra 7 miles to federal standards.
- 8. <u>Current businesses</u>. These people built these businesses in good faith knowing the State and County were planning to continue the Hwy 12 bypass on the RED ROUTE. Some of these businesses would have to be moved and others would find that their customers would find it just too difficult to reach them.

- 9. <u>Lake and Wetland pollution</u>- With all this extra road surface and bringing the road closer to the lake there will be considerable salt and road grime runoff which will hurt the lakes as well as the added air pollution generated with the much higher traffic, especially trucks in the most heavily populated area. With an alternative route available there is no need to encroach on the lakes and wetlands.
- 10. Access and egress: These issues are not yet addressed. We still do not know how vehicles will access this road from their home or business. We don't know how ES and County A and Hwy 20 will cross this road, stop lights? Over pass? Regardless, it will be MUCH LESS SAFE than it is today with many more vehicles.
- 11. <u>Devaluation of property</u> Realtors are already telling buyers that the expansion of Highway 12 in its current location is a possibility. This holds hostage all 692 homeowners and the 73 businesses until the decision is made.
- 12. <u>Preservation of historical homes:</u> There are several homes near 12 that were built in the 1860's including the Green, Lauderdale and Balestrieri homes.

#### Summary:

The people of the Towns of LaGrange and Sugar Creek should not have to accept less than the SAFEST road possible when a clear alternative is available nor should the future of our property be held hostage not knowing which alternative will be chosen. We need the Jurisdictional Hwy. Planning Committee to send a clear message to the State DOT that the RED ROUTE is clearly the best alternative for the people most affected by it and even though the dirt might not be turned for many years there is no reason the decision cannot be made in the near future.

**PETITION** 

The undersigned residents and/or land owners of Walworth County hereby petition Walworth County and the Wisconsin Department of Transportation to not expand plans to make US Highway 12 between Elkhorn and Whitewater, Wisconsin into a 4 lane highway on the existing route in the Walworth Jurisdictional Highway plan or Smart Growth Plans or SEWRPC plans.

| Name    | $\bigcirc$ 1 | Address        | Date             |          |           |
|---------|--------------|----------------|------------------|----------|-----------|
| ( faul  | set ,        | 1839 Division  | St 8-8-          | 09       |           |
| Cloth   | m I Tur      | 1 N 6088 Hady  | WE ROAD ELKLO    | ar. uss. | 08/06/09  |
| In      | All the      | 802 DYLAN      | OR ELRHORAN      | /        | 8/6/01    |
| Robert  | Z D wow      | 2 W5071        | ES               |          | 8/4/09    |
| Kahud   | Halsch       | W 1945 CT      | Rd 155           |          | 8/6/09    |
| CATO    | 1 1991       | W2935          | Cty Rd ES R      | EIKHOON  | 8/6/0     |
| 1 /10/6 | V En         |                | ST Peids ED      | ST TO17  | 8-6-09    |
| Lole    | al Lift      |                | he fare ETK      |          | 8/7/09    |
| tom (   | (GC HOWSE,   | W5312 CO       | MAYG A           | 8/7      | 109.      |
| (have   | Aus          | N7185 Pople    | clane Elkhar     |          | 17/109    |
| Lote 1  | Lullet       | MITID ELK      | HORN, WI.        |          | 7/09      |
| TORK    | this         |                | AWICRD           | 8/       | 7/09      |
| Ha      | Kin Xioray   | ranger N6626D  | Offedel BY FLKKO | ev 8/    | 7/09      |
| P.1.    | DKM          | mgl-1 146995 f |                  |          | 769       |
| Jan K   |              | XHIS CHEBRO    |                  |          | 18/09     |
| John on | Mhey 1       | V6702 Unevers  | tred Eller       | LILE     | 8-10-09   |
| DAB!    | Quale to     | 14736 Pebble 1 | >R Ellhorn       | out (    | 5-10-09   |
| Chac    | Schouter     | Nogracy,       | 4041L S          | 16hor    | JI 8-10-C |
| DAU     | F McGe       | e N7073 LA     | KesHore AVE      | ELKHO    | RN WIS    |
| TON     | Nelson       | US039 Cty HW   | Y A Elkhorn      | -WI      | 8/19/09   |
| Tmoth   | show         | M6631 Stallma  | Rd FIKLORN       | 8/       | 10/09     |

| r | E | н | н | 11 | 7/1 |
|---|---|---|---|----|-----|

TE III IUN

The undersigned residents and/or land owners of Walworth County hereby petition Walworth County and the Wisconsin Department of Transportation to not expand plans to make US Highway 12 between Elkhorn and Whitewater, Wisconsin into a 4 lane highway on the existing route in the Walworth Jurisdictional Highway plan or Smart Growth Plans or SEWRPC plans.

|   | Name   | Address  | Date  |  |
|---|--|--|---|--|
|   | William Vincent  |  | الم   |  |
|   | Donald D Lubada  | N7389 CTV  | ROH-Elthour -   | 8-8-09   |
|   | Allen W Rochwell   |  |   |  |
|   | William & Speak  | W5240P   | ANTATION RO ELMICEN   | 8-08-09  |
|   |  |  |   |  |
| 2 |  |  | · uhhunta Rd.   |  |
|   | THE REAL PROPERTY OF THE PROPE |  | lighted high the starter of the manuscript and made who had not an active date manufal title discussion and man   | and man or the man to the segment of the second or the sec |
|   |  | and displayer thing are spirily, according per artists the concerns personal tilly de-   |   |  |
|   |  | add regions all reflects for the special control and approximate control affects on the special control and the special contro | the contribution and the state of the state | gg genel de pyren en genel tillige dit till till en statt av dit 1770, påtil til skytte for til til gyren til sjö bridt  |
|   | all age are consistent and consistent and the first constitution and stated and the state of the first and other constitution and stated and consistent and the first constitution and  | *****************************  |   |  |
|   |  | *************  |   |  |
|   |  |  |   |  |
|   |  | and the supply of the supply o |   |  |
|   |  |  |   | ONLY IN the sing services services suprise parameters has service the subject of the full single of the size of th |
|   |  |  |   |  |
|   | plant distribute and distribute is soon of distribute and plant and an extension at the forest the forest and the sound and the sound and the sound at the sound and the sound at the sound and the sound at the soun |  |   |  |
|   |  |  |   |  |
|   |  |  | *********   |  |
|   |  |  |   |  |
|   |  |  |   |  |
|   |  |  | A second | And all the second and an an an analysis of the second and the sec |
|   |  |  |   |  |
|   | anterior con consideração, que como em como escala consideração de tenção que de tenção como esta como entre de tenção de tenç |  |   |  |

# PETITION

The undersigned residents and/or land owners of Walworth County hereby petition Walworth County and the Wisconsin Department of Transportation planning committees to <u>not</u> expand US Highway 12 between Elkhorn and Whitewater, Wisconsin into a four lane highway on the existing route in the Walworth Jurisdictional Highway plan or Smart Growth Plans or SEWRPC plans.

| Name            | Address   | Date             |
|-----------------|---|------------------|
| Day Contis      | North Northwood Dr. Elk   | horn 8/11/09     |
| Bryan Piwk      | 169/2 Greenlear cyr   | 1660- P111/05    |
| Kembera Hemp    | N6996 Northwood or Eltho  | in 8/11/09       |
| Murby Chist     | a Neary Northwood EX  | WRL 8/11/09      |
| Mary Leahy      |   | orn 8/11/09      |
| Weil Memm       | el N7005 LAKESHORE  |                  |
| Marylan Memmel  |   |                  |
| Drine Thereford | N7012 Lakeshore are   |                  |
|                 | Eld N7012 Lekeshore   | we Ellehora 8/14 |
| Reberra George  | Plf N7012 Lekeshore C<br>N7037 Lakeshore Ave. E<br>N7037 Lakeshore Ave. E | 2 Elkhorn 8/11/  |
| W &             | N7037 Lakushore Ave. E  | 11khorn 8/11/09  |
| £//600          | W5036 MIPREGRE DK. CL   |                  |
| Jol Janual      | W5048 MIDDLE LAKE EIX   | HORY 8/11/09     |
| Jest Rek        | NG957 Northwood Dr. FIKh  | on 8/12/09       |
| Kali Lik        | N6957 Northward Dr. FIXI  | 1 1              |
| 260             | N.6938 Northwood pr. Elkho  | n 8/12/09        |
|                 | N6904 Northwood Dr. Elkh  |                  |
| AL GOWN         | 1 N 7025 Cakeshore Ave ElKh   | or 8-12.09       |
| KasBabe         | W5000 Cleakerstate El   |                  |
| Rand Breber     | W5060 Cleanater Els   | Low 8-12-69      |

### PETITION

The undersigned residents and/or land owners of Walworth County hereby petition Walworth County and the Wisconsin Department of Transportation planning committees to not expand US Highway 12 between Elkhorn and Whitewater, Wisconsin into a four lane highway on the existing route in the Walworth Jurisdictional Highway plan or Smart Growth Plans or SEWRPC plans.

| Name           | Address                | Date      |
|----------------|------------------------|-----------|
| Marion Suff    | 1088 Lakesline are     |           |
| Callande (1600 | N7101 Lake shore Ave   | · 3/12/0x |
| Hoplai humpuly | N7144 Calculum air     | 8/12/09   |
| Momos A. Baux  | N716H Lakeslare Ave    | 8/12/02   |
| THE            | N7168 bale share fore  |           |
| martine D      | N7172 Lateshore Ave    | 8-12-03   |
| All the To Man | -NTITLE Lake Store AVE | 8-10-09   |
| Ser Sully Pas  | U5021 Claringter CANC  | 8-12-04   |
| Brenda Palmes  |                        | 8-12-09   |
| Nema ramer     | VV SOTT CHOTAGET (28)  | 0 14 01   |
|                |                        |           |
|                |                        |           |
|                | 7777777                |           |
|                |                        |           |
|                |                        |           |
| · \.           |                        |           |
|                |                        |           |
|                |                        |           |
|                |                        |           |
|                |                        |           |

# PETITION

The undersigned residents and/or land owners of Walworth County hereby petition Walworth County an the Wisconsin Department of Transportation planning committees to not expand US Highway 12 betwee Elkhorn and Whitewater, Wisconsin into a four lane highway on the existing route in the Walworth Jurisdictional Highway plan or Smart Growth Plans or SEWRPC plans.

| Name                                    | Address                     | Date   |
|---|-----------------------------|--|
| Dan Jegerski                            | N6916 Greenleaf Ct          | akhan, N 8/11/09   |
| Therexa Jegorski                        | 11                          | . (1   |
| CHRIS SPEAR                             | oly N6927 Greenleaf         |  |
| Jus Korke                               | W5080 Middle Poke Dr. GHorn | WIT. 8/12/09   |
| Yun Spear                               | 126927 orealoof             | C+ EDKHAMU 8   |
| <u> </u>                                |                             |  |
|   |                             | ***************************************  |
| *************************************** |                             |  |
|   |                             |  |
| ¢                                       |                             |  |
|   |                             |  |
|   |                             |  |
|   |                             |  |
| **************************************  |                             |  |
|   |                             |  |
|   |                             |  |
|   |                             |  |
|   |                             |  |
|   |                             |  |
|   |                             | The state of the s |
|   |                             |  |

| PETITION   | PETITION   |
|--|--|
| The undersigned residents and/or land owners of Walworth County hereby petition Walworth County and the Wisconsin Department of Transportation planning committees to <u>not</u> expand US Highway 12 between Elkhorn and Whitewater, Wisconsin into a four lane highway on the existing route in the Walworth Jurisdictional Highway plan or SmantGrowth Plans or SEWRPC plans. | The undersigned residents and/or land owners of Walworth County hereby petition Walworth County and the Wisconsin Department of Transportation planning committees to not expand US Highway 12 between Elkhorn and Whitewater, Wisconsin into a four lane highway on the existing route in the Walworth Jurisdictional Highway plan or Smart Growth Plans or SEWRPC plans. |
| Name Address Date Kothleen Stefanelli N7072 Lakeshoreflue Elthorn WIT 8-120  | Name Address ELICHORD WiDate 8/1969  |
| TON STETANELL: N 7072 LANGSHORE AVE TURSON W: 8-12-6,  | Tenisor Karto UN1966 Wathow Or. Elkhorn WI 8/10/07   |
|  |  |
|  |  |
|  |  |
|  |  |
|  |  |
|  |  |
| ·  | 7  |
| PETITION  The undersigned residents and/or land owners of Walworth County hereby petition Walworth County and the Wisconsin Department of Transportation planning committees to not expand US Highway 12 between Elkhorn and Whitewater, Wisconsin into a four lane highway on the existing route in the Walworth  | PETITION  The undersigned residents and/or land owners of Walworth County hereby petition Walworth County and the Wisconsin Department of Transportation planning committees to not expand US Highway 12 between Elkhorn and Whitewater, Wisconsin into a four lane highway on the existing route in the Walworth  |
| Jurisdictional Highway plan or Smart Growth Plans or SEWRPC plans.  Name  Address  Date  8/11/09  Sharm Hahan W6031 Marin Hills Truil 8/11/09  Day Aruber W5581 Plantation Rd. 8/11/09   | Jurisdictional Highway plan or Smart Growth Plans or SEWRPC plans.  Name  Address  Stoff of Mazon W5241 Stown A. P EMBor W. 4/10/09  Mancy B. Jacobson N7497 County, Club Dr Elkhorn W1 8/10/0  RD OCCOLON N7497 COUNTRY CLUB DF FLKHORN 101 8-10  |
| Molly Clarge 700 5. Woodsine Dr. 8-11-09  Sem Fels 4726 Potto Rd. 8-12.09  | John Summers W5155 Sterlingworth Ct. Elklin 8/10/0  Mit plan W5196 Joson Rd FIKHerry 5/10/09   |
| Launa Hore W5336 LAUDERDALE Dr 8-12-09   | ROBERTLSplans W7414 CONSTRUCT ELKHORN 8/10/09  |
|  |  |
|  |  |
|  |  |
|  |  |

| The undersigned residents and/or land owners of Walworth County hereby petition Walworth County and the Wisconsin Department of Transportation to not expand plans to make US Highway 12 between Elkhorn and Whitewater, Wisconsin into a 4 lane highway on the existing route in the Walworth Jurisdictional Highway plan or Smart Growth Plans or SEWRPC plans.  | The undersigned residents and/or land owners of Walworth County hereby petition Walworth County and the Wisconsin Department of Transportation to not expand plans to make US Highway 12 between Elkhom and Whitewater, Wisconsin into a 4 lane highway on the existing route in the Walworth Jurisdictional Highway plan or Smart Growth Plans or SEWRPC plans.   |
|--|--|
| Name Address Date  | Name Address Date  |
| (PULL THOMAS UN - 1525 M. FARRIMM IN EUCHIAN 8/11/09   | Susan Pearce W5528 West Shore Dr. 8/8/09   |
| TEFF De VRIES/ Jelle W5665 LANKESHORE OR EZUHANN 08/11/09  | Beuly a Pearce U5509 West Show 25thon 8/8/09   |
| Chris Burtray WSSII Evergung Elkhon 8/11/09  | Paul Panes W5528W, SHOREDR, EVEHORN 8/8/09   |
|  | Carol a. Kaulman W 5508 West Store Da Elekum 8-8-09  |
| Riane Firkus W5627 Lost nation Rd. Elkern 8-11-09  |  |
| Jane Alagen W4959 Paddock Dr. Elkhom 08/13/07  | Remeth & Kaufman W 5508 West Chore On Elthorn 8 18/09  |
|  | flutant + Mess Shares W540 Welster Dr x/8/09   |
|  | Genna MKenni W5470 Wantshore dr 8/8/09   |
| THE PARTY OF THE P | Willia Stille D W 5499 WEST SHOLD PA: HUHON 8-8-09   |
|  | 7/2 / Sty 5524 HIST D. 0 800 8/0/19/19   |
|  | The Marie Marie Villa 8/110  |
|  | Affine U 45505 west showe on El-Su 89-08   |
|  | Kich Rodgers, WS570 reportione WI 8/9/09   |
|  | NAME HOL : WS52 WETTSHOOK, WIS 8/9/09  |
| WATER SECURITY AND THE SECURITY OF THE SECURIT | White John 15526 Wistolan Wis 8/9/09   |
|  |  |
|  | Muane Celm W5539 WEST SHORE DR. ETUHORA, WI 8-9-   |
|  | Deraldine Lehn WSS39 West Shore Dr Elkhorn 8/9/2   |
|  |  |
|  |  |
|  |  |
|  |  |
|  |  |
|  |  |
|  |  |
|  |  |
|  |  |
|  |  |
|  |  |
| PETITION   | PETITION   |
| PETITION The undersigned residents and/or land owners of Walworth County hereby petition. Walworth County and the Wisconsin Department of Tenums at the second departs pended by the Second Sec | PETITION  The undersigned residents and/or land owners of Walworth County hereby petition. Walworth County and the Walward County and the |
| The undersigned residents and/or land owners of Walworth County hereby petition Walworth County and the Wisconsin Department of Transportation to not expand plans to make US Highway 12 between Elkhorn and Whitewater, Wisconsin into a 4 lane highway on the existing route in the Walworth Jurisdictional  | The undersigned residents and/or land owners of Walworth County hereby petition. Walworth County and the Wisconsin Department of Transportation to not expand plans to make US Highway 12 between Elkhorn and Whitewater, Wisconsin into a four lane highway on the existing route in the Walworth Jurisdictional  |
| The undersigned residents and/or land owners of Walworth County hereby petition. Walworth County and the Wisconsin Department of Transportation to not expand plans to make US Highway 12 between Elkhorn  | The undersigned residents and/or land owners of Walworth County hereby petition Walworth County and the Wisconsin Department of Transportation to not expand plans to make US Highway 12 between Elkhorn   |
| The undersigned residents and/or land owners of Walworth County hereby petition Walworth County and the Wisconsin Department of Transportation to not expand plans to make US Highway 12 between Elkhorn and Whitewater, Wisconsin into a 4 lane highway on the existing route in the Walworth Jurisdictional Highway plan or Smart Growth Plans or SEWRPC plans.  Name  Date  | The undersigned residents and/or land owners of Walworth County hereby petition. Walworth County and the Wisconsin Department of Transportation to not expand plans to make US Highway 12 between Elkhorn and Whitewater, Wisconsin into a four lane highway on the existing route in the Walworth Jurisdictional  |
| The undersigned residents and/or land owners of Walworth County hereby petition Walworth County and the Wisconsin Department of Transportation to not expand plans to make US Highway 12 between Elkhorn and Whitewater, Wisconsin into a 4 lane highway on the existing route in the Walworth Jurisdictional Highway plan or Smart Growth Plans or SEWRPC plans.  | The undersigned residents and/or land owners of Walworth County hereby petition. Walworth County and the Wisconsin Department of Transportation to not expand plans to make US Highway 12 between Elkhorn and Whitewater, Wisconsin into a four lane highway on the existing route in the Walworth Jurisdictional Highway plan or Smart Growth Plans or SEWRPC plans.  Name  Address  Date   |
| The undersigned residents and/or land owners of Walworth County hereby petition Walworth County and the Wisconsin Department of Transportation to not expand plans to make US Highway 12 between Elkhorn and Whitewater, Wisconsin into a 4 lane highway on the existing route in the Walworth Jurisdictional Highway plan or Smart Growth Plans or SEWRPC plans.  Name  Date  | The undersigned residents and/or land owners of Walworth County hereby petition Walworth County and the Wisconsin Department of Transportation to not expand plans to make US Highway 12 between Elkhorn and Whitewater, Wisconsin into a four lane highway on the existing route in the Walworth Jurisdictional Highway plan or Smart Growth Plans or SEWRPC plans.   |
| The undersigned residents and/or land owners of Walworth County hereby petition Walworth County and the Wisconsin Department of Transportation to not expand plans to make US Highway 12 between Elkhorn and Whitewater, Wisconsin into a 4 lane highway on the existing route in the Walworth Jurisdictional Highway plan or Smart Growth Plans or SEWRPC plans.  Name  Date  | The undersigned residents and/or land owners of Walworth County hereby petition. Walworth County and the Wisconsin Department of Transportation to not expand plans to make US Highway 12 between Elkhorn and Whitewater, Wisconsin into a four lane highway on the existing route in the Walworth Jurisdictional Highway plan or Smart Growth Plans or SEWRPC plans.  Name  Address  Date   |
| The undersigned residents and/or land owners of Walworth County hereby petition Walworth County and the Wisconsin Department of Transportation to not expand plans to make US Highway 12 between Elkhorn and Whitewater, Wisconsin into a 4 lane highway on the existing route in the Walworth Jurisdictional Highway plan or Smart Growth Plans or SEWRPC plans.  Name  Date  | The undersigned residents and/or land owners of Walworth County hereby petition. Walworth County and the Wisconsin Department of Transportation to not expand plans to make US Highway 12 between Elkhorn and Whitewater, Wisconsin into a four lane highway on the existing route in the Walworth Jurisdictional Highway plan or Smart Growth Plans or SEWRPC plans.  Name Address Date  Manilaga Justin W 5470 CR. CS. 8/13/09   |
| The undersigned residents and/or land owners of Walworth County hereby petition Walworth County and the Wisconsin Department of Transportation to not expand plans to make US Highway 12 between Elkhorn and Whitewater, Wisconsin into a 4 lane highway on the existing route in the Walworth Jurisdictional Highway plan or Smart Growth Plans or SEWRPC plans.  Name  Date  | The undersigned residents and/or land owners of Walworth County hereby petition. Walworth County and the Wisconsin Department of Transportation to not expand plans to make US Highway 12 between Elkhorn and Whitewater, Wisconsin into a four lane highway on the existing route in the Walworth Jurisdictional Highway plan or Smart Growth Plans or SEWRPC plans.  Name Address Date  Manilaga Justin W 5470 CR. CS. 8/13/09   |
| The undersigned residents and/or land owners of Walworth County hereby petition Walworth County and the Wisconsin Department of Transportation to not expand plans to make US Highway 12 between Elkhorn and Whitewater, Wisconsin into a 4 lane highway on the existing route in the Walworth Jurisdictional Highway plan or Smart Growth Plans or SEWRPC plans.  Name  Date  | The undersigned residents and/or land owners of Walworth County hereby petition. Walworth County and the Wisconsin Department of Transportation to not expand plans to make US Highway 12 between Elkhorn and Whitewater, Wisconsin into a four lane highway on the existing route in the Walworth Jurisdictional Highway plan or Smart Growth Plans or SEWRPC plans.  Name Address Date  Manilaga Justin W 5470 CR. CS. 8/13/09   |
| The undersigned residents and/or land owners of Walworth County hereby petition Walworth County and the Wisconsin Department of Transportation to not expand plans to make US Highway 12 between Elkhorn and Whitewater, Wisconsin into a 4 lane highway on the existing route in the Walworth Jurisdictional Highway plan or Smart Growth Plans or SEWRPC plans.  Name  Date  | The undersigned residents and/or land owners of Walworth County hereby petition. Walworth County and the Wisconsin Department of Transportation to not expand plans to make US Highway 12 between Elkhorn and Whitewater, Wisconsin into a four lane highway on the existing route in the Walworth Jurisdictional Highway plan or Smart Growth Plans or SEWRPC plans.  Name Address Date  Manilaga Justin W 5470 CR. CS. 8/13/09   |
| The undersigned residents and/or land owners of Walworth County hereby petition Walworth County and the Wisconsin Department of Transportation to not expand plans to make US Highway 12 between Elkhorn and Whitewater, Wisconsin into a 4 lane highway on the existing route in the Walworth Jurisdictional Highway plan or Smart Growth Plans or SEWRPC plans.  Name  Date  | The undersigned residents and/or land owners of Walworth County hereby petition. Walworth County and the Wisconsin Department of Transportation to not expand plans to make US Highway 12 between Elkhorn and Whitewater, Wisconsin into a four lane highway on the existing route in the Walworth Jurisdictional Highway plan or Smart Growth Plans or SEWRPC plans.  Name Address Date  Manilaga Justin W 5470 CR. CS. 8/13/09   |
| The undersigned residents and/or land owners of Walworth County hereby petition Walworth County and the Wisconsin Department of Transportation to not expand plans to make US Highway 12 between Elkhorn and Whitewater, Wisconsin into a 4 lane highway on the existing route in the Walworth Jurisdictional Highway plan or Smart Growth Plans or SEWRPC plans.  Name  Date  | The undersigned residents and/or land owners of Walworth County hereby petition. Walworth County and the Wisconsin Department of Transportation to not expand plans to make US Highway 12 between Elkhorn and Whitewater, Wisconsin into a four lane highway on the existing route in the Walworth Jurisdictional Highway plan or Smart Growth Plans or SEWRPC plans.  Name Address Date  Manilaga Justin W 5470 CR. CS. 8/13/09   |
| The undersigned residents and/or land owners of Walworth County hereby petition Walworth County and the Wisconsin Department of Transportation to not expand plans to make US Highway 12 between Elkhorn and Whitewater, Wisconsin into a 4 lane highway on the existing route in the Walworth Jurisdictional Highway plan or Smart Growth Plans or SEWRPC plans.  Name  Date  | The undersigned residents and/or land owners of Walworth County hereby petition. Walworth County and the Wisconsin Department of Transportation to not expand plans to make US Highway 12 between Elkhorn and Whitewater, Wisconsin into a four lane highway on the existing route in the Walworth Jurisdictional Highway plan or Smart Growth Plans or SEWRPC plans.  Name Address Date  Manilaga Justin W 5470 CR. CS. 8/13/09   |
| The undersigned residents and/or land owners of Walworth County hereby petition Walworth County and the Wisconsin Department of Transportation to not expand plans to make US Highway 12 between Elkhorn and Whitewater, Wisconsin into a 4 lane highway on the existing route in the Walworth Jurisdictional Highway plan or Smart Growth Plans or SEWRPC plans.  Name  Date  | The undersigned residents and/or land owners of Walworth County hereby petition. Walworth County and the Wisconsin Department of Transportation to not expand plans to make US Highway 12 between Elkhorn and Whitewater, Wisconsin into a four lane highway on the existing route in the Walworth Jurisdictional Highway plan or Smart Growth Plans or SEWRPC plans.  Name Address Date  Manilaga Justin W 5470 CR. CS. 8/13/09   |
| The undersigned residents and/or land owners of Walworth County hereby petition Walworth County and the Wisconsin Department of Transportation to not expand plans to make US Highway 12 between Elkhorn and Whitewater, Wisconsin into a 4 lane highway on the existing route in the Walworth Jurisdictional Highway plan or Smart Growth Plans or SEWRPC plans.  Name  Date  | The undersigned residents and/or land owners of Walworth County hereby petition. Walworth County and the Wisconsin Department of Transportation to not expand plans to make US Highway 12 between Elkhorn and Whitewater, Wisconsin into a four lane highway on the existing route in the Walworth Jurisdictional Highway plan or Smart Growth Plans or SEWRPC plans.  Name Address Date  Manilaga Justin W 5470 CR. CS. 8/13/09   |
| The undersigned residents and/or land owners of Walworth County hereby petition Walworth County and the Wisconsin Department of Transportation to not expand plans to make US Highway 12 between Elkhorn and Whitewater, Wisconsin into a 4 lane highway on the existing route in the Walworth Jurisdictional Highway plan or Smart Growth Plans or SEWRPC plans.  Name  Date  | The undersigned residents and/or land owners of Walworth County hereby petition. Walworth County and the Wisconsin Department of Transportation to not expand plans to make US Highway 12 between Elkhorn and Whitewater, Wisconsin into a four lane highway on the existing route in the Walworth Jurisdictional Highway plan or Smart Growth Plans or SEWRPC plans.  Name Address Date  Manilaga Justin W 5470 CR. CS. 8/13/09   |
| The undersigned residents and/or land owners of Walworth County hereby petition Walworth County and the Wisconsin Department of Transportation to not expand plans to make US Highway 12 between Elkhorn and Whitewater, Wisconsin into a 4 lane highway on the existing route in the Walworth Jurisdictional Highway plan or Smart Growth Plans or SEWRPC plans.  Name  Date  | The undersigned residents and/or land owners of Walworth County hereby petition. Walworth County and the Wisconsin Department of Transportation to not expand plans to make US Highway 12 between Elkhorn and Whitewater, Wisconsin into a four lane highway on the existing route in the Walworth Jurisdictional Highway plan or Smart Growth Plans or SEWRPC plans.  Name Address Date  Manilaga Justin W 5470 CR. CS. 8/13/09   |
| The undersigned residents and/or land owners of Walworth County hereby petition Walworth County and the Wisconsin Department of Transportation to not expand plans to make US Highway 12 between Elkhorn and Whitewater, Wisconsin into a 4 lane highway on the existing route in the Walworth Jurisdictional Highway plan or Smart Growth Plans or SEWRPC plans.  Name  Date  | The undersigned residents and/or land owners of Walworth County hereby petition. Walworth County and the Wisconsin Department of Transportation to not expand plans to make US Highway 12 between Elkhorn and Whitewater, Wisconsin into a four lane highway on the existing route in the Walworth Jurisdictional Highway plan or Smart Growth Plans or SEWRPC plans.  Name Address Date  Manilaga Justin W 5470 CR. CS. 8/13/09   |
| The undersigned residents and/or land owners of Walworth County hereby petition Walworth County and the Wisconsin Department of Transportation to not expand plans to make US Highway 12 between Elkhorn and Whitewater, Wisconsin into a 4 lane highway on the existing route in the Walworth Jurisdictional Highway plan or Smart Growth Plans or SEWRPC plans.  Name  Date  | The undersigned residents and/or land owners of Walworth County hereby petition. Walworth County and the Wisconsin Department of Transportation to not expand plans to make US Highway 12 between Elkhorn and Whitewater, Wisconsin into a four lane highway on the existing route in the Walworth Jurisdictional Highway plan or Smart Growth Plans or SEWRPC plans.  Name  Address  Date  Mauly G. Justu W 5470 C.R. & 3/13/09  262-742-4796   |
| The undersigned residents and/or land owners of Walworth County hereby petition Walworth County and the Wisconsin Department of Transportation to not expand plans to make US Highway 12 between Elkhorn and Whitewater, Wisconsin into a 4 lane highway on the existing route in the Walworth Jurisdictional Highway plan or Smart Growth Plans or SEWRPC plans.  Name  Address  Date   | The undersigned residents and/or land owners of Walworth County hereby petition. Walworth County and the Wisconsin Department of Transportation to not expand plans to make US Highway 12 between Elkhorn and Whitewater, Wisconsin into a four lane highway on the existing route in the Walworth Jurisdictional Highway plan or Smart Growth Plans or SEWRPC plans.  Name Address Date  Manilaga Justin W 5470 CR. CS. 8/13/09   |
| The undersigned residents and/or land owners of Walworth County hereby petition Walworth County and the Wisconsin Department of Transportation to not expand plans to make US Highway 12 between Elkhorn and Whitewater, Wisconsin into a 4 lane highway on the existing route in the Walworth Jurisdictional Highway plan or Smart Growth Plans or SEWRPC plans.  Name  Address  Date   | The undersigned residents and/or land owners of Walworth County hereby petition. Walworth County and the Wisconsin Department of Transportation to not expand plans to make US Highway 12 between Elkhorn and Whitewater, Wisconsin into a four lane highway on the existing route in the Walworth Jurisdictional Highway plan or Smart Growth Plans or SEWRPC plans.  Name  Address  Date  Mauly A Justin W 5470 C.R. 5 3/13/09  262-742-4796   |
| The undersigned residents and/or land owners of Walworth County hereby petition Walworth County and the Wisconsin Department of Transportation to not expand plans to make US Highway 12 between Elkhorn and Whitewater, Wisconsin into a 4 lane highway on the existing route in the Walworth Jurisdictional Highway plan or Smart Growth Plans or SEWRPC plans.  Name  Date  | The undersigned residents and/or land owners of Walworth County hereby petition. Walworth County and the Wisconsin Department of Transportation to not expand plans to make US Highway 12 between Elkhorn and Whitewater, Wisconsin into a four lane highway on the existing route in the Walworth Jurisdictional Highway plan or Smart Growth Plans or SEWRPC plans.  Name  Address  Date  Mauly A Justin W 5470 C.R. & 3/13/09  262-742-4796   |
| The undersigned residents and/or land owners of Walworth County hereby petition Walworth County and the Wisconsin Department of Transportation to not expand plans to make US Highway 12 between Elkhorn and Whitewater, Wisconsin into a 4 lane highway on the existing route in the Walworth Jurisdictional Highway plan or Smart Growth Plans or SEWRPC plans.  Name  Date  | The undersigned residents and/or land owners of Walworth County hereby petition. Walworth County and the Wisconsin Department of Transportation to not expand plans to make US Highway 12 between Elkhorn and Whitewater, Wisconsin into a four lane highway on the existing route in the Walworth Jurisdictional Highway plan or Smart Growth Plans or SEWRPC plans.  Name  Address  Date  Mauly G. Jude W. 5470 C.R. 5 3/13/09  262-742-4796  Plans for Highway 12  For many years it has been planned that freeway Highway 12 which ends near Elkhorn would be extended to Whitewater on the West Side of Landerdale Lakes. It has been brought up again and was discussed extended to Whitewater on the West Side of Landerdale Lakes. It has been brought up again and was discussed extended to Whitewater on the West Side of Landerdale Lakes. It has been brought up again and was discussed extended to Whitewater on the West Side of Landerdale Lakes. It has been brought up again and was discussed extended to Whitewater on the West Side of Landerdale Lakes. It has been brought up again and was discussed extended to Whitewater on the West Side of Landerdale Lakes. It has been brought up again and was discussed extended to Whitewater on the West Side of Landerdale Lakes. It has been brought up again and was discussed extended to Whitewater on the West Side of Landerdale Lakes. It has been brought up again and was discussed extended to Whitewater on the West Side of Landerdale Lakes. It has been brought up again and was discussed extended to Whitewater on the West Side of Landerdale Lakes. It has been brought up again and was discussed extended to Whitewater on the West Side of Landerdale Lakes.   |
| The undersigned residents and/or land owners of Walworth County hereby petition Walworth County and the Wisconsin Department of Transportation to not expand plans to make US Highway 12 between Elkhorn and Whitewater, Wisconsin into a 4 lane highway on the existing route in the Walworth Jurisdictional Highway plan or Smart Growth Plans or SEWRPC plans.  Name  Date  | The undersigned residents and/or land owners of Walworth County hereby petition. Walworth County and the Wisconsin Department of Transportation to not expand plans to make US Highway 12 between Elkhorn and Whitewater, Wisconsin into a four lane highway on the existing route in the Walworth Jurisdictional Highway plan or Smart Growth Plans or SEWRPC plans.  Name  Address  Date  Mauly A Justic W 5470 C.P. G.S. 8/13 09  262-742-4796  Plans for Highway 12  For many years it has been planned that freeway Highway 12 which ends near Elkhorn would be extended to Whitewater on the West Side of Lauderdale Lakes. It has been brought up again and was discussed after the Smart Growth meeting. Our County Board Chairman, Nancy Russell, said that to save money and formulated there are now considering converting our current Highway 12 to divided four ham highway in it's formula for the control of the contro |
| The undersigned residents and/or land owners of Walworth County hereby petition Walworth County and the Wisconsin Department of Transportation to not expand plans to make US Highway 12 between Elkhorn and Whitewater, Wisconsin into a 4 lane highway on the existing route in the Walworth Jurisdictional Highway plan or Smart Growth Plans or SEWRPC plans.  Name  Date  | The undersigned residents and/or land owners of Walworth County hereby petition. Walworth County and the Wisconsin Department of Transportation to not expand plans to make US Highway 12 between Elkhorn and Whitewater, Wisconsin into a four lane highway on the existing route in the Walworth Jurisdictional Highway plan or Smart Growth Plans or SEWRPC plans.  Name  Address  Date  Mauly G. Jurden W 5470 C.P. & 3/13/09  262-742-4796  Plans for Highway 12  For many years it has been planned that freeway Highway 12 which ends near Elkhorn would be extended to Whitewater on the West Side of Lauderdale Lakes. It has been brought up again and was discussed after the Smart Growth meeting. Our County Board Chairman, Nancy Russell, said that to save money and farmland they are now considering converting our current Highway 12 to a divided four tane highway in it's current location!!!! Widening Hwy 12 to a freeway in it's current location would be a disaster for the Lauderdale Lakes are 18 for the 18  |
| The undersigned residents and/or land owners of Walworth County hereby petition Walworth County and the Wisconsin Department of Transportation to not expand plans to make US Highway 12 between Elkhorn and Whitewater, Wisconsin into a 4 lane highway on the existing route in the Walworth Jurisdictional Highway plan or Smart Growth Plans or SEWRPC plans.  Name  Date  | The undersigned residents and/or land owners of Walworth County hereby petition. Walworth County and the Wisconsin Department of Transportation to not expand plans to make US Highway 12 between Elkhorn and Whitewater, Wisconsin into a four lane highway on the existing route in the Walworth Jurisdictional Highway plan or Smart Growth Plans or SEWRPC plans.  Name  Address  Date  Plans for Highway 12  For many years it has been planned that freeway Highway 12 which ends near Elkhorn would be extended to Whitewater on the West Side of Lauderdale Lakes. It has been brought up again and was discussed after the Smart Growth meeting. Our County Board Chairman, Nancy Russell, said that to save money and farmland they are now considering converting our current Highway 12 to a divided four lane highway in it's current location!!!! Widening Hwy 12 to a freeway in it's current location would be a disaster for the Lauderdale Lakes area.  The next Walworth County Jurisdictional Highway Committee meeting is scherhled? A north 12 no et a August 12 no a divident num. W4851 County America.  |
| The undersigned residents and/or land owners of Walworth County hereby petition Walworth County and the Wisconsin Department of Transportation to not expand plans to make US Highway 12 between Elkhorn and Whitewater, Wisconsin into a 4 lane highway on the existing route in the Walworth Jurisdictional Highway plan or Smart Growth Plans or SEWRPC plans.  Name  Date  | The undersigned residents and/or land owners of Walworth County hereby petition. Walworth County and the Wisconsin Department of Transportation to not expand plans to make US Highway 12 between Elkhorn and Whitewater, Wisconsin into a four lane highway on the existing route in the Walworth Jurisdictional Highway plan or Smart Growth Plans or SEWRPC plans.  Name  Address  Date  Mauly 9 Lock  W 5470 C.C. 5 3 1/3 09  262 - 742 - 4796  Plans for Highway 12  For many years it has been planned that freeway Highway 12 which ends near Elkhorn would be extended to Whitewater on the West Side of Lauderdale Lakes. It has been brought up again and was discussed after the Smart Growth meeting. Our County Board Chairman, Nancy Russell, said that to save money and farmland they are now considering converting our current Highway 12 to a divided four lane highway in it's current location!!!! Widening Hwy 12 to a freeway in it's current location would be a disaster for the Lauderdale Lakes area.  The next Walworth County Jurisdictional Highway Committee meeting is schechled for August 13, 99 at 2:00 at the Walworth County Health and Human Services Anditorium, W4051 County Nn. This is located on the South side of the road across from the Judicial Center. Please talk to your neighbors  |
| The undersigned residents and/or land owners of Walworth County hereby petition Walworth County and the Wisconsin Department of Transportation to not expand plans to make US Highway 12 between Elkhorn and Whitewater, Wisconsin into a 4 lane highway on the existing route in the Walworth Jurisdictional Highway plan or Smart Growth Plans or SEWRPC plans.  Name  Date  | The undersigned residents and/or land owners of Walworth County hereby petition Walworth County and the Wisconsin Department of Transportation to not not expand plans to make US Highway 12 between Elikhom and Whitewater, Wisconsin into a four lane highway on the existing route in the Walworth Jurisdictional Highway plan or Smart Growth Plans or SEWRPC plans.  Name  Address  Date  Plans for Highway 12  For many years it has been planned that freeway Highway 12 which ends near Elikhorn would be extended to Whitewater on the West Side of Lauderdale Lakes. It has been brought up again and was discussed after the Smart Growth meeting. Our County Board Chairman, Nancy Russell, said that to save money and farmland they are now considering converting our current Highway 12 to a divided four lane highway in it's current location!!!! Widening Hwy 12 to a freeway in it's current location would be a disaster for the Lauderdale Lakes area.  The next Walworth County Jurisdictional Highway Committee meeting is scheduled fir August 13, 09 at 2:00 at the Walworth County Health and Human Services Auditorium, W4051 County Nn. This is located on the South side of the road across from the Judicial Center. Please talk to your neighbors and plan to attend. People will be allowed to speak.  This Flichway morient will also he discussed at the next LaGrange Town meeting at 7:30 on August 10  |
| The undersigned residents and/or land owners of Walworth County hereby petition Walworth County and the Wisconsin Department of Transportation to not expand plans to make US Highway 12 between Elkhorn and Whitewater, Wisconsin into a 4 lane highway on the existing route in the Walworth Jurisdictional Highway plan or Smart Growth Plans or SEWRPC plans.  Name  Date  | The undersigned residents and/or land owners of Walworth County hereby petition. Walworth County and the Wisconsin Department of Transportation to not expand plans to make US Highway 12 between Elkhorn and Whitewater, Wisconsin into a four lane highway on the existing route in the Walworth Jurisdictional Highway plan or Smart Growth Plans or SEWRPC plans.  Name  Address  Date  Mauly 9 Lock  W 5470 C.C. 5 3 1/3 09  262 - 742 - 4796  Plans for Highway 12  For many years it has been planned that freeway Highway 12 which ends near Elkhorn would be extended to Whitewater on the West Side of Lauderdale Lakes. It has been brought up again and was discussed after the Smart Growth meeting. Our County Board Chairman, Nancy Russell, said that to save money and farmland they are now considering converting our current Highway 12 to a divided four lane highway in it's current location!!!! Widening Hwy 12 to a freeway in it's current location would be a disaster for the Lauderdale Lakes area.  The next Walworth County Jurisdictional Highway Committee meeting is schechled for August 13, 99 at 2:00 at the Walworth County Health and Human Services Anditorium, W4051 County Nn. This is located on the South side of the road across from the Judicial Center. Please talk to your neighbors  |

#### **PETITION**

The undersigned residents and/or land owners of Walworth County hereby petition Walworth County and the Wisconsin Department of Transportation to not expand plans to make US Highway 12 between Elkhorn and Whitewater, Wisconsin into a 4 lane highway on the existing route in the Walworth Jurisdictional Highway plan or Smart Growth Plans or SEWRPC plans.

| Name /              | Address        | Date                | 08/08/2009                              |
|---------------------|----------------|---------------------|---|
| Anald I Bendus      | ~ N7730 La     | WA LANE, ELK        | HORN 53/21                              |
| Emily Henderson     |                | aura Lane Elk       | . 0910017009                            |
| Bour Vana           | /              | Mariner Hil         | 1 08/08/2009                            |
| Rossel Muller       | W.5623         | FOREST RU           | EUKHON 53121                            |
| David De Angelis    |                | Firest Rel          | 14 1 08/09/7HIL                         |
| JUSTIN J. JANKOW    |                |                     | 08/08/2004                              |
| JIM FRENCHY         |                | TERUNG WONTE        | 08/08/201-2121                          |
| Charlett Shannen    |                | SESTSHORE DRI       | 061/0317001                             |
| ~ 2 / / . 1         |                | HDRIVE BL           |   |
| Ken Kaleta          |                | BLB B EACH DR       | ELKHORN                                 |
| -                   |                | DR. <i>ISL</i> KNOR | ~ 12 kg kg 20 C                         |
|                     | . /            | NRO ELKHUAN         | 5312-1 OB/08/2W                         |
|                     |                | EDR EKHOUN          | 08/08/4                                 |
| V                   |                |                     | 2001                                    |
| - 1                 |                | Elkhow              |   |
|                     | 8011 Sarfevoor |                     | 12 Blos few,                            |
| Jack Potosaych N7   | 756 W. Share   | Dr Elkhor           | ~ 531219/08/a                           |
| AdoJ toto smit W6   | MY North Deve  | Eck Horn W          | 1 5212/08/08/20                         |
| Resulta O. D. D. Lu | TUTY West      | Jhue "1)            | -1 08/08/2                              |
| ,                   |                |                     |   |
|                     |                |                     | *************************************** |
|                     |                |                     |   |
|                     |                |                     |   |

# **PETITION**

The undersigned residents and/or land owners of Walworth County hereby petition Walworth County and the Wisconsin Department of Transportation to not expand plans to make US Highway 12 between Elkhorn and Whitewater, Wisconsin into a 4 lane highway on the existing route in the Walworth Jurisdictional Highway plan or Smart Growth Plans or SEWRPC plans.

| Part Kupick                             | Address N7755 LA464  | Date   | 8-10-09  |
|---|--|--|--|
|   |  |  |  |
| *************************************** |  |  |  |
|   | and Parks yet have "arrived and a delication and to simile its bloom of up through update all their governments."  | an stade dar for for pupul and an forest accounting up to sente Assessment and the sea and |  |
|   |  |  |  |
|   | ere manyer, alari ere Majanad ker et kasanan ka anka Phanaja malahiring, adag birilari eraja para aneri ke a<br>Majanaja na kasanan kanan anera anera  |  |  |
|   |  |  |  |
|   |  |  |  |
|   |  |  |  |
|   |  |  | only the same was also all suit as an 1850 feet supplied to the feet feet feet feet. |
|   |  |  |  |
|   |  |  |  |
|   | ed de signatura de desperar por especial que desperar por de participar de la companya de la participar de la companya del companya de la companya de la companya del companya de la companya del la companya del la companya de la companya de la companya de la companya de la companya del la companya d |  | iki di dinan tiki gara ait tengapayaitin dina pada ga tiki dinarah yaituda.          |
|   |  |  |  |

#### **PETITION**

The undersigned residents and/or land owners of Walworth County hereby petition Walworth County and the Wisconsin Department of Transportation to not expand plans to make US Highway 12 between Elkhom and Whitewater, Wisconsin into a 4 lane highway on the existing route in the Walworth Jurisdictional Highway plan or Smart Growth Plans or SEWRPC plans.

| Name             | Address                       | Date              | cd I          |
|------------------|-------------------------------|-------------------|---------------|
| Don Thelande     | er WSS83 Onde                 | Dr Elkhorn, W     | I 53121 48/0° |
| Donna Porz       | Sterling worth B              | 20 Bot 21 BIK4/ 8 | 18/09         |
| Don Polz         | Sterley word Bay              | Lot BUCH          | 8/8/09        |
| Whichael Bo      | REFOR NTGT/ WEST              | store Da. 80      | 18/09         |
|                  | Ford NB71 WE                  |                   |               |
|                  | J N7242 Country SIE           |                   | , ,           |
| Betty Jezins     | ki N7522 Cardinal             | Dr Ellchorn       |               |
|                  | 5605 Forest                   |                   |               |
| John Film        | 1+m 5183 Baye                 | w Elkhon          | 9-8-00        |
| Man In           | 51 13 Baye                    | m Elkhon          | 8-1-6         |
|                  | W5175 Baysh                   |                   |               |
|                  | W5175 Busho                   |                   |               |
| Warpert P. Leuns | ugn A 7635 Rena               | lell Dr. Elkhor   | n 8-9-09      |
|                  | NGGAT BIECH RS                |                   | 8-9-09        |
| gann R.          | Jam W5191 D.                  | Ay SHOUL CIL      | ON, W 8/29    |
| - Day Mary       | 6 65580 B                     | ent out Cut El    | 1/10          |
|                  | cel 25214                     |                   |               |
| Jen Daily        | N 7733 LAUSA                  | LN, EKHOEN, WI    | 8/9/09        |
| Jan Jan          | N 7733 LAUSA<br>145390 Lat 16 | by Elkhon WI      | S/ii/sul      |
| ran No. C        | NSCET COOLH                   | Il SILhon W       | 8/10/60       |
| Jet Dery         | WIBY Coc                      | the outern        | WE \$/19/00   |
| 1 16             |                               |                   | 1             |

PETITION

The undersigned residents and/or land owners of Walworth County hereby petition Walworth County and the Wisconsin Department of Transportation to not expand plans to make US Highway 12 between Elkhorn and Whitewater, Wisconsin into a 4 lane highway on the existing route in the Walworth Jurisdictional Highway plan or Smart Growth Plans or SEWRPC plans.

| Name     | Address   | Date            |
|----------|---|-----------------|
| PETTER ( | SPANLDING WS187 BAYSHASTA DIT                                 | 8/7/09          |
|          | ~   | / / *.          |
| Jan X    | Spoulding W5187 Bay Share &<br>West Low 32 Since Saffers of A | nue 8/7/09      |
| Margaret | Sp. 10.1 1.   | Hering 8/7/09   |
| MOM      | Com Lot 33 Landerdale Surtwood                                | Drive 8/7/09    |
| Wal      | Lot 34 Shores Surfavo   | of Drive 8/7/09 |
| Rande    | N 7498 BAY DR   | 8/7/99          |
| Jan as   |   | 8/7/89          |
| PHOT L.  |   | 87/09           |
| Ungmia ) | acollea WSS24 West Show EI FL                                 | em 8/7/09       |
| Dal.     | goden W5524 With Show   | Da. Ey 8/7/09   |
| Damons   | Johnson W5278 Plantation Rd                                   | 8/7/09          |
| Joan 8   | Avenagon W 5 278 Plantation                                   | Rd 8/7/09       |
| 41 pura  | & Namilton W 5137 Kater CV                                    | 8/7/09          |
| Barn     | y July W5614 Cachice  | AR. 8/7/69      |
| Geralde  | me K. Luty 2V5614 Cool Hiel.                                  |                 |
| Dancy &  | Thele WSS90 His View Con                                      | 8/7/09          |
| 1305     | Je h  | 0/7/09          |
| Loho C   |   | 8/7/09          |
| printale | Sopretry WSITI Francisco Ol                                   | 8.7.09          |
| Wellen   | Just 17617 Mr Olians  | 9-7-29          |

#### **PETITION**

The undersigned residents and/or land owners of Walworth County hereby petition Walworth County and the Wisconsin Department of Transportation to not expand plans to make US Highway 12 between Elkhorn and Whitewater, Wisconsin into a 4 lane highway on the existing route in the Walworth Jurisdictional Highway plan or Smart Growth Plans or SEWRPC plans.

| Name                  | Address       | I                  | Date /             |     |
|-----------------------|---------------|--------------------|--------------------|-----|
| Ishan Fres            | le 7607 B     | y Slog De          | 7/8/09             |     |
| Hol Kugh              | 5 \$35 - 187  | 1<br>26105660027/V | 78/09<br>278/8/09  |     |
| Francie Kri           | ik 5135 Ste   | rling worth        | Ct #37 9/8/09      |     |
| Van OHui              | woday sterl   | instrovined (      | 8-8.09             |     |
| Bill Schube           | N 7463 Com    | stry Club I        | In. Elkhorn 8/8/09 | )   |
|                       |               |                    | CT. ECKHORN 8/8/09 |     |
|                       |               |                    | Ct. Elkhorn 8/8/0  |     |
| and the second second |               |                    | Elkhorn 8/8/09     |     |
|                       |               |                    | ELKHOR 8-8-0.9     |     |
|                       |               |                    | Elkhoen 8.8-09     |     |
|                       |               |                    | Elekon 5/8/09      |     |
| Jerry Lenier          | WSIT Skeling  | week C             | TENTHORE 8/3/0)    | 9   |
|                       |               |                    | a Olhow 8/8/09     |     |
| bonne Young           | W5175 Stephin | evolthat Elk       | Chan W1 8/8/09     |     |
| Meliael I Cerly       | and W51345    | OTERINGWA          | TH UNIT ZY WISK    | 1/2 |
| Wester Donatas        | 7659 Bayshor  | e Elkham, h        | UI 8/8/09          |     |
|                       | WSI18 BAYSHOR | E EKHORN,          | W1 8/8/09          |     |
| Tamela King           | WS118 Bryshau | Elkhom             | MD 8/8/09          |     |
| 9 Com                 | W5726 LOSTA   | lation alkh        | un W: 8/8/09       |     |
| Eller Cours           |               |                    | Chonen Wi 8/8/09   |     |
| Carol Prazna          | W5583 Oci     |                    |                    |     |

# **PETITION**

The undersigned residents and/or land owners of Walworth County hereby petition Walworth County and the Wisconsin Department of Transportation planning committees to <u>not</u> expand US Highway 12 between Elkhorn and Whitewater, Wisconsin into a four lane highway on the existing route in the Walworth Interest transportation of the Property of the Prope Jurisdictional Highway plan or Smart Growth Plans or SEWRPC plans.

| Name             | Address  | Date   |
|------------------|--|--|
| DRASO STRA       | WS129 Strawberry Hill  | ran berry Hill 8-7-00<br>Rd. Elkhon wi 53121 8-7-09  |
| 1 godi Lealu     |  | HerRd BKhom WI 8-1009<br>er Rd. Elkhorn WI 8/10/09   |
| K- Leily         | W5141 Howkhunt   | er Rd. Elkhorn WI 8/10/09  |
| Joen C Litter    | ) W5113 Strank   | berig Hill Pd. Elklow W. 53121   |
| Thomas Q. Rotter | W5173 STRAWBE  | RRY HILLRY ELKHORNW, 53121   |
| Diane Schindl    | WSIG3 STRHUBERR  | Y Hill Rd Elkhorn WI 53121 8-10-9  |
| Craig Schindler  | W5163 STRAWBERRY HIL   | 1/ Rd Elkhorn WI 53121 8-10-5  |
| Dianne Lin       | ide Petble Beach 12  | ElKhom WI 53121 8/10/09  |
| Michael C. W.    | line W5+53 Type can  | 100 trail ElxHora 5312/8/10/09   |
|                  |  |  |
|                  | Throws in the large state of the set of a finding so of throws the large page of throws the large state of the large throws the large state of the |  |
|                  |  | haling in water and the popular transport from the order of the harm before a state of a size of the s |
|                  |  |  |
|                  |  |  |
|                  |  |  |
|                  |  |  |
| 14               |  |  |
|                  |  |  |
|                  |  |  |
|                  |  |  |

#### PETITION

The undersigned residents and/or land owners of Walworth County hereby petition Walworth County and the Wisconsin Department of Transportation planning committees to not expand US Highway 12 between Elkhorn and Whitewater, Wisconsin into a four lane highway on the existing route in the Walworth Jurisdictional Highway plan or Smart Growth Plans or SEWRPC plans.

| Name                           | Ado  | dress  | Date   |
|--------------------------------|--|--|--|
| Mike Parent                    | W5202  | Jason RD.  | 8/8/09   |
|                                | t W5139  | Glastatin Rd   | 8-9-09   |
| LEE FERA                       | W5123  | Partation RD   | 8-9-09   |
| STACIE FORA                    | ι(   | Ĺť   | 8-9-09   |
| Sara Zupan                     | 415090 Fa  | rm Village Lane  | 8-9-09   |
| Kerry Turcotte                 | W5202 Jas  | on Road  | 8-8-09   |
| J                              | and was an over the effective depleton to the control was early to off the Pro-Effective | The desired or an entire ST-ST-lead of an entire as combine or Quice conclude state obtaining as to delaborate | manuscus 1994, 20,5 pp. 49 Gerhal Dirac are constituente actividad per per provincia <del>de la co</del> nstituente esta   |
|                                |  |  |  |
|                                | ***************************************  |  |  |
|                                | ***************************************  |  |  |
|                                |  |  | and the Mathematical State of Company and the digitation of the part of Mathematical transformation and the State of   |
|                                | ***************************************  |  |  |
| ****************************** |  |  | the state of the s |
|                                | **************   |  | T00/7777475000000000000000000000000000000  |
|                                |  |  |  |
|                                |  |  | ******************   |
|                                |  |  |  |
|                                |  |  |  |
|                                |  |  |  |
|                                |  |  |  |
|                                |  |  |  |
|                                |  |  |  |

PETITION

The undersigned residents and/or land owners of Walworth County hereby petition Walworth County and the Wisconsin Department of Transportation to not expand plans to make US Highway 12 between Elkhom and Whitewater, Wisconsin into a 4 lane highway on the existing route in the Walworth Jurisdictional Highway plan or Smart Growth Plans or SEWRPC plans.

| Name            | Address             | Date                   |
|-----------------|---------------------|------------------------|
| Soft Kanp       | 1)7543 (quilina) Di | 8509                   |
| Wenty Klamo     | 17543 COMMIND DE    | 8/9/09                 |
| Mothak Bali     | Thicia Nosa C       | Cardena ( 191 . 8/9/09 |
| a Mag           | 15 ×7514 CAR        | DUAL DE 8-8-9          |
| Jeffeny of ruin | 6 N 7509 Cadin      | 1 Ru. 8/10/09          |
| The anges       |                     | ^ .                    |
| Care pro        | WSOOB Pleasant ja   | 16 Na B-9-09           |
| & Drot          | W5008 Pleasent      | 1                      |
| David Birtock   | W4927 Pleasant      | LK Rd 8-9-09           |
| Tamy Birstock   | W4927 Pleasant      |                        |
| Pata Pasel      | N7496 Pleasant CK   |                        |
| Rowskill        | N1496 Pleason (KE   | /                      |
|                 | 19546 CARDINAC TA.  | 3.9.09                 |
| Bers G. Nerfor  | y N7548 Cardinal    |                        |
| 1th, Attura     | \ /                 |                        |
| Roger W Dobiol  |                     |                        |
| . 1// 0         | dl N7561 Card       | 0.0                    |
| TOM PEPLIN      | w4949 DIERSAN       | T/Alt RD 3/10/09       |
| Men G & Per     | Com N 7526 CARDI    |                        |
| Patti & Petergo | , , 1/ 11           | 11 8/10/09             |
| Masandra 4 (Ca  | uacha! "            | /, /                   |
| Tanya . Peters  | Y                   | 11 8/10/09             |

#### **PETITION**

THITUN

The undersigned residents and/or land owners of Walworth County hereby petition Walworth County and the Wisconsin Department of Transportation planning committees to not expand US Highway 12 between Elkhorn and Whitewater, Wisconsin into a four lane highway on the existing route in the Walworth Jurisdictional Highway plan or Smart Growth Plans or SEWRPC plans.

|                          | Address                         | Date /                                  |
|--------------------------|---------------------------------|---|
|                          | 200 AVE ELKER WI 53121          | 8/3/2009                                |
| Malent when It N71671    | 2nd Ame ETKHORN WI 5312         | 1 8/9/2009                              |
| Swid ) = w4985           | REASANTLK RD EXKHON             | v 8.9-2009                              |
| Mary Street WX19851      | Placesant Lake Rd: Elkhor       | n 8-9-2009                              |
| 1 hb 2 w4985             | Pleasant Lake Rd; Elkhor        | n 8/9/09                                |
|                          | <u>santziake Rd; Elkhorn Wi</u> |   |
| Michael Wuster W4445 Ago | Holy arive Flkhom, WF           | 8/9/09                                  |
| Kelly Vyhowan 56 WS      | edgemendauSt ElKhorn, W         | 28/9/09                                 |
|                          | V                               |   |
|                          |                                 |   |
|                          |                                 |   |
|                          |                                 |   |
|                          |                                 |   |
|                          |                                 |   |
|                          |                                 |   |
|                          |                                 | *************************************** |
|                          |                                 |   |
|                          |                                 |   |
|                          |                                 |   |
|                          |                                 |   |
|                          |                                 | 9                                       |

# PETITION

The undersigned residents and/or land owners of Walworth County hereby petition Walworth County and the Wisconsin Department of Transportation planning committees to not expand US Highway 12 between Elkhorn and Whitewater, Wisconsin into a four lane highway on the existing route in the Walworth Jurisdictional Highway plan or Smart Growth Plans or SEWRPC plans.

| Name          | Address                        | Date                                 |
|---------------|--------------------------------|--------------------------------------|
| Cal mit       | theng AGGSL GILBERT ST         | 5-5-09                               |
| Christope 74  | Taber N6826 6.16e+ S1          | 8-8-09                               |
| Cheryl Klai   | ber Charp KCosa Nk826 Gilberts | 1. 18/08/09                          |
| Kurt Brellent | thin NG799 GILBERT ST          | 08/08/09                             |
| Robert Sticks | sey N6184 Gilbertst            | <u> </u>                             |
| Rapen Stice   |                                | 8-8-09                               |
| In I dro      | N6776 6.16et St                | 8-8-09                               |
| Kuss Drece    |                                | 5.8/09                               |
| Quet m Pour   | S N 6843 Gilbert St            | 8-8/09                               |
| David Am      | della cul cu                   | 8-8-09                               |
| Conso R Os    | menon Niesya Calbert St        | 8-9 oa                               |
| Kim Crosb     | W5160 County Rd. A             | 8-10-09                              |
|               | noshy WSILOCOUTY RDA           | 8-10-49                              |
| Scottle       | and Nogla Northwood dr         | 8-10-09                              |
|               |                                | ************************************ |
|               |                                |                                      |
|               |                                |                                      |
|               |                                |                                      |
|               |                                |                                      |
|               |                                |                                      |
| *****         |                                |                                      |

#### PETITION

PETITION

The undersigned residents and/or land owners of Walworth County hereby petition Walworth County and the Wisconsin Department of Transportation planning committees to not expand US Highway 12 between Elkhorn and Whitewater, Wisconsin into a four lane highway on the existing route in the Walworth Jurisdictional Highway plan or Smart Growth Plans or SEWRPC plans.

| Name   | Address                                 | Date     |
|--|---|----------|
| Mar  | 41.789 Lake 84.50 ist                   | <u> </u> |
| Marky Wiltrock   | 64732 Pelale Dr                         | 8/9/09   |
| Sa mar   | Neous Balton Dr                         | 8/9/69   |
| VM   | N 60066 Billiam D.                      | 8/9/27   |
| Stacy Tucker   | W4790 Bridle Run                        | 8/9/04   |
| Mbal a. Roy  | 11496 Bodle Rus                         | 8/9/09   |
| The he   | 64790 Bridle Run                        | 8/9/04   |
| South for.   | 421 6. Lines 11 St                      | 8/9/27   |
| Denera Gusto   | An N748 Carrige An                      | 8/10/09  |
| tellie Errental  | DDS14 Carrageor                         | 8/10/09  |
| My Mary  | N7560 CARRIAGE DR                       | 8-10-09  |
| Mudurhides   | 104790 Bridle Ruw                       | Shilog   |
|  |   | 1 10     |
|  |   |          |
|  |   |          |
| #101 TABLES OF BEET OF |   | ,        |
|  | **************************************  |          |
|  | *************************************** |          |
|  |   |          |
|  |   |          |
|  |   |          |

### PETITION

PETTION

The undersigned residents and/or land owners of Walworth County hereby petition Walworth County and the Wisconsin Department of Transportation planning committees to not expand US Highway 12 between Elkhorn and Whitewater, Wisconsin into a four lane highway on the existing route in the Walworth Jurisdictional Highway plan or Smart Growth Plans or SEWRPC plans.

| Name            | Address               | Date 8-07-09 |
|-----------------|-----------------------|--------------|
| Charlette Blees | N7497 Meadow Lark Wr. | 742 3885     |
| Apr 3/lei       | N7497 Meudow bark l   | 274-3885     |
| Harry Hough     | 2 W 50 84 Engle Dr.   | 742-7956     |
| Kriste Leitz    | W4984 Dunbar Or       | 8/8/09       |
| Ray Set         | W4984 Dunbar Dr       | 8/8/09       |
| Barbara Lou     | ngl W5084 Eagle Dr    | 8/8/09       |
| Man Jul         | W5092 Eg le De        | 8[8[09       |
| A Alexander     | W6345 Pierce Rd       | 8/8/09       |
| Tather Halding  | XI 7481 MEADOUXARK DR | 8/8/09       |
| Mile Galdine    | N7481 MENDOW LARE DK. | 8/8/09       |
| Pey Cyamos      | 6 n7476 mendalare D   | 5 8-8-09     |
| Phote Genousi   | 17476 meadowas & Dr   | 8/8/09       |
| RLAC            | N7476 MEADOWLARK DR   | 8-8-09       |
| Dan Volarke     | W4941 DWBAR DR        | 8-8-09       |
| MXCull          | 1 ATUKS LEADOW JAPA   | 8-8.09       |
| Frysk PAEKL     | 3KN. BROAD ST.        | 8-8-09       |
| South Maurin    | NZ416 Meghoularkor    | 8-9-09       |
| David Maurin    | N7416 Meadow Lark Dr. | 8.9.09       |
| alan Mous       | W4947 Dunly Or        | 8/9/09       |
| Janos Bless     | N7497 Medan LARK De   | 8/10/09      |

### **PETITION**

The undersigned residents and/or land owners of Walworth County hereby petition Walworth County and the Wisconsin Department of Transportation to not expand plans to make US Highway 12 between Elkhorn and Whitewater, Wisconsin into a four lane highway on the existing route in the Walworth Jurisdictional Highway plan or Smart Growth Plans or SEWRPC plans.

| Name   | Address             | Date   |
|--|---------------------|--|
| C. PLUNKETT  | 2203 CEDAR ST R.M.  | 8-7-09   |
| Claudia Michalsk   | : W49696 purk Ad    | 8/7/09   |
| Anon Fith  | N7163 Poplar Lane   | 8/7/09   |
| Lus Solarel  | 125 Elm 8t DELANON  | 8/7/09   |
| Tod Jester   | W 5092 Engle Druc   | 8/4/09   |
|  | N6776 Gilbert St.   | 8/9/09   |
| CHRISTING DUDZIK   | W5460 Acoru Way     | 8/4/09   |
|  | WELL HAF RD         | 8-9-09   |
| Lugg Muft.   | WSGOS TEHLIDRIAL Rd | 8-9-09   |
| Katring Baile  | N7156 Lakeshore Ave | 8/10/09  |
|  | imper WSIN STrawber | WM 8/10/09   |
| -  | V .                 | 3  |
|  |                     |  |
|  |                     |  |
| Angili ar fuyur na garinya fuga an isa sa an ankar an ankar di Saran bib andar an basah sarah sarah bir ankar b  |                     |  |
|  | 1                   | principles and delicate we want to all this filter and the second  |
|  |                     |  |
| All of the real property of the real parts and according to the real parts and the real p |                     | ark of page harpes to a many proving agent op any surman men, were pet their set first up the layer at 1990 to |
|  |                     |  |
|  |                     |  |
|  |                     |  |
|  |                     |  |

# **PETITION**

The undersigned residents and/or land owners of Walworth County hereby petition Walworth County and the Wisconsin Department of Transportation to not expand plans to make US Highway 12 between Elkhom and Whitewater, Wisconsin into a 4 lane highway on the existing route in the Walworth Jurisdictional Highway plan or Smart Growth Plans or SEWRPC plans.

| Name -                                  | Address  |   | Date  |   |
|---|--|---|---|---|
| Cuhrel Ch                               | - W4955 C  | skwood Dr                               | . East Tray   | 8-17-09   |
| Nancy & neyes                           | ) W4955 Oaku   | . <                                     | East Tray   | 8.7-09  |
| Ju Shat                                 | W4943 Dakwo  |   | Last Groy   | 8-7-09  |
| Jam Show                                | W4943 OAKU   | very an                                 | CAST Meny   | 08-07-09  |
|   |  |   | ı   |   |
| *************************************** |  |   |   |   |
|   |  |   |   |   |
|   |  |   |   |   |
|   |  |   |   |   |
|   |  | *************************************** |   |   |
|   |  | *****                                   |   |   |
|   |  |   |   |   |
|   |  |   |   |   |
|   |  |   | A   | ***************************************               |
|   |  |   |   | ***********   |
| ***********************                 |  |   | ***************************************   |   |
|   | ***********************  | *************************************** | 18 WAARA WAX WAX WAX WAX WAX WAX WAX WAX WAX WA   |   |
|   |  |   |   |   |
|   |  |   |   |   |
|   |  |   | redi valifica di Pierre di ultra di servizio di la propio di basini de sal sal sal sale di desal ser servizio |   |
|   | as strained by Latin Rodrich and Participation and Artist and Arti | *************************************** |   | as three pales in a property with all property of the |
|   |  |   |   |   |
|   |  |   |   |   |
|   |  |   |   |   |

Petelwar Doug Celus

#### PETITION

TETTION

The undersigned residents and/or land owners of Walworth County hereby petition Walworth County and the Wisconsin Department of Transportation to not expand plans to make US Highway 12 between Elkhorn and Whitewater, Wisconsin into a 4 lane highway on the existing route in the Walworth Jurisdictional Highway plan or Smart Growth Plans or SEWRPC plans.

| Name Royce a  | /                                       | Address      |  | Date      |          |  |
|---|---|--------------|--|-----------|----------|--|
| Wendy Pets  | yson a                                  | 15110 Siewa  | T Dr. EKHO   | rn 3      | 8-7-0    | 9  |
| Lucal La  | teum a                                  | 15120 Studos | + Dr ETHLO   | m         | 8/8/09   | )  |
| William Mice  |   | L 164 NTG    |  |           | 8/8/09   |  |
| Laura   |   |              | 5 ISTANCE  | Ellfor    | <b>5</b> | 3/8/09   |
| Kant Moul   | m h                                     | 15124 ZAY    | shore I  | ELKHORN   | 8        | 108/09   |
| Vani Zut  |   |              | dall In  |           |          | 108/09   |
| MINDAZENE   | ER N                                    | 7673 REN     | DELL Dr.   | ELKHOR    | NW18     | 18/09  |
| R. Thomas allon   |   |              | dou DR   |           |          |  |
| A.M. PICK   | Layers N                                | 1680 RENOEU  | - DR   | ECKHORN U | J(       | 3/8/09   |
| B. Miches 6.11  | Nichols W                               | 5149 Stewa   | utor E   | ECKHORN W | /        | 8/8/09   |
| Janny/ Se   | Waran V                                 | US036 Hac    | wh C   | Ophor, e  | V/       | 8-8-09   |
| 11000   |   | Ci 5/39 S    | bugget DK  | alkla     | wi       | 8/11/09  |
| Tilt  |   | W5091 H      | LAWIL  | ELKho     | nn       | 8/8-/07  |
| JAN 1   | Gyman 1                                 | (17696 1     | st noe   | + /hho    | <u> </u> | 8/9/09   |
|   | ,,,,,,,,,,,,,,,,,,,,,,,,,,,,,,,,,,,,,,, |              | graphs of the garget to deligate property of the alternation |           |          | WILE AND DESIGNATION OF THE PARTY.   |
| *****************   |   |              |  |           |          | MATERIAL AND AN APPRICATE PARTY OF A SECURITY OF A SECURIT |
|   |   |              |  |           |          |  |
|   |   |              |  |           |          |  |
| **********************  |   |              |  |           |          |  |
| ng centurahah ngajakan Arah Benggan darahah ng gasar da Albah Asu |   |              |  |           | -        |  |
|   |   |              |  |           |          |  |

PETITION

The undersigned residents and/or land owners of Walworth County hereby petition Walworth County and the Wisconsin Department of Transportation to not expand plans to make US Highway 12 between Elkhorn and Whitewater, Wisconsin into a 4 lane highway on the existing route in the Walworth Jurisdictional Highway plan or Smart Growth Plans or SEWRPC plans.

| Name?      | 1.1                        | Address      | - 1            | Date       | 400     |       |
|------------|----------------------------|--------------|----------------|------------|---------|-------|
| w/ac       | uf by (Birhisas            | W4947        | (Vakuro        | d blr      | Alle G. | 09    |
| Sem        | e Malle                    | W49560       | AKWOOD _       | DR.        | 8-6-    | -09   |
| Kay        | x R. Mueller               | W4956 Oa     | keverd         | 'aOr       | 8-6-    | 09    |
| 10,        | 2 Zugan                    | W. 4952 C    | Tohurd         | 10,        | 8-6-    | 09    |
| Car        | of Burky                   | W4952C       | akura          | d Dr.      | 8/61    | 09    |
| R          | deseure                    | 2 W4926      | Oalu           | Moor       | 8.60    | 9"    |
| Ala        | in Lerman                  | n W492       | o Oak          | evolDa     | 8.6.    | 09    |
| <u> Pa</u> | in Lenman<br>tricia a Behr | es 64947     | OHKWA          | 15 DR E071 | Vag 8   | -6-09 |
| 0          | arben Sten                 | 11 49 38     | Jukwo          | d No "     | 4 8     | -6-09 |
|            | Jan Ste                    | /V8141       | - <i>Owh</i> u | rocal Dy 4 | <u></u> | -6-0  |
|            | of Scharbace               |              |                |            |         | 6-09  |
| Oon        | nasableki                  | N8150 Upper  | Dakwoods       | Lane       | 8'-     | 6-09  |
|            | om Luly                    |              |                |            | 8       | -6-09 |
| E.Oll      | NS Burness                 | N8119 Please | nt Lake Rel    | East Yron  | 8-6     | -09   |
| £          | ee Clark (PKU)             | WHYIL HANCE  | DCK LANE,      | GAST TROY  | 8 -0    | 6-09  |
|            | ICHAEL J. U                | senter W.    | 4928 Non       | tock       |         | 6-09  |
| <u>Da</u>  | Mara a-M Th                | à W          | 1973 Oa        | kwood Dr   |         | 6-09  |
|            | 3 Mohr                     |              | 1973 Oax       | kwet Ja    |         | -09   |
|            | ach Ill                    | yn 14 4      | 959 04         | CWOOD LY   | 8.6     | - 09  |
| A          | use & lige                 | in wy9       | 5904/          | 2000 Da    | 8-6     | 705   |
| U          | X Com                      | W 49         | 63 OK          | KWOOD      | DR 8    | 9-09  |

### **PETITION**

The undersigned residents and/or land owners of Walworth County hereby petition Walworth County and the Wisconsin Department of Transportation to not expand plans to make US Highway 12 between Elkhorn and Whitewater, Wisconsin into a 4 lane highway on the existing route in the Walworth Jurisdictional Highway plan or Smart Growth Plans or SEWRPC plans.

| Name   | Address            | Da   |              |
|--|--------------------|--|--------------|
| Reeth m Ky   | ine W 5022         | 94DONACK+  | 8-7-2009     |
| Jaim Judle   | W5069 Aldon        | a ct   | 8-7-09       |
| // 1/2. 1  | VSOTA Alder        |  | 8-7-09       |
| Marlyn C. Brame  |                    |  | 8-7-09       |
| Chloc Arenz  |                    |  | 8-7-09       |
| Luch Holeut  | . (1               |  | 8-7-09       |
| /  | W6010 Mariner H    |  | 8/7/09       |
| 11 4100  | 1213 longreadle Lo |  | 8-7-09       |
| the Cal  | W5715 Nine In      | de Th  | 8/7/08       |
| allen M. Adli  | 1 W5/08 Warn       | lawaga DiET.   | KHOIR 8/7/09 |
| Cuptal Jarnatorff  |                    |  | × 8/7/09     |
| Count Jemi   | - W 5091 ald       | and Elber  | ~ 8/5/09     |
| 7  | ,                  |  | ,            |
|  |                    |  |              |
| With the distriction can find the shape of month of fronts in finding in the distriction of the shape of the  |                    |  |              |
|  |                    |  |              |
|  |                    |  |              |
|  |                    | ***************************************                                |              |
| Spranger services recording and photos and place and the pass solling as the pass and privilege and strong and |                    | Million divide all the contracts of PT for November 100 and on without |              |
|  |                    | ***************************************                                |              |
|  |                    |  |              |
|  |                    | ******************************   |              |

PETITION

The undersigned residents and/or land owners of Walworth County hereby petition Walworth County and the Wisconsin Department of Transportation to not expand plans to make US Highway 12 between Elkhorn and Whitewater, Wisconsin into a 4 lane highway on the existing route in the Walworth Jurisdictional Highway plan or Smart Growth Plans or SEWRPC plans.

| Name       |               | Address    | -0.11        | _     | ate       | 0        |
|------------|---------------|------------|--------------|-------|-----------|----------|
| Hen        | alef (4 Berl  | W 4933     | FAddock      | DR    | EIK/HORN) | 8-7-07   |
| Kan        | 45 abell      | W49351     | Page Orck O  | 2     | Phom      | 8-7-09   |
| Ma         | Modey         | W4941      | PADDOCK DX   | ` E   | 11Chorn   | 8/7/09   |
| Tim        | Wass          | W4945 P    | addak un     | Ell.  | <u> </u>  | 8-7-09   |
| CT.        | RMul          | W4944      | · Paddoca Dr | . E   | thorn     | 8-1-09   |
| She        | Lara Da Do    | Q W494     | 4 Addoen )   | h. <  | EIKhorn   | 8-1-09   |
| Lew        | amo M. Do     | WY         | 964 Podda    | KDO   | - Elkhorn | 8-7-09   |
| 2.5        | Dessi.        |            | 64 haddack   |       |           |          |
| Rus        | ell De Ba     | De W 1962  | T Paddock    | Dr. 2 | Elkhorm W | 1.8-7-09 |
| Me         | hle Mr. Bou   | a w 490    | 15 Paddock 1 | In a  | Chan In   | 8-7-09   |
| Sta        | danew ro      | 100 W49    | 85 Packtock  | DINE  | Elshonwi  | 8-7-09   |
| Chi        | istine Ghil   | ani Wso    | 11 Paddock   | Dr.   | Ukharn U  | 1 8-7-09 |
| Que        | 9 hilan       | W 50       | 11 Paddock   | DR    | EKhoRU, W | 18-209   |
| Kum        | at n. Aldreil |            |              |       |           |          |
| Can        | 1 Benton      | ^          | addock Dr    |       | ,         | 7-09     |
| Jas        | MV Dates      | W5071 Pa   | black Dr     | Elk   | hom WI 8  | -7-09    |
| En         | en A & Buston | = W5071    | Paddock O.   | Elk   | hon WI    | 8/1/9    |
| ()         | e Malint      | 1 60 50 56 | Abdona CT    | Elh   | lan WI &  | 5-7-09   |
| Mi         | e Samuel      | 45042      | Aldma Ct     | EIKL  | a w/ 8    | -7-09    |
| John       | Drochoushi    | W5073      | Aldonact     | E     | thorn WI  | 8-7-09   |
| · <u> </u> | ns Nerin      | W5019      | Aldena Ct.   | Ell   | Chorn, WI | 8-7-09   |

# **PETITION**

The undersigned residents and/or land owners of Walworth County hereby petition Walworth County and the Wisconsin Department of Transportation to not expand plans to make US Highway 12 between Elkhorn and Whitewater, Wisconsin into a 4 lane highway on the existing route in the Walworth Jurisdictional Highway plan or Smart Growth Plans or SEWRPC plans.

| Name         | Address           | Date            |                |
|--------------|-------------------|-----------------|----------------|
| acpus Cons   | of N892aW yas     | Dorshood        | 8-6-09         |
| Russel Id    | A 228 Wester      | nd Pr Elbler    | 18-6-09        |
|              | 228 Westwa        |                 |                |
| Jae Lou      |                   | TriciA St. EIKH |                |
| Time Top     | /                 |                 |                |
|              | # W5413 S         |                 |                |
| Z GWW        | - X               |                 |                |
| The Ka       | N6427             |                 |                |
| May Durate   | N4197 County      | BLP DELAUS      | W1531158       |
|              | L W3935 Hwy 50    |                 |                |
|              | Denald N63961     |                 |                |
|              | NOTOT STALL       |                 |                |
|              | Di N7185 Popla    |                 |                |
| DENNIS JOHNS | UN NS236 BOWE     | L QD ELTHOR     | N WI 8-6-0     |
|              | W4603 Leins       |                 |                |
| 10-Variet    | W4603 Leins       | MillAD FOR      | x TROY Wi S/ld |
| Carly Sta    | OF WSS12 Barley F | 2 El Dian V     | DISC 8-6-09    |
|              | Holek 1201 Glene  |                 |                |
|              | Good F. Marlet    |                 |                |
|              | world ws424 E     |                 |                |
|              | Nell 17465 MR     |                 |                |

### **PETITION**

The undersigned residents and/or land owners of Walworth County hereby petition Walworth County and the Wisconsin Department of Transportation to not expand plans to make US Highway 12 between Elkhom and Whitewater, Wisconsin into a forul men highway on the existing route in the Walworth Jurisdictional Highway plan or Smart Growth Plans or SEWRPC plans.

| Name                                    | Auditos              | Date                         |
|---|----------------------|------------------------------|
| Maria M Sielies                         | W5036 RobINDE DY     | 8/5/09                       |
| Rita Sik                                | Ce) 5241 Beblo Boh   | 8/5/09                       |
| allen & Majket                          | WS302 PEBRIEBEACH DR | 8/5/09                       |
| Buila Aigdan                            | W4988 ADBINSON DR    | 8/9/09                       |
| A                                       | W4988 108/WSON DN    | 8/9/09                       |
| Krubalis a Ran                          | e W5008 Rahmsun Dr.  | 8/9/09                       |
| PAT WILL                                | W1985 Robinson Ar    | 8/9/09                       |
| ,                                       |                      |                              |
|   |                      |                              |
|   |                      |                              |
|   |                      |                              |
|   |                      | **************************** |
|   |                      |                              |
|   |                      | *****                        |
|   |                      |                              |
|   |                      | ~~~~~~                       |
|   |                      |                              |
| *************************************** |                      |                              |
|   |                      |                              |
|   |                      |                              |
|   |                      |                              |
|   |                      |                              |

| Highway plan or Smart Growth F  | PETITION  r land owners of Walworth County hereby petition Walwansportation to not expand plans to make US Highway 12 a four lane highway on the existing route in the Walworth Plans or SEWRPC plans. | between Elkhorn  | the Wisconsin Departr<br>Elkhorn and Whitewat   | PETITION  ents and/or land owners of Walworth County hereby petiti ment of Transportation planning committees to <u>not</u> expand ter, Wisconsin into a four lane highway on the existing rou y plan or Smart Growth Plans or SEWRPC plans.           | US Highway 12 between  |
|---|--|--|---|--|--|
| Name .  | Address  | Date   | Name  | Address  | Date   |
| Jehref Gillans  | y 15036 ROBINSON P.  | 7-5-09   | Georgia K. Bulloch  |  | VI 53121 9/6   |
| well M Janiper  | art 5036 Bay out ky  | 8-5-7  | undig Bullet the  | W5328 lebbk Buch Orine Elhhom  | WI 53121 9/  |
| Michael Robert  | WS008 Robinson Drive   | 8-5-09   |   | ***************************************  |  |
|   |  |  | ***************************************   |  |  |
|   |  | under de financia de descripción de hardos de la contracto de de   | 4774574654664466465   |  |  |
|   |  |  |   |  |  |
|   |  |  |   |  |  |
|   |  |  |   |  |  |
|   |  |  |   |  |  |
| THE REPORT OF THE PROPERTY OF THE |  |  | ***************************************   |  |  |
|   |  | and the committee should read of the Strike the set the active account whe   |   |  | *************************  |
|   | 1800 Tables and 1800   |  |   |  |  |
|   |  | MANA MANA NA M |   |  |  |
|   |  |  |   |  |  |
|   |  |  |   |  |  |
|   |  |  |   |  |  |
|   |  |  |   |  |  |
|   |  |  |   |  |  |
| a dilakah tahu 1888 asah asap arah sa kata ga mahu, sa sa sa sa ga ta ga pay aray aray sa sa sa sa sa sa sa sa    |  |  |   |  |  |
| 9.  |  |  |   |  |  |
|   |  | Notes the first way window with source and first lay yet the silved as the first the east  |   |  |  |
|   |  | alicina kundin kundidiga pin menuncia malaku api manakenja pergama   | ******************  |  |  |
| the Wisconsin Department o  | PETITION  nd/or land owners of Walworth County hereby petition W   | Walnus all Cassacter and   |   | PETITION   |  |
| Jurisdictional Highway plan   | of Transportation planning committees to <u>not</u> expand US lisconsin into a four lane highway on the existing route in to or Smart Growth Plans or SEWRPC plans.                                    | Highway 12 between   | the Wisconsin Department<br>and Whitewater, Wiscons   | s and/or land owners of Walworth County hereby petition<br>at of Transportation to not expand plans to make US High<br>in into a 4 lane highway on the existing route in the Walw<br>browth Plans or SEWRPC plans.                                     | vav 12 between Elkhorn   |
| Elkhorn and Whitewater, Wi<br>Jurisdictional Highway plan<br>Name   | of Transportation planning committees to <u>not</u> expand US l  | Highway 12 between   | the Wisconsin Departmen<br>and Whitewater, Wiscons<br>Highway plan or Smart G   | nt of Transportation to not expand plans to make US High-<br>in into a 4 lane highway on the existing route in the Walw<br>rowth Plans or SEWRPC plans.  Address  Date   | vay 12 between Elkhorn<br>orth Jurisdictional  |
| Jurisdictional Highway plan   | of Transportation planning committees to not expand US lisconsin into a four lane highway on the existing route in to or Smart Growth Plans or SEWRPC plans.  Address                                  | Highway 12 between the Walworth  Date  | the Wisconsin Departmen<br>and Whitewater, Wiscons<br>Highway plan or Smart G<br>Name                                       | at of Transportation to not expand plans to make US High in into a 4 lane highway on the existing route in the Walw rowth Plans or SEWRPC plans.  Address  Date  US 18 Common Land By  8   | vay 12 between Elkhorn orth Jurisdictional   |
| Jurisdictional Highway plan   | of Transportation planning committees to <u>not</u> expand US lisconsin into a four lane highway on the existing route in to or Smart Growth Plans or SEWRPC plans.                                    | Highway 12 between<br>the Walworth   | the Wisconsin Departmen<br>and Whitewater, Wiscons<br>Highway plan or Smart G<br>Name                                       | in of Transportation to not expand plans to make US High in into a 4 lane highway on the existing route in the Walwirowth Plans or SEWRPC plans.  Address Date  1 4951 Planner Land By  Suppley US873 Bull Sy 8  | vay 12 between Elkhorn orth Jurisdictional   |
| Jurisdictional Highway plan   | of Transportation planning committees to not expand US lisconsin into a four lane highway on the existing route in to or Smart Growth Plans or SEWRPC plans.  Address                                  | Highway 12 between the Walworth  Date  | the Wisconsin Departmen and Whitewater, Wiscons Highway plan or Smart G  Name  WASSE CRAGONIC  Maggdalone Maha  Wayna Ma    | in of Transportation to not expand plans to make US High in into a 4 lane highway on the existing route in the Walw trowth Plans or SEWRPC plans.  Address  Date  1. U4951 PC-AINNT LAKE PS  8. Suppley US873 But for Sy 8  June N1073 Lakesbore Ave 8 | vay 12 between Elkhorn   orth Jurisdictional     - 7 - 0 9   - 7 - 0 9   - 7 - 5 9   - 7 |
| Jurisdictional Highway plan Name  Dias Signific   | of Transportation planning committees to not expand US lisconsin into a four lane highway on the existing route in to or Smart Growth Plans or SEWRPC plans.  Address                                  | Highway 12 between the Walworth  Date  | the Wisconsin Department and Whitewater, Wiscons Highway plan or Smart G  Name  WATE GERRONSE  Oraginalene Mana  Email Full | in of Transportation to not expand plans to make US High in into a 4 lane highway on the existing route in the Walw trowth Plans or SEWRPC plans.  Address  Date  1 4951 Perannet Lake By  8 July 173 Bakklin Sp. 8  July 17073 Lakesbore Ave 8        | 12 between Elkhomorth Jurisdictional   |
| Jurisdictional Highway plan   | of Transportation planning committees to not expand US lisconsin into a four lane highway on the existing route in to or Smart Growth Plans or SEWRPC plans.  Address                                  | Highway 12 between the Walworth  Date  | the Wisconsin Department and Whitewater, Wiscons Highway plan or Smart G  Name  WATE GERRONSE  Oraginalene Mana  Email Full | in of Transportation to not expand plans to make US High in into a 4 lane highway on the existing route in the Walw trowth Plans or SEWRPC plans.  Address  Date  1 4951 Perannet Lake By  8 July 173 Bakklin Sp. 8  July 17073 Lakesbore Ave 8        | 12 between Elkhorn orth Jurisdictional   |
| Just Signatur   | of Transportation planning committees to not expand US lisconsin into a four lane highway on the existing route in to or Smart Growth Plans or SEWRPC plans.  Address                                  | Highway 12 between the Walworth  Date  | the Wisconsin Department and Whitewater, Wiscons Highway plan or Smart G  Name  WATE GERRONSE  Oraginalene Mana  Email Full | in of Transportation to not expand plans to make US High in into a 4 lane highway on the existing route in the Walw trowth Plans or SEWRPC plans.  Address  Date  1. U4951 PC-AINNT LAKE PS  8. Suppley US873 But for Sy 8  June N1073 Lakesbore Ave 8 | 12 between Elkhomorth Jurisdictional   |
| Jurisdictional Highway plan Name  Hast Joyle C.  Diac Signatur  | of Transportation planning committees to not expand US lisconsin into a four lane highway on the existing route in to or Smart Growth Plans or SEWRPC plans.  Address                                  | Highway 12 between the Walworth  Date  | the Wisconsin Department and Whitewater, Wiscons Highway plan or Smart G  Name  WATE GERRONSE  Oraginalene Mana  Email Full | in of Transportation to not expand plans to make US High in into a 4 lane highway on the existing route in the Walw trowth Plans or SEWRPC plans.  Address  Date  1 4951 Perannet Lake By  8 July 173 Bakklin Sp. 8  July 17073 Lakesbore Ave 8        | 12 between Elkhomorth Jurisdictional   |
| Jurisdictional Highway plan Name  Flood Syll,  DiauSizutu   | of Transportation planning committees to not expand US lisconsin into a four lane highway on the existing route in to or Smart Growth Plans or SEWRPC plans.  Address                                  | Highway 12 between the Walworth  Date  | the Wisconsin Department and Whitewater, Wiscons Highway plan or Smart G  Name  WATE GERRONSE  Oraginalene Mana  Email Full | in of Transportation to not expand plans to make US High in into a 4 lane highway on the existing route in the Walw trowth Plans or SEWRPC plans.  Address  Date  1 4951 Perannet Lake By  8 July 173 Bakklin Sp. 8  July 17073 Lakesbore Ave 8        | 12 between Elkhomorth Jurisdictional   |
| Name  Floot Lyll,  Dians: surter  | of Transportation planning committees to not expand US lisconsin into a four lane highway on the existing route in to or Smart Growth Plans or SEWRPC plans.  Address                                  | Highway 12 between the Walworth  Date  | the Wisconsin Department and Whitewater, Wiscons Highway plan or Smart G  Name  WATE GERRONSE  Oraginalene Mana  Email Full | in of Transportation to not expand plans to make US High in into a 4 lane highway on the existing route in the Walw trowth Plans or SEWRPC plans.  Address  Date  1 4951 Perannet Lake By  8 July 173 Bakklin Sp. 8  July 17073 Lakesbore Ave 8        | 12 between Elkhomorth Jurisdictional   |
| Name  Floot Lyll,  Dians: surter  | of Transportation planning committees to not expand US lisconsin into a four lane highway on the existing route in to or Smart Growth Plans or SEWRPC plans.  Address                                  | Highway 12 between the Walworth  Date  | the Wisconsin Department and Whitewater, Wiscons Highway plan or Smart G  Name  WATE GERRONSE  Oraginalene Mana  Email Full | in of Transportation to not expand plans to make US High in into a 4 lane highway on the existing route in the Walw trowth Plans or SEWRPC plans.  Address  Date  1 4951 Perannet Lake By  8 July 173 Bakklin Sp. 8  July 17073 Lakesbore Ave 8        | 12 between Elkhomorth Jurisdictional   |
| Name  Floot Lyll,  Dians: surter  | of Transportation planning committees to not expand US lisconsin into a four lane highway on the existing route in to or Smart Growth Plans or SEWRPC plans.  Address                                  | Highway 12 between the Walworth  Date  | the Wisconsin Department and Whitewater, Wiscons Highway plan or Smart G  Name  WATE GERRONSE  Oraginalene Mana  Email Full | in of Transportation to not expand plans to make US High in into a 4 lane highway on the existing route in the Walw trowth Plans or SEWRPC plans.  Address  Date  1 4951 Perannet Lake By  8 July 173 Bakklin Sp. 8  July 17073 Lakesbore Ave 8        | 12 between Elkhomorth Jurisdictional   |
| Name  Floor Syll,  Diau Signatur  | of Transportation planning committees to not expand US lisconsin into a four lane highway on the existing route in to or Smart Growth Plans or SEWRPC plans.  Address                                  | Highway 12 between the Walworth  Date  | the Wisconsin Department and Whitewater, Wiscons Highway plan or Smart G  Name  WATE GERRONSE  Oraginalene Mana  Email Full | in of Transportation to not expand plans to make US High in into a 4 lane highway on the existing route in the Walw trowth Plans or SEWRPC plans.  Address  Date  1 4951 Perannet Lake By  8 July 173 Bakklin Sp. 8  July 17073 Lakesbore Ave 8        | 12 between Elkhomorth Jurisdictional   |
| Name  Floor Syll,  Diau Signatur  | of Transportation planning committees to not expand US lisconsin into a four lane highway on the existing route in to or Smart Growth Plans or SEWRPC plans.  Address                                  | Highway 12 between the Walworth  Date  | the Wisconsin Department and Whitewater, Wiscons Highway plan or Smart G  Name  WATE GERRONSE  Oraginalene Mana  Email Full | in of Transportation to not expand plans to make US High in into a 4 lane highway on the existing route in the Walw trowth Plans or SEWRPC plans.  Address  Date  1 4951 Perannet Lake By  8 July 173 Bakklin Sp. 8  July 17073 Lakesbore Ave 8        | 12 between Elkhorn orth Jurisdictional   |
| Jurisdictional Highway plan Name  Flood Syll,  DiauSizutu   | of Transportation planning committees to not expand US lisconsin into a four lane highway on the existing route in to or Smart Growth Plans or SEWRPC plans.  Address                                  | Highway 12 between the Walworth  Date  | the Wisconsin Department and Whitewater, Wiscons Highway plan or Smart G  Name  WATE GERRONSE  Oraginalene Mana  Email Full | in of Transportation to not expand plans to make US High in into a 4 lane highway on the existing route in the Walw trowth Plans or SEWRPC plans.  Address  Date  1 4951 Perannet Lake By  8 July 173 Bakklin Sp. 8  July 17073 Lakesbore Ave 8        | 12 between Elkhorn orth Jurisdictional   |
| Jurisdictional Highway plan Name  Floot Syll,  Diau Signitus  | of Transportation planning committees to not expand US lisconsin into a four lane highway on the existing route in to or Smart Growth Plans or SEWRPC plans.  Address                                  | Highway 12 between the Walworth  Date  | the Wisconsin Department and Whitewater, Wiscons Highway plan or Smart G  Name  WATE GERRONSE  Oraginalene Mana  Email Full | in of Transportation to not expand plans to make US High in into a 4 lane highway on the existing route in the Walw trowth Plans or SEWRPC plans.  Address  Date  1 4951 Perannet Lake By  8 July 173 Bakklin Sp. 8  July 17073 Lakesbore Ave 8        | 12 between Elkhorn orth Jurisdictional   |
| Jurisdictional Highway plan Name  Plant Syller  Diau Signitus   | of Transportation planning committees to not expand US lisconsin into a four lane highway on the existing route in to or Smart Growth Plans or SEWRPC plans.  Address                                  | Highway 12 between the Walworth  Date  | the Wisconsin Department and Whitewater, Wiscons Highway plan or Smart G  Name  WATE GERRONSE  Oraginalene Mana  Email Full | in of Transportation to not expand plans to make US High in into a 4 lane highway on the existing route in the Walw trowth Plans or SEWRPC plans.  Address  Date  1 4951 Perannet Lake By  8 July 173 Bakklin Sp. 8  July 17073 Lakesbore Ave 8        | 12 between Elkhorn orth Jurisdictional   |
| Jurisdictional Highway plan Name  Plant Syller  Diau Signitus   | of Transportation planning committees to not expand US lisconsin into a four lane highway on the existing route in to or Smart Growth Plans or SEWRPC plans.  Address                                  | Highway 12 between the Walworth  Date  | the Wisconsin Department and Whitewater, Wiscons Highway plan or Smart G  Name  WATE GERRONSE  Oraginalem Mana  Emma Mar    | in of Transportation to not expand plans to make US High in into a 4 lane highway on the existing route in the Walw trowth Plans or SEWRPC plans.  Address  Date  1 4951 Perannet Lake By  8 July 173 Bakklin Sp. 8  July 17073 Lakesbore Ave 8        | 12 between Elkhorn orth Jurisdictional   |
| Jurisdictional Highway plan Name  Flood Syll,  DiauSizutu   | of Transportation planning committees to not expand US lisconsin into a four lane highway on the existing route in to or Smart Growth Plans or SEWRPC plans.  Address                                  | Highway 12 between the Walworth  Date  | the Wisconsin Department and Whitewater, Wiscons Highway plan or Smart G  Name  WATE GERRONSE  Oraginalem Mana  Emma Mar    | in of Transportation to not expand plans to make US High in into a 4 lane highway on the existing route in the Walw trowth Plans or SEWRPC plans.  Address  Date  1 4951 Perannet Lake By  8 July 173 Bakklin Sp. 8  July 17073 Lakesbore Ave 8        | 12 between Elkhorn orth Jurisdictional   |
| Jurisdictional Highway plan Name  Flood Syll,  DiauSizutu   | of Transportation planning committees to not expand US lisconsin into a four lane highway on the existing route in to or Smart Growth Plans or SEWRPC plans.  Address                                  | Highway 12 between the Walworth  Date  | the Wisconsin Department and Whitewater, Wiscons Highway plan or Smart G  Name  WATE GERRONSE  Oraginalem Mana  Emma Mar    | in of Transportation to not expand plans to make US High in into a 4 lane highway on the existing route in the Walw trowth Plans or SEWRPC plans.  Address  Date  1 4951 Perannet Lake By  8 July 173 Bakklin Sp. 8  July 17073 Lakesbore Ave 8        | 12 between Elkhorn orth Jurisdictional   |

numin w July

E-49

#### PETITION

The undersigned residents and/or land owners of Walworth County hereby petition Walworth County and the Wisconsin Department of Transportation planning committees to not expand US Highway 12 between Elkhorn and Whitewater, Wisconsin into a four lane highway on the existing route in the Walworth Jurisdictional Highway plan or Smart Growth Plans or SEWRPC plans.

| Name                       | Address                       | Date                    |
|----------------------------|-------------------------------|-------------------------|
| Carl I. Han                | an W5086 Farm Village Ln, Ell | hors, WI 8-8-09         |
| Careline J. A              | towar 45086 Form Vig. In. E.  | lkiam WI 8-8-09         |
| Ruhard Zupa                | ~ /                           | ElKhorn Wi 8.8.09       |
| Kinberly Zuy               | Dan WSD9D Form Village L      | N ETKheno ut 8-809      |
| JON LINDNE                 |                               |                         |
| Thomas Busher              | W5042 FAMM VILLAGE LANE       | EXKHOW, WI 8-8-09       |
| Bull Black                 | e W5042 Farm 1/1/lage Jan     | u Elkhorn Wt 8-8-09     |
| Dandwood                   |                               | clane Elkhorn Wi 8-8-   |
| Hany Fogash                | W5033 FARM VILLAGE L          | ANE, ELKHORN, WI 8-10-0 |
| Sugge In Do                | day W5033 Farm Village L      | n. ElKhorn, WE 8/10/00  |
| John a Un                  | men N8517 TAMARACK RD         | WHITEWATER NZ 8/10/69   |
|                            |                               | ,                       |
|                            |                               |                         |
| ************************** |                               |                         |
| **********************     |                               |                         |
|                            |                               |                         |
| ****************           |                               |                         |
|                            |                               |                         |
| ***********************    |                               |                         |
| ************************   |                               |                         |
|                            |                               |                         |
| ***                        |                               |                         |

# La brans 8-10 @ 7:00 pm

# PETITION

The undersigned residents and/or land owners of Walworth County hereby petition Walworth County and the Wisconsin Department of Transportation to not expand plans to make US Highway 12 between Elkhorn and Whitewater, Wisconsin into a 4 lane highway on the existing route in the Walworth Jurisdictional Highway plan or Smart Growth Plans or SEWRPC plans.

| Name   | Address          | Date                                     |   |
|--|------------------|--|---|
| Jacks Sillings   |                  | Hillage Elkhers                          |   |
| (1) HD B   | 6 4982 France    | Village Lt. Ellhous<br>Oncesce Le Eccour | 8-8-99  |
| Sue Danberth   | W 4982 Farm ?    | 1 1                                      | 8/8/09  |
| a M  | UN W4984 Fax     | 0 4                                      | 8/8/09  |
|  | ohnson W4853 St. |  | 8/8/09  |
| July 273   | W W4954 Fa       | m Village                                | 8-8-09  |
| 0 01 - 11  |                  | ALE 312                                  | 8974  |
| Catherine  | Bischoff W4      | MARIN/LLAGE                              | 8-4-09  |
| MICHAEL KI   | ands when 57     | 1 0.                                     | vy 8-9-09   |
| Du Jamese  | N7829 Yardord    | (Hers E/ House 14TS)                     | 5-7-09<br>10, A-9-85  |
| Ballow True  |                  | // /                                     | 831218-9-09   |
| The state of the   |                  | )  | ain an a na a' na an tronn an t-aire ann a-dean   |
|  |                  |  | agentini de de menginga, mi, pri aqui de dispos sep emple har de dem ma que acedende a del menue.  Anno de la companya de des de despesso |
|  |                  |  |   |
| Northern Control of the Control of t |                  |  |   |
|  |                  |  |   |
|  |                  | ***************************************  |   |
| die of the solveil should be designed to proceed the group solves of the designed to the control of this control of the contro |                  | ***************************************  |   |

#### **PETITION**

The undersigned residents and/or land owners of Walworth County hereby petition Walworth County and the Wisconsin Department of Transportation planning committees to not expand US Highway 12 between Elkhorn and Whitewater, Wisconsin into a four lane highway on the existing route in the Walworth Jurisdictional Highway plan or Smart Growth Plans or SEWRPC plans.

| Name                                       | Address E(Khon, with     | Date     |
|--|--------------------------|----------|
| Carol Ketersen                             | N7622 florent Pt. Circle | 8/6/09   |
| Berald T. Petersey                         | N7622 Pleasand Pt Civ    | 0/8/09   |
| John Duent<br>John Duent<br>MANN HOCHOWSKI | 105450 Greening RU       | 8/8/09   |
| an Vochowski                               | W5798 N. DRIVE           | 8/8/09   |
| Kinneth Brown                              | N7768 Louva Lx           | 8/19/09  |
| MARY BRAVER<br>Mary Bran                   | N7768 Cavra Lu           | 8/10/65  |
| Cathe Lypando                              | N7787 Laura Ker.         | 8-10-09  |
| Yel C                                      | N7787 Laura LN.          | 8/10/09. |
| Geomette Kudick                            | N7755 Laura In           | 8/10/09  |
| David & Many Gree                          | N7714 Laura Lane         | 8/10/09  |
| Amy Qu                                     | N7714 Laura Lane         | 8-10-09  |
| . ,  |                          |          |
|  |                          |          |
|  |                          | *        |
|  |                          |          |
|  |                          |          |
|  |                          |          |
|  |                          |          |
| 440400440400000000000000000000000000000    |                          |          |
|  |                          |          |
|  |                          |          |
|  |                          |          |

#### PETITION

PETITION

The undersigned residents and/or land owners of Walworth County hereby petition Walworth County and the Wisconsin Department of Transportation planning committees to <u>not</u> expand US Highway 12 between Elkhorn and Whitewater, Wisconsin into a four lane highway on the existing route in the Walworth Jurisdictional Highway plan or Smart Growth Plans or SEWRPC plans.

| Name  | Address   |                            | Da  | te  |
|---|---|----------------------------|---|---|
| Robert Belin  | 6 5013  | Robinson V                 | on EM.  | 8-06-09   |
| Aprica Baker N  | 17850CRS Hung                                     | D. Elkhant                 | WTS3121   | 8-6-09  |
| Michael Balan   | W5015 Robins                                      | in DI ECK                  | Lon Wig   | 8/6/09  |
| Paul Bokes N  | 7850 45   | /á Elkío                   | in wis  | 8/6/09  |
| Lynn Green  | N 5666 Huy  | 2. Whitework               | y WI  | 816109  |
| Magner Greek  | W Sto V   | 47 12, White.              | who wi  | 8-16-09   |
| Robert M. Case  | Invan W.53  | 40-45 Hwy 1                | 2 AKLOON No   | 8-7-09  |
| Buce R. Hought  |   |                            |   | 7 Aug 2009  |
| John W Thongson   | U7843 Hwy1  | 2 Elkhorn,                 | WI 53121  | Aug 8, 2009   |
| Mr flu a  | 5870 Hujis  | <ul> <li>undend</li> </ul> | E W15319  | Dug Spoon   |
| David W. Himsel   | W5288 Territo                                     | rid Rd FIKL                | rew - Mr 2315   | 1 Aug. 8. 2009  |
| sonth Dodase  | Q W52.88  | Territories                | 2 ElKhora   | WI Aug. S. O.   |
| Gen Shimel flugg  | . W5300 Tem                                       | bral Rd ?                  | Elkhorn, U  | 1 Aug 8;09  |
| E Shigh   | W 5300 Te   | nn701.BC RD                | ELKhorn u   | 11 8-8-09   |
|   |   |                            | n di al-depotra in men ca depotrata menyo manana                  | nad no bush on colon Graphic as to find any women lab |
|   |   |                            |   | -   |
| ликто по по по на режения по на постору и по не одине в ото на по |   |                            | 0 10 10 10 10 10 10 10 10 10 10 10 10 10                          |   |
|   | <del>                                      </del> |                            | **********  |   |
|   | <b>100 (100 ) 100 (100 (100 (100 (100 (100 </b>   |                            |   |   |
|   |   |                            | The time of decided train to (not as to find the Art pyrophism of | **********  |
|   |   |                            |   |   |

#### **PETITION**

TEITIUN

he undersigned residents and/or land owners of Walworth County hereby petition Walworth County and he Wisconsin Department of Transportation to not expand plans to make US Highway 12 between Elkhorn and Whitewater, Wisconsin into a four lane highway on the existing route in the Walworth Jurisdictional lighway plan or Smart Growth Plans or SEWRPC plans.

| Name   | . 11.    | Address   |   | Date   |
|--|----------|---|---|--|
| ,  |          |   | STEWART DR  | 1  |
| JESSE  | + KAREN  | LIWRENCE  | 6 W5238 LA  | UNERDALE 8/2/09  |
| VEFF B   | LUHAI    | N 7885 US   | 1401/2  | 8/3/09   |
| Adolp  | HPiok    | W5206   | Ida Habl  | In 8-3-69  |
|  |          | ski WS  | 950Hwy12  | 08/8/009   |
|  | Herroke  |   |   | 8/8/09   |
| Livid  | loss     | W5059 1   | Roberson Dr.  | . , ,  |
| Chad   | Schwatze | 1084/20   | W HWYLL   | 8-9-09   |
|  |          | -   | us Huyla  | 6-9-09   |
| ZATIMEND.  | JAQUINOE | N8136   | ROSE TORRA  | 6 8-9-69   |
| Myret  | Smith    | N7922   | 2 U.S. Hwy 12   | 67 8-9-09  |
| Dordon   | Smilk    |   | /   | 2-67 8-9-09  |
| Alter  | Smith    | N8198   |   |  |
| TRUIA  | Double   | N8198   | US HWY 1  | 2 8-10-09  |
| nomen and a state de la section de la sectio |          |   |   |  |
|  |          |   |   |  |
|  |          |   |   |  |
|  |          | ~~~~  | ele como al presenta el electro del del como el electro del para sono el como | ten has above an annual hab and a sin about bourhard to a your Charlest To Chillian and American |
|  |          |   | from the hardy was stated the second that was an agree and do not not stated the depotence of   |  |
| -  |          |   |   |  |
| ***************************************  |          | to d'uniquel no gistan de lapois en adrian nel famili di set affire partenia. |   |  |
|  |          |   |   |  |

The undersigned residents and/or land owners of Walworth County hereby petition Walworth County and the Wisconsin Department of Transportation planning committees to not expand US Highway 12 between Elkhorn and Whitewater, Wisconsin into a four lane highway on the existing route in the Walworth Jurisdictional Highway plan or Smart Growth Plans or SEWRPC plans.

|                   | *                     |           |
|-------------------|-----------------------|-----------|
| Name              | Address               | Date      |
| ALEX J. MAUGANO   | WSZSI COURT LN        | 8/7/09    |
| MARK F. CURCIO    | W5291 COURT LN        | 8/7/09    |
| NORINA M JANNO    | W5229 SURFWOOD #4     | 4 8/7/09  |
| STEPHEN C. MAE    | S WS285 COURT IN.     | 8/7/09    |
| Steven G Angile   | ri Wsaya Court Lu     | 8/7/09    |
| PAUL KLASSMAN     | WS253 PEBBLE COVET    | 8/7/9     |
| Richard Schoultz  | N7522 STEPLING WORDTH | Dr 8/9/09 |
| BONNIE SchOULTZ   | ,                     | / /       |
| Marisa Lancaster  |                       | 8/9/09    |
| John Lancaster    | W5210 Rebble beach Dr | 8/9/09    |
| Cherisse Faflik   | W5270 Pebblebeach Dr  | 8/9/09    |
| CATHY MAES        | 45255 Court IN        | 8/9/09    |
| Mary Ann ODonnell | W5290 Court Ln.       | 8/9/09    |
| John ODonnell     | W5290 Court Ln.       | 8/9/09    |
| Carole O'Donnell  | WS290 Court 24        | 8/9/09    |
| Mike O'Donnell    | W5290 Court Lu        | 8/9/09    |
| David Fairbur     | in w 5259 Court LN    | 8-9-09    |
|                   | in W5259 court LN     | PD-P-8    |
|                   | N 005259 COURT LN     | 8-9-09    |
| Lauren Foirburn   | W5259 Court LN        | 8-9-09    |
| MORENT MARG W     | 5279 SUNFWOOD # 31    | 8-9-09    |

### **PETITION**

The undersigned residents and/or land owners of Walworth County hereby petition Walworth County and the Wisconsin Department of Transportation planning committees to not expand US Highway 12 between Elkhorn and Whitewater, Wisconsin into a four lane highway on the existing route in the Walworth Jurisdictional Highway plan or Smart Growth Plans or SEWRPC plans.

| Name              | Address            | Date              |
|-------------------|--------------------|-------------------|
| DA Kadaaklif      | 5229 SUEFWARD LATE | 1#25 8-9-09       |
|                   | 5229 SURFUND UNI   |                   |
|                   | W5229 Surtwood D   |                   |
|                   | el W5229 Surfa     |                   |
| Tooge   Kaderatek | W 5229 Surfwood    | B #25 8.9-09      |
| Darathymag        |                    | und #31 8-9-09    |
|                   | W5229 SURPH        |                   |
|                   | Rogne Wo229 Buy    | wish # 16 8-9-09  |
| Lain Rupelt       | - W5 aag surfu     | 100b #45 8-9-09   |
| Sam audite        | ge W5229 Suy       | wood #16 8-09     |
|                   | W5228 Sanfus       |                   |
| Sarard Hypen      | WS229 Cartmond     | # 32 8/9/09       |
| Derise Jano       | W 5229 SURFWOOD    | . / /             |
| KATI IANNO        | WEDZG SURFWOOD     | #26 8/9/09        |
| ANTHONY IANNO     | WS229 SURFLIODO    | 126 8/9/09        |
| FERNANDO JANNO    | WS229 Sucruso      | # 26 8/09         |
| NORINA DANNO      | W5229 Suntavoid    |                   |
| WILLIAM KIEFER    | N 5229 SURFWOOD    |                   |
| BRIAN KIEFER L    | J 5229 SULFWOOD.   | <b>450</b> 8-9-09 |
| LINDA-KIEFER      | W5229 Sufwood      | 1 #50 8-9-09      |
| KAROLYN KIEFER    | WSDD9 Sufwoo       | 1 #50 8-9-09      |

# **PETITION**

The undersigned residents and/or land owners of Walworth County hereby petition Walworth County and the Wisconsin Department of Transportation planning committees to <u>not</u> expand US Highway 12 between Elkhorn and Whitewater, Wisconsin into a four lane highway on the existing route in the Walworth Jurisdictional Highway plan or Smart Growth Plans or SEWRPC plans.

| Jurisdictional ringitway plan of Smart | Growar radio or DE wild C plans. |                      |
|--|----------------------------------|----------------------|
| Name                                   | Address                          | Date                 |
| Mattkiefee                             | WS229 Sufwood                    | ±50 8/9/09           |
| Dawn Fieldrandt                        | Wsazg Sufwi                      | od \$50 8/9/09       |
| Carole Lakoncay                        | 1 15000 10 11                    | wood \$65 8/9/09     |
| Fred Kakmen                            | W5229 Sund                       | 458/9/09             |
| Bob Kakoncay                           | W. 5229 Surf                     | June 1 # 15 8/9/09   |
| Dan Kaknicaid                          | 4) 5229 June                     | word 5 8/9/09        |
| (im o'Brigh                            | w 5 229 B                        | erfword # 2 8/9/09   |
| Kothlian Office                        |                                  | urdwood # 2 8/9/09   |
| Mike offin                             |                                  | infund # 2 5/9/09    |
| Don officer                            |                                  | rfwood # 2 5/9/09    |
| Eden OBrun                             | MA OVE V                         | A 771 /              |
|  |                                  | Λ. 7.                |
| Mariun Lee                             | W 5229 Si                        | infured # 2 8/9/05   |
| Eugene Lee                             | W 5 229 S                        | infured # 2 8/9/05   |
| allypa Lee                             | W 5229 S                         | surfured # 2 8/9/09  |
| 0 ()                                   | Le W 5229 5                      | Suffund #2 8/9/09    |
| austin Lee                             |                                  | undersol # 2 5/9/09  |
| Pat Miller                             | W 5229 Su                        | ursund # 2 8/9/05    |
| Vince Miller                           |                                  | influence # 2 8/9/09 |
| Kelly Flynn                            | W 5229 SM                        | filod # 3B 8/9/09    |
|  | /                                | /// //               |
|  |                                  |                      |

| Th' | -    | m | r m | - | $\sim$ |  |
|-----|------|---|-----|---|--------|--|
| r   | H. I | Ш | п   | п | Ю      |  |

The undersigned residents and/or land owners of Walworth County hereby petition Walworth County and the Wisconsin Department of Transportation planning committees to not expand US Highway 12 between Elkhorn and Whitewater, Wisconsin into a four lane highway on the existing route in the Walworth Jurisdictional Highway plan or Smart Growth Plans or SEWRPC plans.

| Name                                    | Address  | Date                                    |
|---|--|---|
| Tom & John                              | W5279 Surfowood  | l Lat 49 8-91-09                        |
| Rhoda J. Jahm                           | W5229 Sufrered   | elot49 8-9-09                           |
| Caleen Masterson 1                      |  |   |
| Tommy S. Jahnson                        | ~ W5229 Suspener   | od/ut-49 8-9-09                         |
| Am Rokonean                             |  |   |
| Camden maes                             | W5285 Court In.  | 8-9-09                                  |
| *************************************** |  |   |
|   | ***************************************  |   |
|   |  |   |
|   |  |   |
|   |  |   |
|   |  |   |
|   |  |   |
|   |  |   |
|   |  |   |
|   |  |   |
|   |  |   |
|   |  |   |
|   |  | *************************************** |
|   | स्ति कारण हो का प्रतिकृति के कि स्ति स्ति स्ति स्ति कारण कृत्या कि कार्य, कार्य के कि स्ति का कारण को का कि का |   |
| ***                                     |  |   |
| *************************************** |  |   |

The undersigned residents and/or land owners of Walworth County hereby petition Walworth County and the Wisconsin Department of Transportation to not expand plans to make US Highway 12 between Elkhorn and Whitewater, Wisconsin into a 4 lane highway on the existing route in the Walworth Jurisdictional Highway plan or Smart Growth Plans or SEWRPC plans.

| Name John Mondon SA Bloke Bloke Door 7609                                |
|--|
| Janne Janualin 5314 Abble Bench 8/8/09                                   |
| Carlener jesta b, 4:5296 Pelble Beh 8/4/09                               |
| Sugar Carled W 5 296 Pebble Dely \$8/09                                  |
| May line Polk W5293 Replebeach 9-8-09                                    |
| Sori & Endie 5214 Meadow LN 8809   |
| Spirit Endie 5214 Meadow Ln 8809<br>Shindowngymin wood Surjurd Dr. 8-809 |
| 1 1 System (15/15 Tason RC 8/5/09  |
| 112 Julien 115/125 Jason Rd 8/8/09                                       |
| andie Karad W 5186 Just Rd. 8/8/09                                       |
| Judie Kaggel W 5186 Juan Rd 8/8/09<br>im Koppel W 5186 Juan Rd 8-8-09    |
| Barb Majkyak W5302 Pelyble Beach 8-8-09                                  |
| 100  |
|  |
|  |
|  |
|  |
|  |
|  |
|  |
|  |

#### PETITION

AU6 13 Thurs

The undersigned residents and/or land owners of Walworth County hereby petition Walworth County and the Wisconsin Department of Transportation to not expand plans to make US Highway 12 between Elkhorn and Whitewater, Wisconsin into a 4 lane highway on the existing route in the Walworth Jurisdictional Highway plan or Smart Growth Plans or SEWRPC plans.

| 1 mile                                  |           | 71001035   |             | Date   |           |            |
|---|-----------|------------|-------------|--------|-----------|------------|
|   |           |            |             |        |           |            |
| antons                                  | Je Hart   | W5254      | Pebble Bed  | ch Dr  | Elkhon    | 8/8/09     |
| Martin                                  | Mass      |            | Pebble Be   |        |           |            |
| Sally                                   | Dans      | W5254      | Pettle Bes  | ch Dul | lkoru     | 8/8/09     |
| Satt                                    | y Sayad   | W5256      | Refble 1    | 3 lad  | Ellho     | m8/8/0     |
| Kichar                                  | LT Day al | W 5252     | Persone Be  | ed &   | or Ell ho | M 8/8/09   |
| Sett 1                                  | Sul       | W 52.56    | Pebble Bed  | ach Dr | Elkhar    | 8/8/09     |
| Josephen                                | I ( al    | W5268      | Vantotion   | . Rd   | ELKHOR    | N 8-9-09   |
| Doc                                     | Jan 1     | N7371 Dine | Ocdian Trai | 1 C    | lkhou :   | 8-9-09     |
| perne                                   | Mandyson  | W5311      | ethle Place | 404    | Skhu      | n 8-9-09   |
|   |           | N7637 Bay  |             |        |           |            |
|   |           | 17637 Bay  |             |        |           |            |
| JOHN                                    | DIVITE    | 7 W 54 /9  | WALWOLTT    | + DR F | ELK HORK  | ,458-9-    |
| Joe                                     | Mc Hugh   | W52J9      | 5 tewart    | Dr     | Elkhon    | , Il 8/9,  |
| Agnes                                   | McHugh    | 16239      | Stewart     | Dr     | ElKhor    | n, IL 8/91 |
| ~a                                      | Kuhn      | W5911      | 1/3nTa      | TIONNE | 1 ElKho   | nn_LL 8/9  |
| Dany                                    | Durchy    | 59 Sur     | Lwood       | Elk    | don w     | ije        |
| Al ora                                  | IN THE ST | W 5 233    | urfwood     | 61     | Khorn ;   | Wie )      |
| 11                                      | to Sia    | W5233      | 41 KelleCo  | Bh     | Elt.      | on We      |
| *************************************** |           |            |             |        |           |            |
| 1                                       |           | Suy        | butter of   | y the  | to So     | K          |
|   |           |            |             |        |           |            |

PETITION

The undersigned residents and/or land owners of Walworth County hereby petition Walworth County and the Wisconsin Department of Transportation to not expand plans to make US Highway 12 between Elkhorn and Whitewater, Wisconsin into a 4 lane highway on the existing route in the Walworth Jurisdictional Highway plan or Smart Growth Plans or SEWRPC plans.

| Name               | Address      | Da             | te      |   |
|--------------------|--------------|----------------|---------|---|
| Julia Kufut 8      | 34 Sweethria | Dr. Elkhi      | mu, w.  | 8/6/09                                  |
| (the gold Mayor 12 | 8 West ST    | Elkhon         | in wi.  | 8/6/09                                  |
| Walter Jambel      |              |                |         |   |
| Joan Gandel        | 849 Suce     | thiar Elk      | shorn 4 | 01 8/6/09                               |
| Estit Blakesley    |              |                |         |   |
| Viola Vante        | Vous - les 5 | 385 Boyle      | and D   | 1. 204 - 8-6-6                          |
| There maety        |              | 08 Patricia    |         | hhorn 8/6/0                             |
| Jan D. Cohen       | 516 Edgun    | od apre.       | Eekk    | m, WI 8/6/0                             |
| * _                |              | Edwards        | Lake    | Genera 8/6/                             |
| Betty Hedgers      | el 817       | Ryan Lane      | Ell     | Chain WI                                |
| Sottle melahn      |              |                |         | 1 100 101 1 1 1 1 1 1 1 1 1 1 1 1 1 1 1 |
| Deline Borra       | U W5429      | L Keneva       |         | un Wi                                   |
| Burnice Popy       | na W5320     | Toppecano      | - Ell 4 | (Li                                     |
| Margaret Helle     | i W7955      | creek Rat      | Delan   | con, WI                                 |
| Maxime Dould       |              | en Rd #101     | Elkh    | in Wi                                   |
| Stabille & Jobst   |              | leans St       | Sake /  | Jenera /b/09                            |
| Segette and Ed So  | esser N80112 | Surfwood Dr.   | Elkhor  | in Wi 9/409                             |
| Ala Siple          |              |                | Elkho   | ulu1 e                                  |
| Rubal Soc          | 734          |                | Elkhon  | Wi                                      |
| Cathying S. Kaleto | W5285        | * Pepble Becel | ar Ell  | locust,                                 |
| W/K400             |              |                |         | UI 811/02                               |

| PETITION   | PETITION   |
|--|--|
| The undersigned residents and/or land owners of Walworth County hereby petition Walworth County and the Wisconsin Department of Transportation to not expand plans to make US Highway 12 between Elkhorn   | The undersigned residents and/or land owners of Walworth County hereby petition Walworth County and the Wisconsin Department of Transportation planning committees to not expand US Highway 12 between   |
| and Whitewater, Wisconsin into a 4 lane highway on the existing route in the Walworth Jurisdictional   | Elkhorn and Whitewater, Wisconsin into a four lane highway on the existing route in the Walworth   |
| Highway plan or Smart Growth Plans or SEWRPC plans.  | Jurisdictional Highway plan or Smart Growth Plans or SEWRPC plans.   |
| Name , Address Date  | Name Address Date  |
|  | 1 1/0' 1/  |
| Tate Ust 86 bother Boarish. 9/8/09   | Willow C 2 Enger W5279 Lawer Ad Shur 2/8/09  |
| Level bigade W5286 PUBLIC BESTELL Dr. 8/8/09   | Bruce Barman W5272 Landerdale Dr 8/8/2009  |
| Class Spr 1+10W5267 G.M. Bull Dr. 8/8/09   | The Police WS291 11 11 8-8-09  |
| Gash fry JH W 5 26 Teller bree Or. 10104   | The state of the s |
| Susad & Theres Perce Beau Da 8/8/09  | Kep Hum W5708 11 11 8-8-09   |
| A. Mala Barrer Carlos  | Walle Caled wezgs " " 8-8-09   |
| Ju Maximolomence W5263 Pebbole Black Dr. 8/8/09  |  |
| Myriu Alland work 3 Court Lane 8/8/09  | Kirlin Daw W5746 North Dr., Elkhorn WI 9-9-09  |
| Mile lable 415263 COUNT LIME 8-8-09  | Rebord A Coutland 11,5273 LANDERDAGE DR ELKHORN 8/3/69   |
| 71100 119000   | Richard A Coutland W. 5073 LANDERDAGE DR FLKHARU 8/9/69  |
| (This Scholl W5292 (over Cano 8-8-09)  |  |
| 1 Joe W 5210 Bus Mas La! 8-8-09  |  |
| Andrea Land and from the contract of the contr |  |
| 260 annell wow Menauto 8-8-09  |  |
| Vela Cent WS291 Count Ln 8-8-09  |  |
|  |  |
| Soullegeles W6243 Court of 8-8-09  |  |
| BarbaraManeromo W 5351 CANA & 8-8-09   |  |
| Van 20 21 10 5 60 0 111 k 2 0 0 0151 C   |  |
| Maney M Salva WS 287 Febble 1 Rach De 8/8/07   |  |
| KEN LANGETTER W 5270 PESSIE BRACE DA 8/8/03  |  |
| 01/2/11/1/100000 6/2/20 /01/10   |  |
| [Heart LANCASTER W5270 PESSO BOTH IN 8/8/09  |  |
| Some Messon W5274 Leffle Buch 181. 8/8/09  |  |
| An mola varance Pell B. a pl. States   |  |
| Off 10000 1052 19 1-144 Delle 1012 of 8 f 0 7  |  |
| MIKE REIDY W5343 PEBBLE BEACH DR 8/8/09  |  |
| Vern-Roider WESTS Polible Boach Drive 8/8/09   |  |
| The state of the s |  |
| Ausan Spel W5281 Palible State Drive 8/9/09  |  |
| Machine System w 5281 Pelite from pRine 8/9/09   |  |
|  |  |
| DETERION   | DEMONSTRA  |
| PETITION  The undersigned residents and/or land owners of Walworth County hereby petition. Walworth County and   | PETITION  The undersigned residents and/or land owners of Walworth County hereby petition. Walworth County and   |
| the Wisconsin Department of Transportation planning committees to not expand US Highway 12 between   | the Wisconsin Department of Transportation to <u>not</u> expand plans to make US Highway 12 between Elkhorn  |
| Elkhorn and Whitewater, Wisconsin into a four lane highway on the existing route in the Walworth<br>Jurisdictional Highway plan or Smart Growth Plans or SEWRPC plans.   | and Whitewater, Wisconsin into a four lane highway on the existing route in the Walworth Jurisdictional  |
| Substituting in a plan of Smart Growth Lians of SD wild C plans.   | Highway plan or Smart Growth Plans or SEWRPC plans.  |
| Name Date  | Name Address Date  |
| Ullin > Loft WS327 Pelde Beach Dr 8/06/09  | Daklash Tota Ria w5428 Lundord Dz. Filler 820  |
| Mounce Scherelke W5335- Pebble Buch Q. 8/06/09   | - Poleren padlan w 5324 Landerdale Dr. Ellehon W 3443  |
| l de la companya de l | Contract party w 3324 Authorition. Copposit, Co. 34403   |
| Susan Fisher W5331 Pebble Brack Nr 8-01-0;   | Street & Bradly W5324 Landerdale Mr. Elehon W1 53121   |
|  | Otto Swin by 5 339 Lander dale Dr  |
|  |  |
|  | Sail + Bill Remine W 5 342 Landerdale Da Ellan 53/3;   |
|  | Bul Remissi a " "  |
|  |  |
|  | Lui Mesomich W5354 Sundudale St. 11 53121  |
|  | Stone Mcornick W5354 Jandidale VII 55/21   |
|  |  |
|  | Ed Judy J WS358 Lauderdale Drive   |
|  | 612 Susiver W5162 Loudvoble Dr   |
|  | Davy Evans   |
|  | Application of the state of the |
| We among any other than the contract of the property of the pr | Year Bupmers W57 67 Fordadale 8n. "1   |
|  | /  |
|  |  |
|  |  |
|  |  |
|  |  |
|  |  |

### **PETITION**

The undersigned residents and/or land owners of Walworth County hereby petition Walworth County and the Wisconsin Department of Transportation planning committees to not expand US Highway 12 between Elkhorn and Whitewater, Wisconsin into a four lane highway on the existing route in the Walworth Jurisdictional Highway plan or Smart Growth Plans or SEWRPC plans.

| Name                   | Address                | Date                |
|------------------------|------------------------|---------------------|
| Mary to las Kangas)    | 2 WIZOZ CAUSERDALE     |                     |
| Later banka            | after W520 Louvenoate  | : In 5/6/9          |
| Junglen                | 1 USA/STQ VADVOBILLY   | C 7/6/09            |
| I arfiller             | W T191 Landerland      | s/6/09              |
| Chlindernan            | WSMI Landedale         | 8/6/09              |
| Maira Dzien            | WS179 Randerdale 1     | Q. 8/6/09           |
| Judy Mary              | W5215 LAUDOFDU         | 1 Dr. 8/4/09        |
| Jay Bred               | už225 Jandada          | le Da 8/6/09        |
| THE HELL               |                        |                     |
| MA ISA                 | ) 452312145EASACE      | DR53121 8/6/09      |
| 968510/                | ) / / / /              |                     |
| Corner Vea Star        | gh N11162- A5TA DR. E. | CK400N 9/6/99       |
| Thomas le Stort        |                        |                     |
| Donna Mahaffer         |                        | 72KHORN 8-6-09      |
| John Mahalifey         | N 7798 ASTA DR.        | ELKhORN 8-6-09      |
| 111 (mille)            | 17724 Asta Dr C        | 4khorn 8-6-09       |
| Sobre Maron            | N7724 Asta Dr.         | Elkhorn 8-6-09      |
| Geraldine Van De Kreke | W 5171 Landerdale Ar   | . Eckhorn 8-6-09    |
| Char Willard           | 642 Year Hurry En      | 18 1010 svan 8-6-09 |
| Ive McKeska            | 7683 Rendell Dr. Elk   | norm 8/1/09         |
| Mille Diffe            | W5179 Lauderdale 1     | Da Elkhun 8/2/09    |
|                        |                        | , (                 |

PETITION

The undersigned residents and/or land owners of Walworth County hereby petition Walworth County and the Wisconsin Department of Transportation planning committees to <u>not</u> expand US Highway 12 between Elkhorn and Whitewater, Wisconsin into a four lane highway on the existing route in the Walworth Jurisdictional Highway plan or Smart Growth Plans or SEWRPC plans.

| Name<br>Wall bloker                     | Address<br>W5427 TERRITORI             | a.) ELKGON                             | Date X-6-09                             |
|---|--|--|---|
| Lenny C-                                | W5037 Middylakil                       |  |   |
| L'Auges                                 | 10 EDEKGREZH                           | Stiller                                | 8-6-69                                  |
| Dand Peardon                            | N5860 US Hwy 12                        | ELKHORN                                | 8-6-09                                  |
| Mrs D. Bromlal                          | 219 KNOLL RD. 1                        | WALWORLIA                              | 8-6-09                                  |
|   | N7446 BAY DE                           |  |   |
| *************************************** | ************************************** |  | ~~~~~                                   |
| ********************************        |  | ······································ | -                                       |
|   | A                                      |  |   |
|   |  | *****************                      | *************************************** |
|   |  |  |   |
|   |  | ~~~~~~~~~~~~~~~~~~~~~~~~~~~~~~~~~~~~~~ |   |
|   |  |  |   |
|   |  | *************************              | ***********************                 |
|   |  |  |   |
| ~~~~~~~~~~~~~~~~~~~~~~~~~~~~~~~~~~~~~~  |  |  |   |
|   |  |  | **************                          |
|   |  |  |   |
|   |  | *********************                  |   |
|   |  |  |   |

### **PETITION**

The undersigned residents and/or land owners of Walworth County hereby petition Walworth County and the Wisconsin Department of Transportation planning committees to not expand US Highway 12 between Elkhorn and Whitewater, Wisconsin into a four lane highway on the existing route in the Walworth Jurisdictional Highway plan or Smart Growth Plans or SEWRPC plans.

| Name                                    | rol Hauson  | Address<br>N 7694 Rendell Dr.                 | Date 8-6-09  |
|---|---|---|--|
|   | rence Hansi   | 4   | 8-6-09   |
|   | y Brose   | N 7623 Pleasant Pt. Circle                    | 8-6-09   |
| Kai                                     | De Gentle   | WSDOL Tipperance                              | 0/8/09   |
| 9                                       | an Boker  | W 5039 Robinson Dr.                           | 818109   |
|   | Ben W. Sky  | stone W 443 S& Ad 11                          | 8/8/09   |
| 7                                       | ale Day   | for " " "                                     | 818109   |
| C.                                      | w Lochho  | 46 N6753 STALLMAN REEL                        | Elony 8/8/09   |
| B                                       | al Parles   | N7679 and AVE SULHERN                         | 8/8/09   |
| Rich                                    | red M. Seavan   | w 5397 County BlA Elkhorn                     | 8/9109   |
|   |   |   |  |
|   |   |   |  |
|   |   |   |  |
|   | and will defend the term desires spiriter and market and designed defends to the spiriter spiriters and |   |  |
|   |   |   |  |
|   |   |   |  |
|   |   |   |  |
|   | ***************************************   |   |  |
|   |   | 11-15-16-16-16-16-16-16-16-16-16-16-16-16-16- | over the former 10 for the forest because at the set of the set who publicates all all the set for one |
| *************************************** |   |   | ***********************  |
|   |   |   |  |
|   |   |   |  |

### **PETITION**

The undersigned residents and/or land owners of Walworth County hereby petition Walworth County and the Wisconsin Department of Transportation planning committees to not expand US Highway 12 between Elkhorn and Whitewater, Wisconsin into a four lane highway on the existing route in the Walworth Jurisdictional Highway plan or Smart Growth Plans or SEWRPC plans.

| Name              | Address                               | Date            |
|-------------------|---------------------------------------|-----------------|
|                   | Juni a habe 5549 Oak Park Rd          | 8-10-09         |
|                   | Fill Your WHALS BELLES                | 8-10-09         |
| G                 | Parter F. Dunnek W4975 CT4 RD ES      | 8-10-09         |
| Ro                | benTA. Schneider W4945CTXRdES         | 57 8/10/09      |
| 7                 | N7445 COUNTRY CLUB                    | 8/10/09         |
| Lo                | mie SDynek St 4945 Cty Rd ES +218     | 8/10/09         |
| W                 | come Wennel #165 Willow Kun           | 8:/10/09        |
| Mu                | all a Menine W4945074 RDES #172       | 8/10/09         |
| Jan               | tun Chapelin N 7536 fedge DD WH       | Fitewate 8/10/0 |
| $\mathcal{B}_{e}$ | madette Druane W7455 Country & Dr.    | 8/10/09         |
| Eleg              | nor Valuassori N 7454 Country Cl. Dr. | 8/109           |
|                   |                                       | , ,             |
|                   |                                       |                 |
|                   |                                       |                 |
| -                 |                                       |                 |
|                   |                                       |                 |
|                   |                                       |                 |
|                   |                                       |                 |
|                   |                                       |                 |
|                   |                                       |                 |
| -                 |                                       |                 |

### **PETITION**

The undersigned residents and/or land owners of Walworth County hereby petition Walworth County and the Wisconsin Department of Transportation planning committees to not expand US Highway 12 between Elkhorn and Whitewater, Wisconsin into a four lane highway on the existing route in the Walworth Jurisdictional Highway plan or Smart Growth Plans or SEWRPC plans.

| Long of from US 236 Type come Tol Elkhorn 3/6/<br>Jan Q Johnson US 236 Type come Tol Elkhorn 3/6/<br>Jul Ruga N 7424 Country Clyb DR 8/6/<br>Jo J. Stewar W 5229 Surposed Dr #107 8/4 | 109                                  |
|---|--------------------------------------|
| Long of from US 236 TIPPE CAME THE ELKHORN 8/6/   | 109                                  |
| Sy Ruja N7421 Country Clyb DR 8/4   | 109                                  |
|   | 109                                  |
| Jon 12 stewar W5229 Surproof Dr. #107 8/6,  |                                      |
| Sim Hant 1 #37 8-6  |                                      |
| Sim Doubling 11 #39 8-6-  |                                      |
| Brad 07500 W 5229 Surproved # 108 8-6-  |                                      |
| contag Shown + W5229 Surpaised # 107 8-6-   | 09                                   |
| Super m Olvon W5279 Surfwood # 108 8-6-   |                                      |
| Burely M. Doroly W 6229 Surfrond # 39 8-6-  | 09                                   |
| Nany Swalkeli W5639 COOLHILL 8-6-   | 09                                   |
| THOMAS E. GNIST W. S639 COOL HILL PD. 8.6.  | 29                                   |
| RUN 1/3cm - N7442 OURS DE 8.6.  | 29                                   |
| Genowlyfung - W5521 CARCHOW & W777 8/1/0  | 9                                    |
| MNSUMB- W5321 ONKHING W177 817/18   | Name and Address of the Owner, where |
| Cidreine Louish N7660 Rendealds 8/7/  | 29                                   |
| AMY SCEEMAN 1255. LINCOLN St. EIKHOYN 8/1/0   | 9                                    |
| Markie Schmidt WS580 Lost Nationed. Ellelwan 8/8/0  | <u> </u>                             |
| Lygg Sugar W7114 West Share Dr Eikhorn W 8/8/0  | <del>7</del> .                       |
| I I WSTWHO Creek Dr. Pelavar 8/8/09   |                                      |
| Junn Tometozak N7419mendan Lat 121than 8-8-00   |                                      |

# **PETITION**

The undersigned residents and/or land owners of Walworth County hereby petition. Walworth County and the Wisconsin Department of Transportation planning committees to not expand. US Highway 12 between Elkhorn and Whitewater, Wisconsin into a four lane highway on the existing route in the Walworth Jurisdictional Highway plan or Smart Growth Plans or SEWRPC plans.

| Name                | Address                  | Date                     |
|---------------------|--------------------------|--------------------------|
| Candala Brown       | W5197 Sterlingue         | ALG+ 8/8/09              |
| Ellu M Bran         |                          | that 8/8/05              |
| april Ruhadon       |                          | the Dr. unit 30 8/8/09   |
| Garolf Repardson    |                          | orthe Dr. Unit 30 8/8/09 |
| Brully Hung         | WSGG6 Ridge Rd           | E/5/w16/5c 8/8/09        |
| Yatriin E Box       | N7623 Pleasant Pt        | arcle Elkhorn 8/9/09     |
| Mail Zislel         | N7623 Pleasant Pt        | Circle Elkhina 8/9/09    |
| ED LESNINK          |                          | OOK DE ELKHOR, BAJOG     |
| Lance Pedersen      | N9685 Nature Rd.         | ld 53 Eggle 8/8/09       |
| GREGORY BERTHENA    |                          | EXHORN WI 8/8/09         |
| Rachel DeWitt       | 110 N. MAIN St.          | Delayan WI 8/8/09        |
| Testo Deliso        | 116 N. Main St.          | Delayan W1 8/x/09        |
| LEN JOMETRAK        |                          | DR EKHAN, WI 8-8-09      |
| MITH Mymme W        | 3629 Scotch Bush         | Rd. Elkhorn, WI 8-8-09   |
| Thompson 25         | 30 Hung Greek Circle #80 | 24 East Tray WI 8-809    |
|                     |                          | Or ELKHORN WI S3121      |
| Melanie Radheeur 5  | 229 Surpussão            | · Elshorn W1 53/21       |
|                     |                          | o Elkhon, W1531218/91    |
|                     |                          | 21 Elphon W 531218/10/   |
| Jalares Huchnessto. | 3572 Westele Erile       | Delsan Mr. 531158/0/2    |
| Mary Benson 3       | 5880 Parliament La 1     | Melaran, Mr. 531158/0/2  |

### **PETITION**

The undersigned residents and/or land owners of Walworth County hereby petition Walworth County and the Wisconsin Department of Transportation to not expand plans to make US Highway 12 between Elkhorn and Whitewater, Wisconsin into a four lane highway on the existing route in the Walworth Jurisdictional Highway plan or Smart Growth Plans or SEWRPC plans.

| Name     |           | Address       |               | Date           |
|----------|-----------|---------------|---------------|----------------|
| DAVIDS   | Tordan    | W5388 6       | latherst Lane | - 8/2/19       |
| Mide     | - B=512   | - Russel      | 1 Coult       | 8/2/09         |
| Drine    | a Settall | W 5360 6      | LADITURST     | N. 8/2/69.     |
| Techoo   | l B       | W5-369 Gladhu | 51 Cn.        | 8/2/09         |
| Ragion   | el Brann  | W5329 Hudh    | not Cin       | 8/2/09         |
| Denie    | Shi Supo  | W-5.328 Golo  | Jourstin      | 8/2/29         |
| W Z      | 11/10/1   | no 108111     | 121           | . // 6   - / - |
| W Cle    |           | KINSIIT RUSA  |               |                |
| Fech     |           | ick N811      |               |                |
|          |           |               |               | - ladhwar 8-29 |
| Johne    | 2 Wita.   | N8193 Rose    | Tere          | 8-2-09         |
| . 0.00 0 | , 1       | 7             | .1 6          | W.8207         |
| 1 10     | 14        | N5581 81      |               |                |
| Silve    | Wrek      | 5366 96       | ulfant In     |                |
| Bithy    | artin     | v 5395 /2lac  | Kust Sn       | 8-2-09         |
|          |           |               |               | N 86/69        |
| Thoma    | E Selmy   | . W5355 Glad  | hut Jane      | 8/9/09         |
|          |           | i W5355 Sel   |               |                |
| Caro     | almerd    | NEIZ3 Rose    | Terrace Ell   | mus 8/9/9      |
| Aml      | Duckerne  | ng. N-416     | 7 Km M        | Elbhu -8-8-6-C |
| Baun     |           | len- N 811    | ~ /           | 1 1 11 1       |
| 7        | V         |               |               | 8-8-0          |

# PETITION

The undersigned residents and/or land owners of Walworth County hereby petition Walworth County and the Wisconsin Department of Transportation planning committees to not expand US Highway 12 between Elkhorn and Whitewater, Wisconsin into a four lane highway on the existing route in the Walworth Jurisdictional Highway plan or Smart Growth Plans or SEWRPC plans.

| JULISC                                  | nenonai rag  |   |  |  | SE WICE DR   |  |  |  |  |
|---|--|---|--|--|--|--|--|--|--|
| Nam                                     | It of  | 1/1   | )<br>Séan<br>Weser                                 | Address  | 5362 G171  | ][HVB]]  | Dat<br>UN -  | 8-8  | -04  |
| Na                                      | egueri   | teR   | Géan   | iola.  | 5362   | Glac   | lhurs  | X40  | , 8-8  |
| 100                                     | iny H  | w   | W6062  | Huy 12   | 4hiTza   | MIER W   | T. 8/  | 19/09  |  |
| this the second                         |  |   | waantaa ya muu uu ta Eksikii                       |  |  |  | THIS WILL SHOW THE WAY   |  |  |
| energe activities                       | Delicate de desenvolves (n. 1947 Sombiéns (n. 19   |   |  | ::::::::::::::::::::::::::::::::::::::   | tacon haven have a more or   | nemation make no no necession.   |  |  | uma neranita   |
|   |  | KD TAR HER DE   | Communication Concessions of the Contestion of the |  |  | •  | **************   |  |  |
|   | протительный   |   |  | >0000011140000000  |  |  | ***************************************  |  |  |
| ***********                             |  |   |  |  |  |  |  |  | -  |
| otopeou                                 | untiliga linkolaskonskonskonskonsk   |   |  | en material de la constante de |  | ***************************************  | man-andraeo  |  | acresiment   |
|   |  |   |  |  |  |  |  |  | -  |
|   | ocohoooleeosueese  |   |  | 2011-permenting 200-0  | noneurous un voque o   |  |  |  | actions and the  |
| -                                       |  |   | stee fizante countries                             |  | errore Argument of Argument of Argument of   | - <del></del>  |  | parasion and the same                              | NAME AND ADDRESS OF THE PARTY O |
| West Colored                            |  |   |  | THE COLUMN TWO IS NOT THE OWNER.   |  |  | NO THE REAL PROPERTY OF THE PARTY OF THE PAR | ***************************************            | -  |
|   |  |   |  |  | *************  | ****************   | ************   | <del>gara aran aran aran</del> aran aran aran aran | -  |
| sheringename                            | al contrata management   | TOO ROWNING WATER   |  |  | MITTAL CONTROL |  | ***************************************  | 7.000 OCC 1000                                     | -  |
| Terresonative                           |  | WORKS OF THE REAL PROPERTY OF |  |  | -  | **************************************   |  | ***********  | D-CHOOSING.  |
| mancoeto                                | ****************   |   |  |  |  |  |  | commence of the same                               | -  |
| -                                       | ************   |   |  |  |  | <del></del>  |  |  | saudomen   |
| ensinonements                           | POTENTIAL PROPERTY OF THE PROP |   | портивникального                                   | приминентенти  | cdownpobewww.e.ou  | Desputation of the least section of the least secti |  |  |  |
| *************************************** |  |   | -  |  |  | PART PART OF THE P |  |  |  |
| Anteriorente                            |  |   |  |  |  |  |  |  | anna   |

The undersigned residents and/or land owners of Walworth County hereby petition Walworth County and the Wisconsin Department of Transportation to not expand plans to make US Highway 12 between Elkhorn and Whitewater, Wisconsin into a four lane highway on the existing route in the Walworth Jurisdictional Highway plan or Smart Growth Plans or SEWRPC plans.

| Name            | Address              | Date           |              |
|-----------------|----------------------|----------------|--------------|
| Casey Rohde     | 207 E Court St       | Elkhorn        | 8/3/09       |
| Bathy Dithur    | N7040 Rock Statio    | on Elkhom      | 8/3/09       |
| Eldowa Bos      | NY528 Sta R18        | 9 2000         | 8/4/09       |
| Bett, Rucks     | 208 E.Jeff. 87       | t. Elkkorn     | 8-4-0        |
| MARTHA PUKERNO  | 69492 CHNON, ST.     | DARIEN         | 8/4/09       |
| Janet Acheuen   | 5654 Parliament      |                | 8/4/09       |
| John J. Hohlle  | lder 209 Grant St.   | Elphounder     | 8/4/69       |
| Kr. Larry Korth | 18er 2096 und St. El | Khosa W1 53121 | 8/04/09      |
| David Box       | W5197 Jason Rd E     | Ikhorn WI 53   | 121 3104109  |
|                 | N7991 Senjuvo        |                |              |
| Comit page      | W5240 Plantation     | n Rd Elkhor    | 11 8-8-09    |
| Injap Manglanz- | Challe W5444 White   | tail Trail Lag | mange 531908 |
| Barbara Holbert | - W5444 Whitetail    | Trail La Grang | e 53190 8/8  |
| Peter J. Koss   | W5059 Rubinson Drive | Elkhornovi     | 53121 8-9-   |

| DE | וויזר | TI | OB |  |
|----|-------|----|----|--|

PETITION

The undersigned residents and/or land owners of Walworth County hereby petition
Walworth County and the Wisconsin Department of Transportation to not expand plans
to make US Highway 12 between Elkhorn and Whitewater, Wisconsin into a 4 lane
highway on the existing route in the Walworth Jurisdictional Highway plan or Smart
Growth Plans or SEWRPC plans.

| Dillele Meni   | Address                                | Elferen<br>En Trent D  | Date 53/1   | Qual 1   |
|--|--|--|---|----------|
| Jick Nerville  | 1.5067 Ba                              | y Paint Dr.  | <u></u>   | Dug 6,00 |
| Jone Meyers Je   | enguart W                              | 5036 SAyful  | De Ellhor   | 7,09     |
| Deboah (hockerlett   | W5038 Bay Fo                           | ent Dr. Elkhon L<br>POINT DO ENKHOI  | DI 53121 au   | 47,09    |
| Town Ros   | 5090 B                                 | ry Point Dr  | B-9-6   | )<br>J   |
| Robin Hanson   | W5041                                  | Baylout DR   | 8-9-0   | 9        |
| Maril Han  | son WSC                                | 41 Bay Kin   | fQs 8"  | -7-07    |
|  |  | ***************************************  |   |          |
| и македонной македонное перепорационного остана  | 9840#60#60#60#60#60#0                  |  | POR APPERATE AND ARE COUNTY STOCKED AND ARE CONTROLLED AS AREA. |          |
| ORBITO COCIO SO DECO BROMERIA DE EN TRACETO BERNO P.   |  | 90 mai, crimba d mis 118 a the 11 lan crisose (  |   |          |
|  | ## ## ## ## ## ## ## ## ## ## ## ## ## |  | ***************   |          |
| 00000000000000000000000000000000000000   |  | THE CT BOTH THE REAL BANKS AND AN ADVANCE AND ADMAND REQUIRED AND ADMAND AND ADMAND AND ADMAND AS ADMAND A |   |          |
| end communications of the communication special contracts condition to also as discharged and of the | 1                                      |  |   |          |
|  |  |  |   |          |

# **PETITION**

The undersigned residents and/or land owners of Walworth County hereby petition Walworth County and the Wisconsin Department of Transportation to not expand plans to make US Highway 12 between Elkhorn and Whitewater, Wisconsin into a 4 lane highway on the existing route in the Walworth Jurisdictional Highway plan or Smart Growth Plans or SEWRPC plans.

| Name                                    |                    | ddress                                  |           | Date                                    |      |
|---|--------------------|---|-----------|---|------|
| MADIASSO                                | x.UC Ne            | 5860 Huy 12,                            | ELLHERN & | 3/7/09                                  |      |
| By. LARRY                               | - OTTO, MEA        | BER                                     |           |   |      |
|   | 3                  | _                                       |           |   | 1    |
| Dout n                                  | ATSON W            | 4865 PUT                                | 政机        | EARN S                                  | 1/19 |
| Mike Krebs                              | 1500 N F           | amy Lone El                             | khon      | 8-7-69                                  | . 7/ |
|   |                    |   |           |   |      |
| *************************************** |                    |   |           | *************************************** |      |
|   | ****************** |   |           |   |      |
|   |                    |   |           |   |      |
|   |                    |   |           |   |      |
| **************                          | ****************   | ****************                        |           |   |      |
| ***                                     | ~~~~~~~~~          |   |           |   |      |
|   |                    |   |           |   |      |
| ***********                             |                    | *************************************** |           |   |      |
|   |                    |   |           |   |      |
|   |                    |   |           |   |      |
| ***************                         |                    |   |           |   |      |
| ************                            |                    |   | ~~~~~~~~~ | *******                                 |      |
|   |                    |   |           |   |      |
| *************************************** |                    |   |           | *************************************** |      |
|   |                    |   |           |   |      |
|   |                    |   |           |   |      |
|   |                    |   |           |   |      |

### PETITION

The undersigned residents and/or land owners of Walworth County hereby petition Walworth County and the Wisconsin Department of Transportation planning committees to not expand US Highway 12 between Elikhorn and Whitewater, Wisconsin into a four lane highway on the existing route in the Walworth Jurisdictional Highway plan or Smart Growth Plans or SEWRPC plans.

| 14chile Produi 635   | Date.   |
|--|---|
| Rubard Mester N8180 High Ridge Dr Elkhorn  | 8/8/2009  |
| The LO AMA N8140 Vich Ringe Do Million   | 8/8/2009  |
| Paihand & Letter N8125 High Ridge As Elkhorn   | 8/4/09  |
| Dm. Hillo TN8194 Help Dr. EIKLOR   | 8-8-8   |
| Lide Kate No210 High Ridge Dr Eikhain  | 8/8/09  |
| awn Thuts WS227 Ida Hall Line ELKHORY  | 8/8/2009  |
| Marian & Tempor 823 We digited an Bothon   | h. U. 61107813  |
| Ole I when 05/69 Ida toll line GKWin   | 8/8/09  |
| Lyan Mets N8176 Highridge Drive Elkforn  | 8/8/09  |
| Rehard Shinis Mertes W5187 Ida Hall Lam E, Khom  | 818109  |
| EDMAN Sons N8206 HUHLIOGEDR ELKHOLD  | 8 9/09  |
| COMBENO N8198 HIGHRINGEM EUXHONN   | 8/7/08  |
| Lawy D. Sem NOT14 High RIAGE LN RUKH   |   |
| LOGH LINTH NSIBS than frage Dr. Sichorn 8  | 39.09   |
| Linda Katz N8145 Shop Lidge Dr ElChorn 9   | 9.09  |
|  |   |
| THE OWN WAS A STORMAN SECTION AND AND ADMINISTRATION OF THE OWN ADMINISTRATION OF TH |   |
| COCOMO LIBERTO DE LA MARCA DEL MARCA DE LA MARCA DEL MARCA DE LA MARCA DEL MARCA DE LA MARCA DE LA MARCA DE LA MARCA DE LA MARCA DEL MARCA DE LA MARCA DEL MARCA DE LA MARCA DEL MARCA DEL MARCA DE LA MARCA DE LA MARCA DEL MARCA |   |
| THE PROPERTY OF A BENEVAL AND  | phonomena ya dhiga ilia firiya marinaga sa marinda di di difinifiran (Clarifor) |
|  |   |
|  | **************************************  |

#### PETITION

The undersigned residents and/or land owners of Walworth County hereby petition Walworth County and the Wisconsin Department of Transportation to not expand plans to make US Highway 12 between Elkhorn and Whitewater, Wisconsin into a 4 lane highway on the existing route in the Walworth Jurisdictional Highway plan or Smart Growth Plans or SEWRPC plans.

| Name                                    | pher     | Le Glu<br>Kille | hard                              | ddress                                  | 601 Rec                                 | k Sta                                    | Date       | 2/2                                     | M 8/ | 9/0  |
|---|----------|-----------------|-----------------------------------|---|---|--|------------|---|------|------|
| Mu                                      | dreg     | Kille           | W53                               | 52 La                                   | uk e wood                               | Cirde                                    | Élki       | horn                                    | 6/1  | 2/09 |
|   |          |                 |                                   |   |   |  |            |   |      | -    |
| **********                              | ******** |                 |                                   |   | Wigarner attack constants               | nodelative Produce Annal device in south |            |   |      | -    |
| ************                            |          |                 |                                   |   |   |  |            |   |      | -    |
|   |          |                 |                                   |   | ···                                     |  |            |   |      | -    |
|   |          |                 |                                   |   |   |  |            |   |      |      |
|   |          |                 | tisseenska skele still strange st |   | *************************************** |  |            |   | **** |      |
| *************************************** |          |                 |                                   | *************************************** |   |  |            | *************************************** |      |      |
|   |          |                 |                                   |   |   | MARKET WITH THE RESIDENCE TO             | ********** | **************                          |      | ,    |

# Businesses, Churches, Living Facilities

on or just off Highway 12 from Hwy H to Elkhorn 7-29-09

Н LaGrange Fire House LaGrange General Store United Methodist Church LaGrange Town garage Wood Works -Furniture, cabinets, etc LaGrange Mike Kominski-contractor Guitar Gallery

> Boxer Dog Farm Town park and launch Cedarbend Produce and farm Lutherdale Baker farm Group home in Farm Village Ye Olde Manor House

Lauderdale Marina Schultz Electric

Tamarak Round Prairie Cementary

Lauderdale Lakes Country Golf Course Sugar Creek Inn

Bubbling Springs Restaurant Lake Effects Gift Shop Mid Lakes Plumbing

Lefty's Hot Dogs Sugar Creek Organic Foods Bethel Church

People's Bank North Branch

Mobil Mart

Just Like Home Assisted Living

Southern Lakes Evangelical Church

Our Gang Construction Crossroads Motel

C&J Crossroads Restaurant and Bar

Abells Restaurant and Bar Kountry Inn Restaurant Lockharts Garage

Booze & Go D&E Auto Parts

Prairie Tree Landscaping

Abells Woods Office Park Thrivent Financial Chamberlain Henningfield Accounting

Evergreen Golf Course

Evergreen Business Park- Charlie O's Restaurant Snap's Fitness

Animal Clinic Premier Insurance

Red Rooster Home Furnishings

Budget Blinds

Business, etc on Hwy 12 from H to Elkhorn(continued)

Pure Hair and Body Fiddle Sticks Restauran Ridge Stone Assisted Living Mann Brothers Yoder's Furniture Home town motorcycle service Stone Specialty, Inc. Mulligan's Drywall G&S Builders Accurate Auto Nice Chiropractic & Nutrition Center Brimar Computers

Potter Thelen Construction

Wild West Museum Balestrieri Group TFW Surveying

Pete's Tires Craig Thomas-Family Dentistry

Lakeland Builders Association JR Mini Warehouse BWO Insurance Group

Farmer's Insurance Southern Lakes Plumbing and Heating MAO & Associates Accounting Designer's Edge – Hair Styling Mobil Gas Station

There are 692 homes from Whitewater to Elkhorn with Hwy 12 as their only outlet. 1583 homes would be greatly affected by a major increase in the size and volume of traffic on US Highway 12. The drives to these homes are directly off the highway or are located a short distance to Highway 12.

- LaGrange township July 29, 2009

\*homes with just Hyw 12 as an outlet

and Lutherdale Camp

and the Lauderdale LaGrange Fire Dept.

and township park

Plantation Road 15 Bay Point Pleasant Lake Rd 37 \*Sterlingworth Drive \*Country Club

and the Golf Course \*Sterlingworth Court 29 and the Marina \*Bay Shore \*Walnut Hills (Hawk) 93 and a Bed and Breakfast 20

\*Lauderdale

& Asta
\*Lutherdale Drive 53 18 \*Robinson Drive

\*Surfwood \*LaGrange & High Ridge \*Gladhurst

\*Ida Hall Territorial East Hwy 20 to Pleasant Lake Rd Territorial to Tamarack

Tamarack to Greening (N of 12) \*Hwy 12 to McCabe

(Individual drives thru township)

Sweno to 12 Duffin Hwy O-Kettle Moraine Kettle Moraine O to H Greening (H to 67)

17

\*534 homes have Hwy 12 as their only outlet (LaGrange township)

## Troy township has an additional 54 homes on Pleasant Lake Rd

Sugar Creek township homes starting with Plantation and Hwy 12

139 \*Paddock (Char Mar) 31 50 56 Lauderdale Lakes subdiv \*Wisconsin Rd \*Wandawega Rd 37 34 \*Memorial Gilbert 14

Oak Ct 9 Schmidt Rd ES West Willow Run

### \*158 homes with Hwy 12 as their only outlet (Sugar Creek township)

Town of LaFayette Evergeen Estates Evergreen condos 32 Potter Road

#### **PETITION**

The undersigned residents and/or land owners of Walworth County hereby petition. Walworth County and the Wisconsin Department of Transportation planning committees to not expand. US Highway 12 between Elkhorn and Whitewater, Wisconsin into a four lane highway on the existing route in the Walworth Jurisdictional Highway plan or Smart Growth Plans or SEWRPC plans.

| Name               | Address                      | Date                                  |
|--------------------|------------------------------|---------------------------------------|
| Peter Timblys      | W9375 GAIT Share EN          | t Tray 8-19-09                        |
| Brilee Debram      | SI Antique lana, Egg         |                                       |
| annie Friedland er | Nov44 HWY89 Delava           | WW 8-20-09                            |
| Lynn Shoemake      | Novyy Hwy 89 Delava          | tewaterWI<br>Ave, 8/20/09             |
| Gotto (1/2/NSTEIN) | N3042 Huy 67 John            | GENSVALUT, S3147                      |
| Gorad Palm         |                              | en, m 53,84 8/20/09                   |
| Fail Goot          | WISSB South Shore Dr Par     | mups/ 8/21/02                         |
| 312                | 880 TARRAIT, FO.             |                                       |
| ala Im             | 7317 Found Ridg              |                                       |
| Sue Coppon         | 5850 Marines Hel             | ls Circle Frange 8-2209               |
| Janice Shaw        | N546 Hwy A Pala              | ma W/ \$ 8/22/09                      |
| ·                  | 21330 Willow Co LAK Zin      |                                       |
| Steven Cervantes   | 134 Brook Love Dela          | um Wi 8-23-09                         |
| P. KOLKER          | N7259 BEASAN LAKE,           | G ENKHOW, N/8-23-09                   |
| Robert Monada      | W6111 Hwy 1                  |                                       |
| Megantack          | 375 W3971 Hwy ZZ             |                                       |
| Gandaritha Haunes  | 2140 Belvider line Dr. Elgin |                                       |
| James My Dormon    | 413 South State Street       | TLC023 8-24-09                        |
| Amy Dillan         | N16238 E. Lakesho            | re Dr. 53105 8/24/09                  |
|                    | 139 Flakeshor                | e Dr. 5305 2/24/00,<br>etable 8/25/09 |
| Steve John         | 1226 Wyodu Wh                | elevil 8/25/69                        |
|                    | 7                            |                                       |

# PETITION

The undersigned residents and/or land owners of Walworth County hereby petition. Walworth County and the Wisconsin Department of Transportation planning committees to not expand. US Highway 12 between Elkhorn and Whitewater, Wisconsin into a four lane highway on the existing route in the Walworth Jurisdictional Highway plan or Smart Growth Plans or SEWRPC plans.

|   | Jurisdictional Highway plan of Sin      | art Growth Flans of SEWRFC plans. |  |
|---|---|-----------------------------------|--|
|   | Name Thomas & SANTI                     | Address<br>W5198 BIMF RJ          | Date 8/09                                  |
|   | Trevor Harenza                          | MG12 E Lakeshore Dr               | 8/28/09                                    |
|   | DAUID SWANSIN                           | W5162 Lauderdale DK               | 2. 8/29/09                                 |
|   | LIZ Suansaw                             | WSIUZLANDURALE Dr                 |  |
|   | Von Friedberg                           | N7751 Pleasant LK                 | 6 EKhon 8/28/2009                          |
|   | Clot Warness                            | WT75 Spruy pourse Pus             | bypur 6/29/209                             |
|   | CHERS has                               | WTZY BPPLING PRHIRIE              | BURL . 8/2/09                              |
|   | Ros Zimanacle                           | W5579 ONLE                        | Exkan 8/28/09                              |
|   | M. Kay Zmmanck                          |                                   | Elkhorn 8/29/09                            |
| _ | the GRAN                                | AGS W. PINECKEEK                  | ELEHONN 8/29/09                            |
|   | Ingan Handele                           |                                   | WW 8/29/09                                 |
|   | <u>vsmus</u>                            | 1468 Highland                     | L 8/29/109                                 |
|   | Dave BOTTUM                             | N8640 Stringers Bridge E          | ESTTON 8/30/09                             |
|   | *************************************** |                                   |  |
|   | *************************************** |                                   |  |
|   |   |                                   | 97.4 4 5 4 5 4 5 4 5 5 5 5 5 5 5 5 5 5 5 5 |
|   |   |                                   |  |
|   | *************************************** |                                   |  |
|   |   |                                   |  |
|   |   |                                   |  |

### **PETITION**

The undersigned residents and/or land owners of Walworth County hereby petition: Walworth County and the Wisconsin Department of Transportation to not expand plans to make US Highway 12 between Elkhorn and Whitewater, Wisconsin into a 4 lane highway on the existing route in the Walworth Jurisdictional Highway plan or Smart Growth Plans or SEWRPC plans.

| Name Bult Rhonda Hochlife W5146 Plantation Rd. Elkhon DI 9                                     |
|--|
| Diane Berg 630 S. Broad St. Elkhonn WI 53121 8-11-09   |
| Mudith Univins 315 W. Holden Tril Elekhoun W 53121 8-11-59                                     |
| John Bettern N9034 Teashlin Rd East Tray WI 53KD 8/4-05  |
| Sara Maccioperto W5580 Blackfort in Elkhon 5312) 8-14-09                                       |
| King That W5425B Histories Pd. Calebons 53121 8-5-09   |
| N5425B Halver Rt. Coleman 53121 8-15-09 Rbord Watz W5765 B Hillim Rt Elthon W1 8/15,           |
| Darbara Hilman 27331 mainer Hills Cr. Olphorn, WI 8/15/09                                      |
| Ko.Th Wit Margar US445 U.S. Mighay BTKhmut 9/15/9  |
| DOWN COMPLECTORY MILL N. OSTORY AUG. WATERDARK CITE SINFOR                                     |
| CAFE TALLE ZIS S. WOODWAND DR, WALTENAFFIR WIT 8/5/05  |
| RICHARD KOLY N7344 CHAPER DR WHITOVATOR WI 8/15/09   |
| SANDRA HAMILTON N7511 COUNTRY CLUB Dr. Elkhorn W/ 8/15/6                                       |
| Winds Alexander 98077 N 7424 ELSD WW 8/15/09   |
| Time A P. Caroles W 7857 w Blehoo. Or www 8/15/09  |
| Gretchen Bothingen 407 Negley Ave Delavan WI 531/501   |
| MASSINO (EROFOLINI VIA MACROSIO 33 - ROME 174CY  |
| MACHA DE NEDICI  |
| ANDIZON SMITH WITH NORTH BAKE STORE DR. ELKHORN BIISLD9  |
| Temphelor N496 CT/H Palmyra, MD 81,5105  |
| Control W6232 Hyll Whitewater ni 8-16-09<br>Can Hack W3569 Scotch Boush Rd Elkhon 53121 8-17-1 |
| THE STATE OF THE SECTION OF THE STREET CHRISTIS STEEL STREET                                   |

# PETITION

The undersigned residents and/or land owners of Walworth County hereby petition Walworth County and the Wisconsin Department of Transportation to not expand plans to make US Highway 12 between Elkhorn and Whitewater, Wisconsin into a 4 lane highway on the existing route in the Walworth Jurisdictional Highway plan or Smart Growth Plans or SEWRPC plans.

| Name Address              | Date   |
|---------------------------|--|
| AmitA Dethinger weep      | Greenigg Aug 00 -09  |
| ramantha King 6454490     | bate Aug De -09.   |
| Dan Belkrap & warzs Le    | kgrin to lake 6 never 53/47 / 1/09                             |
| Libith Johnson GRO Wash   | ington Phry (Mas Bay 5319 8-11-09                              |
| This Cook 29700 Closer    | D. Valetard 53/85 / 4-11-09                                    |
| Jung Paylether 33261 NI   | 2 11 ft 33185 2-11-09 ake Short 8/11/09 S47 361 6238           |
|                           | land Dr. 8/11/09   |
|                           | 1. Endly nied 53/2 8/11/9                                      |
|                           | an) ST. EAST TROY IN 53120 8/11 /2009                          |
| Jun Short W33/1 Cresla    | road by. Whitewater wit 53190 8/11/09                          |
|                           | Village, ElKhore, AT 53121 8/11/1                              |
|                           | Are Elkhorn LI 53121 8/11/09                                   |
|                           | wy (2 Whitewater Wi. 5290<br>1. H) whitewater Wi 57190 8/11/09 |
| By was N9043 Ca.R         | d. H whitewater wy 53190 8/11/09                               |
|                           | steply Whiteenter, DI 53190 8/11/0.                            |
| Tom Parleitner 33241 N.L  | THE SHORE DR. CARAYSLAKE, IL books &                           |
| Jerry Krowla W5767 &      | Subding Strage Ellow WI SIN 8/1/4                              |
| Scott PhyAN WSylo Plan    | Horam Re EAThone WE S314 8-114                                 |
|                           | LIKE SHORE DR WHITEHUTER WI 53/908/1                           |
| . 5/                      | Jorth Prairie WI 53153 8/11/9                                  |
| Art Coleman 403 S. Whiten | 51. Whitewater WI 53170 8-11-09                                |

| mi | BC 7         | m | 177 | וייו | [ | m. |
|----|--------------|---|-----|------|---|----|
| P  | <b>P</b> , 1 | н | 9 1 | н    | Ю | P  |

The undersigned residents and/or land owners of Walworth County hereby petition Walworth County and the Wisconsin Department of Transportation to vot expand plans to make US Highway 12 between Elkhorn and Whitewater, Wisconsin into a 4 lane highway on the existing route in the Walworth Jurisdictional Highway plan or Smart Growth Plans or SEWRPC plans.

| Name   | Address                               | Date  |                  |
|--|---------------------------------------|---|------------------|
| Bettinger  | 46017 Greening                        | Rou E   | 8-11-09          |
| Bettinger<br>Bryn MacGillivrau<br>Joseph Dohenty | 1 N8223 pleas                         | ant hill hope                                 | A Hang 8/11/09   |
| Toseph Doherty                                   | N8223 Reaso                           | aut hill Don                                  | e de far 8/11/09 |
| Constance Foote                                  |                                       |   |                  |
| Paul GRZESINSZE                                  | W5451 (Gray                           | Ad Ellawn                                     | 871-09           |
| Ben Lache  | 118 Lucille It                        |   | 8-11-09          |
| 1-200  | WS1622 VICEIT                         | Ellhoin Stel                                  | 8-11-09          |
| and S  | 2605 N Jackson                        | st Elkhorn W                                  | 153218/11/69     |
| HEARY MUNDT                                      | 3233 S. Shure                         | Delaugn S.                                    | 3115 8/11/09     |
| Christen Griego                                  | W5460 HyA E                           | -1Khorn 531                                   | 21 8/11/69       |
| Bokbi Fairchild                                  | W5123 Ws lowin                        | DR. Elkhorn 53                                | 3121 8-12-09     |
| Patricia Nielsen 100 s                           | 5th St Fort Att                       | nson 53538                                    | 8.12.09          |
|  |                                       |   | d 8-12-09        |
| Jim Seegers                                      | 5 W5494 Los                           | + Nation Rd                                   | (Elk) 8/12/09    |
| Noreen Siegers                                   | 3 (                                   | 0.44 b 10.0 0.0 0 0.0 0.0 0.0 0.0 0.0 0.0 0.0 | 8/12/09          |
| Linder Parpart                                   | W7354 US                              | Hwy D Wu                                      | slialog          |
| Ken Sadler                                       | 371 Hartridg                          | le Dr. Hartland                               | 8-13-09          |
| Ashley Shepad                                    | We232 thuy 12                         | whitewater                                    | NI 8/13/09       |
| Denice Lovenz V                                  | Ne232 Huy. 12                         | Whitemake                                     | r WI 8/13/09     |
|  | a a a a a a a a a a a a a a a a a a a |   | A - a.           |
| SARA ADSTT WE                                    | HI NORTH LAKE SHORED                  | r. FLKHORN, N                                 | 1 53121 8/15/69  |

PETITION

The undersigned residents and/or land owners of Walworth County hereby petition Walworth County and the Wisconsin Department of Transportation planning committees to <u>not</u> expand US Highway 12 between Elkhorn and Whitewater, Wisconsin into a four lane highway on the existing route in the Walworth Jurisdictional Highway plan or Smart Growth Plans or SEWRPC plans.

10

| Name                                    | Address   | Date                                    |
|---|---|---|
| Elizabeth Moyer                         | W7456 Pleasant St. Delavan                              | Aug 26.200                              |
| Lynn W.B. Smith Junson                  | N9043 Co.Rd.H whitewater                                | 8/27/09                                 |
| LAURIE LAWLOR                           | N9043 Co.Rd.H Whitewater<br>N8174 Pikullah Rd. East The | 9 8-28-09                               |
|   |   |   |
|   |   |   |
| *************************************** |   |   |
| *************************************** |   |   |
| ######################################  |   |   |
|   |   |   |
|   |   |   |
|   |   | /                                       |
|   | •   |   |
|   |   |   |
|   |   |   |
|   |   | ,3                                      |
|   |   |   |
|   | ***************************************                 |   |
|   |   |   |
|   |   |   |
|   |   |   |
|   |   | *************************************** |
|   |   |   |
|   |   |   |

PETITION

The undersigned residents and/or land owners of Walworth County hereby petition Walworth County and the Wisconsin Department of Transportation to not expand plans to make US Highway 12 between Elkhorn and Whitewater, Wisconsin into a 4 lane highway on the existing route in the Walworth Jurisdictional Highway plan or Smart Growth Plans or SEWRPC plans.

|   | Name  | Address      |                | Date         | . ,   |
|---|---|--------------|----------------|--------------|---|
|   | - Will Down                                     | N 7481 COUN  | Tralibor &     | khom W.      | 8/22/09   |
|   | Dancy Clarkaur                                  | N8072 Sprag  | wedn Elk       | horn Wisc    | 8-22-09   |
|   | B. n. Ciarla                                    | -2 N 8072 St |                | KHORN WI     | 8/22/09   |
|   | L. P. Quely                                     | N 5004 K     | Tobrasia Dr. 1 | ElKhum, Wi.  | 8/22/09   |
|   | Milolitte Lade                                  | W 57004 D    | Robinson 1     | V SCHRoen    | W. 8/22/  |
| 2 | Lymond & Hushun                                 | W 4996 Foi3  |                | ,            | 8/23/09   |
| U | Munita Lude                                     | - W4996 F.   | 7              | 16 hun Wi    | 8/23/09   |
|   | Dogar Gilmen                                    | 11 Kal-8 6   | 20 P 10 COLI N | ME ELKHOW,   | 8/24/69   |
|   | Frank Walker 2                                  | luier W5068  | Robinson       | Dr. Elphorn, | 8/24/09   |
|   | Petra Stouch                                    | N 8064 SPR   | AGUE CN. L     | A GRANGE W   | 8/30/09   |
|   |   |              |                |              |   |
|   | ar entre en |              |                |              |   |
|   |   |              | 444444         |              |   |
|   |   |              | Baghanavv.     |              |   |
|   |   |              |                |              |   |
|   |   |              |                |              |   |
|   |   |              |                |              |   |
|   |   |              |                |              |   |
|   |   |              |                |              |   |
|   |   |              |                |              |   |
|   |   |              |                |              | non-management de place ou of a place houseast day. |
|   |   |              |                |              |   |
|   |   |              |                |              |   |
|   |   |              |                |              |   |

# **PETITION**

The undersigned residents and/or land owners of Walworth County hereby petition. Walworth County and the Wisconsin Department of Transportation planning committees to not expand. US Highway 12 between Elkhorn and Whitewater, Wisconsin into a four lane highway on the existing route in the Walworth Lurisdiction of the County of the Plan Resident of the Walworth County of the Plan Resident of the Plan Reside Jurisdictional Highway plan or Smart Growth Plans or SEWRPC plans.

| Name            | Address                             | Date              |   |
|-----------------|-------------------------------------|-------------------|---|
| James Parahem   | N7029 POPLAR LN.                    | ELKHORN 8-4-09    | (A.A.) in the description of the second |
| Andrew Date     | N7043 SYCAMOREL                     | N FIKHEROUS-4-09  | }                                       |
| Janny a relien  | N8050 CtyRd.PI                      | Whitevater 8-4-00 | 1                                       |
| Kan Olnen       | NEODOCHAPAP Whole                   |                   |   |
| K.B. 100        | Evergreen La                        | 8-4-09            | 1                                       |
| Skye Shaffer 1  | Evergreen La<br>N 7068 Evergreen Lr | EIKHORN 8-4-6     | 29                                      |
| Andrew Int      | - N8544 Hdams                       |                   |   |
| BOB SOMERS      | W5357 KANOSHA J                     | RELLIORN D-4-     | 20                                      |
| JIMROSLOF       | W5409 KENOSHADR.                    | 531Z1 4AUG        | 09                                      |
| LAURA ROSLOF    | W5409 Kenosh DR                     | 53121 8/4/        | 109                                     |
| You M Lucaman   | · W5412 Karosha Dr. ve. )           | ElANORA 53101 8-4 | 09                                      |
| Rise G. Freemen | W5412 Kenosha Dv                    | Elkhom 53121      | 8-4-0                                   |
| be bleck        | N7043 SYCAMOREL                     | N. Elkhorn 53121  | 8.40                                    |
| BODA            | Wat N70a4 Pop                       | lar la Elyon      | W153121                                 |
| May sine Tary   | lem N7029Poplas J                   |                   |   |
| 6/1///          | 2060 Syermore                       |                   |   |
| 1 Ly own Cant 1 | V7660 SYCAMORE                      | La ELIKHORNU      | 153124                                  |
| Geter Popper    | W5198 Handawega                     | . Ekhun 5.        | 312/                                    |
|                 | 917 Lafatte Lane C                  |                   |   |
|                 | togy Cty. Rd. NN EARK               |                   |   |
| Will D Bastin u | 15315 WISCONSIN DR 1                | EIKHOON WI 53     | 121                                     |

PETITION

The undersigned residents and/or land owners of Walworth County hereby petition. Walworth County and the Wisconsin Department of Transportation planning committees to not expand. US Highway 12 between Elkhorn and Whitewater, Wisconsin into a four lane highway on the existing route in the Walworth Jurisdictional Highway plan or Smart Growth Plans or SEWRPC plans.

| Name           | Address               | Date                                   |
|----------------|-----------------------|--|
| John M. Gardy  | W5428 LAKENEW         | 8-8-09                                 |
| Mary ame Stody | W5442 LAKENJEN        | 8-8-19                                 |
| Jan FERM       | WS158 Wandawiga       | SCHOOL 8-8-09                          |
| Brendalvilleam | W5377 Wisconsin & Elk | horn 8-8-09                            |
| Kara Brockmann | US230 Wandawega De E  | 1Kharn 8-9-09                          |
| Jin WhetLow    | W5730 wasda wego      |  |
| Jene 1 Pascial | \$ W5393 Wisc. Or. 6  | Ellohorn 8-9-09                        |
|                |                       | ************************************** |
|                |                       |  |
|                |                       |  |
|                |                       |  |
|                |                       |  |
|                |                       |  |
|                |                       |  |
|                |                       |  |
|                |                       |  |
|                |                       |  |
|                |                       |  |
|                |                       |  |
|                |                       |  |
|                |                       |  |