

### Hazard Mitigation Goals

- A spatial distribution of the various land uses that minimizes hazards and dangers to health, welfare, and safety as well as further enhancing the economic base of the County, and will result in a compatible arrangement of land uses properly related to the existing and proposed supporting transportation, utility, public safety, and public facility systems.
- 2. A spatial distribution of the various land uses that maintains biodiversity and will result in the protection and wise use of the natural resources of the County, including its soils, inland lakes and streams, groundwater, wetlands, woodlands, and natural areas and critical species habitats.

#### **Hazard Mitigation Goals**

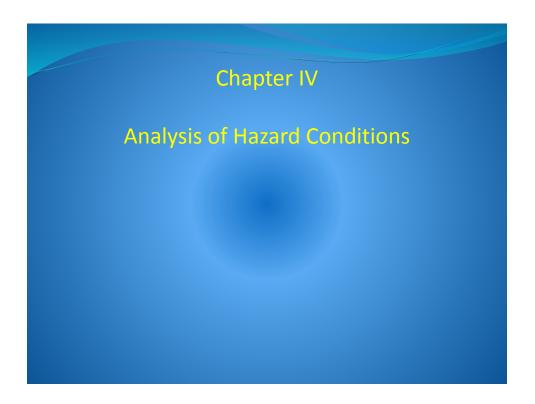
- 3. An integrated transportation system that, through its location, capacity, and design, will safely, economically, and effectively serve the existing and proposed land use pattern and promote the implantation of the land use plan, meeting the current and anticipated travel demand and minimizing the potential for accidents and the associated toll on life and property damage.
- The provision of facilities necessary to maintain a high quality of fire and police protection and emergency medical services throughout the County.

### Hazard Mitigation Goals

- 5. The development of a stormwater and floodplain management system that reduces the exposure of people to drainage- and flooding-related inconvenience and to health and safety hazards and that reduces the exposure of real and personal property to damage through inundation resulting from flooding and inadequate stormwater drainage.
- The identification of high erosion risk Lake Michigan shoreline areas and the development of a coastal erosion management program that reduces the exposure of people and real and personal property to shoreline erosion and bluff recession.

#### Hazard Mitigation Goals

7. The identification and development of programs that complement County and local emergency operations plans to mitigate the potential exposure to health and safety and the exposure of real and personal property resulting from a broad range of hazards that are unpredictable and not geographically specific in nature.

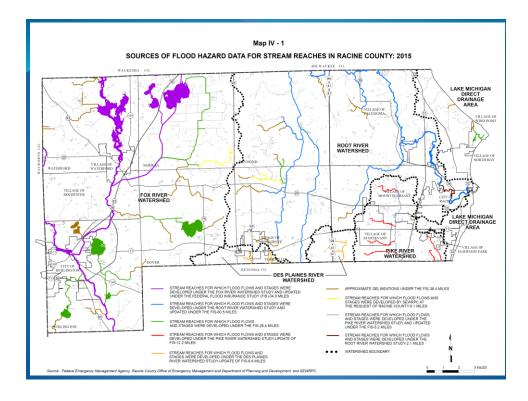


### **Chapter IV Overview**

- Documents the identification of the hazards that the plan addresses
  - This includes brief descriptions of hazards that are not addressed but were considered for inclusion during the initial plan or one of the updates
- Describes how risks and vulnerabilities were assessed
- Gives a profile of each hazard addressed by the plan

## **Hazard Profiles**

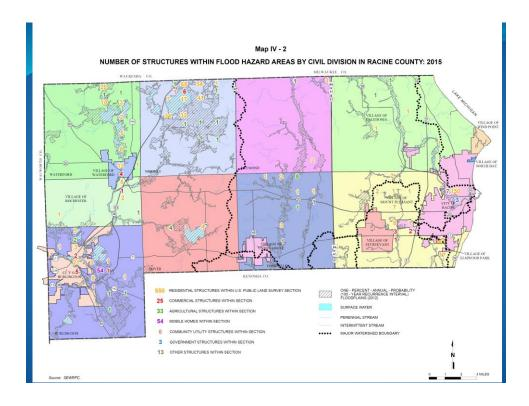
- Most profiles follow a similar format
  - Definition and description of the hazard
  - Description of notable historical events that affected the County
  - Description of some notable recent events that affected the County
  - Assessment of vulnerabilities to the hazard and community impacts from the hazard
  - Description of potential future changes in impacts
  - Discussion of any differences among communities in risks

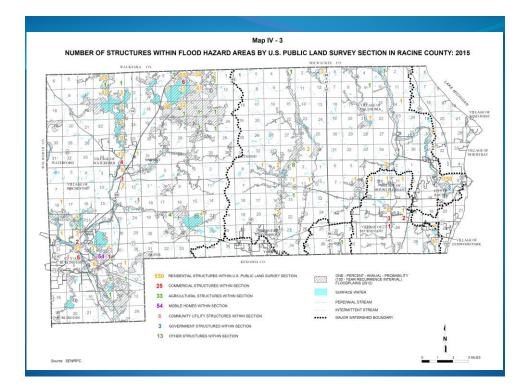


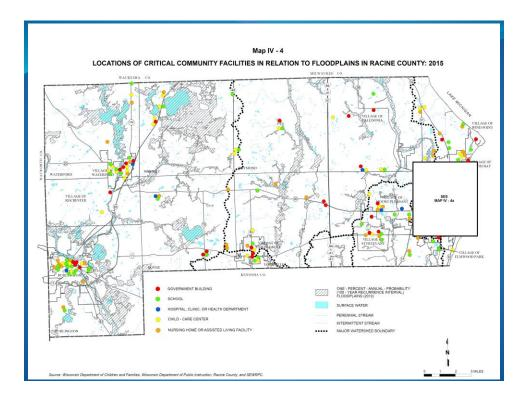


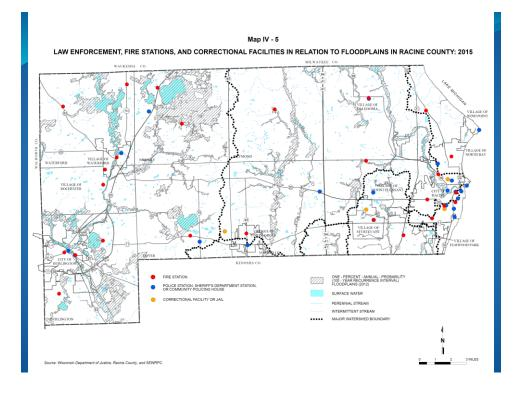





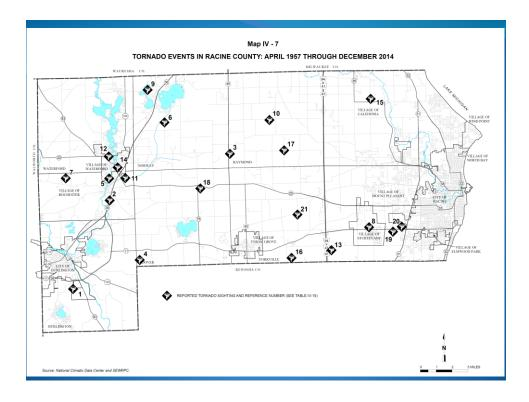


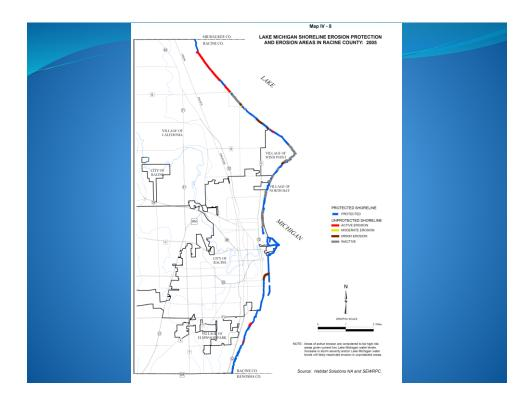


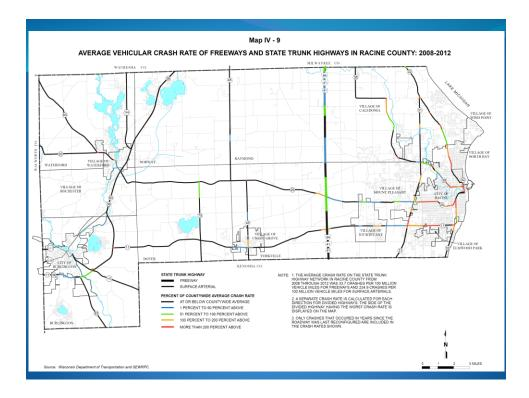


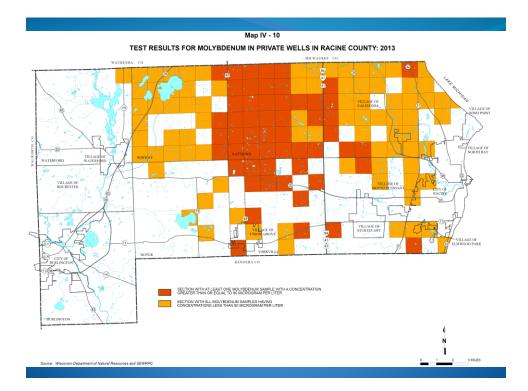












# Public Meeting on Hazard Mitigation Plan

- Date to be announced soon
- Review progress on the plan update to date
- Seek public input
  - Problem areas relative to hazards
  - Potential mitigation measures and projects
  - Comments on draft plan

## **Project Web Site**

 http://www.sewrpc.org/SEWRPC/communityassistance/Hazard-Mitigation-Planning.htm

- Agendas and other meeting materials
- Summary notes from meetings
- Presentations
- Draft chapters as they are completed
- Comment screen
- Other ways to send a comment
- Email to aowens@sewrpc.org